#### AGENDA

All items are for discussion and possible action.
Perquimans County Board of Commissioners
Commissioners' Room - Courthouse Annex Building
June 5, 2017
6:05 p.m.

# Board of Equalization & Review to meet in Commissioners' Room at 6:00 p.m.

" VAIL TO OFTIER	I.	Cali	to	Order
------------------	----	------	----	-------

#### II. Prayer & Pledge

# III. | Public Hearings

# 

To receive citizens' comments to consider Conditional Use Permit No. CUP-17-02 (Brown Family Sun Farm), requested by Heath McLaughlin on behalf of Blue Green Energy. LLC, for a 5 MW Large Scale, ground-mounted Solar Power Energy System Facility on the east side of Ocean Highway South (US Hwy, 17) approximately 3,000 feet south of Perry Long Road on property owned by Robert L. Brown, Tax Parcel No. 2-0069-0013.1.

# 

To receive citizens' comments to consider Conditional Use Permit No. CUP-17-03, requested by Ismael Melendez on behalf of Island Christian Fellowship, to construct a church on Tax Parcel Nos. 2-D082-0046-HI, 2-D082-0039-HI and 2-D082-J001-HI.

# IV. Approval of Agenda

#### Consent Agenda

(Consent items as follows will be adopted with a single motion, second and vote, unless a request for removal of an item or items is made from a Commissioner or Commissioners.)

- A. Approval of Minutes: May 1, 2017 Regular Meeting, May 15, 2017 Budget Presentations & Work Session, May 18, 2017 Budget Work Session, & May 24, 2017 Budget Work Session
- Tax Refund Approvals
- C. Personnel Matters
  - Tax Clerk Collections
  - 2. EMT-l Fill-In
- D. Step & Merit Increases
  - 1. Social Services
  - 2. Sheriff
  - 3. Recreation
- E. Board Appointments/Resignations/Reappointments:
  - 1. Appointment: COA Board of Trustees
  - 2. Reappointment: Senior Tarheel Regional Advisory Board
  - 3. Reappointment: Social Services Board
  - Resignation/Reappointments/Appointments: Recreation Advisory Board (4)
- F. Budget Amendments Nos.19 20
- G. Resolutions/Letter of Support
  - Resolution: VAR Technology Finance Contract
  - 2. Resolution Opposing Mandatory Regionalization of Social Services Departments
- H. Juvenile Crime Prevention Documentation
  - Certification for FY 2017-18
  - 2. Inter-Agency Council Appointments for FY 2017-18
  - 3. Juvenile Crime Prevention Council County Plan for FY 2017-18

### VI. PRESENTATIONS

NO ACTION REQUIRED

ACTION

TAKEN

LATER

ACTION

REQUIRED

٧.

- Introduction of New Employees/Staff
  - Maintenance Supervisor
  - 2. Deputy Sheriff

	VII.	Scheduled Appointments					
		A Shalby White Shariff	.00				
		B Bill Jennings Tay Administrator	:00 p.m.				
		C. Susan Chaney Social Services	:05 p.m.				
	VIII.	Presentation of FY 2017-2018 Budget	:15 p.m.				
NO ACTION REQUIRED	IX. ∢	Commissioner's Concerns/Committee Reports					
ATT CHANGE	1	A. Commissioner Nelson: Mental Health Resolution					
		B.					
		c.					
	X.	Old Business					
		A. Updates from County Manager					
	,	1. Jack, the Dog					
	1	B. Nursing Home Advisory Committee Appointments (2)					
	XI.	New Business					
	į	A. Planning Items					
	Amenda	<ol> <li>Conditional Use Permit No. CUP-17-02 (Brown Family Sun Farm), requested by Heath McLaughlin on of Blue Green Energy, LLC</li> </ol>	behaif				
1 CTT ON	Medigupy) I medicul	2. Conditional Use Permit No. CUP-17-03, requested by Ismael Metendez on behalf of Island Christian Fellowship					
ACTION REQUIRED	)	B. Amendment to Personnel Policy: Retiree Insurance Benefit					
(3-11-11-1	<	C. Sale of Surplus Equipment					
	,	D. Single Family Rehab Grant Documentation					
		<ol> <li>Amendment No. 2 of Agreement for FY 14 NCHFA-SFRLP Agreement for Professional Services</li> <li>2017 Agreement for Professional Services between Perquimans County &amp; the Wooten Company</li> </ol>					
	PARSON NAMED	E. Emergency Management Items					
	770-24040	Debris Management Contract     Debris Monitoring Contract					
	900000	F. 2017 Memorandum of Participation for Separation Allowance Benefit					
	1	G. Coastal Resources Advisory Council Member Nominations & Wish List					
		H.					
		1.					
		<b>ાં</b>					
	XII.	Unscheduled Appointments/Public Comments (If you wish to address the Board, please state your name for the record prior to speaking)					
		A.					
		В.					
		C.					
	XII.	Closed Session: Legal Matter – Closed Session Minutes					
	E00.	INFORMATION ON W					
		INFORMATION ONLY: Prescription Card Program					
	-						

# **DEPARTMENT HEAD REPORT:**

- Plat Log
   Code Enforcement Report
   Sheriff's Department

# **COMMITTEE WRITTEN REPORTS:**

Perq 911 Board Meeting Minutes

#### NOTES FROM THE COUNTY MANAGER June 5, 2017 6:00 p.m.

- Enclosure: Public Hearings are being held regarding the following matters:
  - A. Conditional Use Permit No. CUP-17-02 (Brown Family Sun Farm), requested by Heath

- To receive citizens' comments to consider Conditional Use Permit No. CUP-17-02 (Brown Family Sun Farmj, requested by Heath McLaughlin on behalf of Blue Green Energy, LLC, for a 5 MW Large Scale, ground-mounted Solar Power Energy System Facility on the east side of Ocean Highway South (US Hwy. 17) approximately 3,000 feet south of Perry Long Road on properly owned by Robert L. Brown, Tax Parcel No. 2-0069-00131.
- B. Conditional Use Permit No. CUP-17-03, requested by Ismael Melendez on behalf of Island

- To receive citizens' comments to consider Conditional Use Permit No. CUP-17-03, requested by Ismael Melendez on behalf of Island Christian Fellowship, to construct a church on Tax Parcel Nos. 2-D082-0046-HL 2-D082-0059-HI and 2-D082-J001-HL
- Enclosures. Items included on the Consent Agenda are enclosed. If you wish to discuss any of these items, ٧. please make that request during the meeting.
- VI.A. The following introductions will be made:
  - County Manager Heath: County Manager Heath will introduce Robin Trueblood, Maintenance Supervisor, who was appointed on May 15, 2017.
  - Sheriff Shelby White: Sheriff White will introduce Johnathan Miller who was appointed as a Deputy effective April 1, 2017.
- Sheriff White will be presenting information on a couple of grants that he is applying for. VII.A.
- Enclosure. Bill Jennings, Tax Administrator, will present his Monthly update. VII.B.
- Susan Chaney, Social Services Director, will present her monthly report. VII.C.
- County Manager Heath will present the FY 2017-2018 Budget to the Board and request to set up a Public Hearing VIII. for Monday, June 19, 2017. (A copy of Budget Message will be provided to you on Monday.)
- Enclosure. Commissioner Nelson would like to discuss the enclosed Resolution supporting adequate funding to IX.A. meet the mental health needs which was adopted on April 3, 2017
- X.A. County Manager Heath will present several updates to the Board.
- Enclosure. We have not received any applications for the Nursing Home Advisory Committee vacancies. An e-X.B. mail from Brandi Jordan, Region & Long-Term Care Ombudsman, is enclosed for Board information and possible action. She states that the Board could consider combining the Adult Home Care and the Nursing Home Care Committees thus only needed a total of six members. The Board will need to direct Ms. Hunnicutt as to how they want her to proceed.
- Enclosure. Rhonda Money, County Planner, will present the following items for Board action: XI.A.
  - f. Conditional Use Permit No. CUP-17-02 (Brown Family Sun Farm), requested by Heath McLaughlin on behalf of Blue Green Energy, LLC): A Public Hearing was held earlier to receive citizens' comments to consider Conditional Use Permit No. CUP-17-02 (Brown Family Sun Farm), requested by Heath McLaughlin on behalf of Blue Green Energy, ELC, for a 5 MW Large Scale, groundmounted Solar Power Energy System Facility on the east side of Ocean Highway South (US Hwy. 17) approximately 3,000 feet south of Perry Long Road on property owned by Robert L. Brown, Tax Parcel No. 2-0069-00131. Board action is being requested.
  - 2. Conditional Use Permit No. CUP-17-03, requested by Ismael Melendez on behalf of Island Christian Fellowship: A Public Hearing was held earlier to receive citizens' comments to consider Conditional Use Permit No. CUP-17-03, requested by Ismael Melendez on behalf of Island Christian Fellowship, to construct a church on Fax Parcel Nos. 2-D082-O046-HI, 2-D082-O059-HI and 2-D082-J001-HI.
- Enclosure. After reviewing the costs for retiree insurance, County Manager Heath is recommending that the XI.B. Retiree Insurance Benefit be cancelled for employees hired from June 5, 2017 forward. See attached copy of proposed Amendment to Personnel Policy. Board action is being requested.
- XI.C. The County has finally received payment from GovDeals for the following surplus equipment:

BUYER	VEHICLE	DATE SURPLUSED	START BID	SOLD AMOUNT	GOVDEALS FEE	NET RESULTS
Bobby Askew	CISCO Unified Communications 500 Series Phone System	3/6/17	\$200	\$311.00	\$15.55	\$295.45
	14 CISCO IP Phones - Model PC-7942G	- Table				

Board action is being requested.

XI.D. Enclosure. The Board will need to consider and take action on the following enclosed documents for the Single-Family Rehab Program:

- Amendment No. 2 of Agreement for FY 14 NCHFA-SFRLP Agreement for Professional Services: This is Amendment No. 2 for the
  FY 14 Agreement with The Wonten Company to administer Single Family Rehab Grant Program. Board action is being requested.
- 2017 Agreement for Professional Services between Perquimans County & the Wooten Company: This is the 2017 Agreement for Professional Services with The Wooten Company to administer the 2017 Single Family Rehab Grant Program. Board action is being requested.
- XI.E. Jonathan Nixon, Emergency Services Director, will present the following contracts for Emergency Management Services for Board action:
  - <u>Debris Management Contract</u>: Mr. Nixon will recommend the approval of a contract to handle our Debris Management needs effective July 1, 2017. Board action is being requested.
  - Debris Monitoring Contract: Mr. Nixon recommends the approval of the attached contract with Landfall Strategies to handle our Debris Monitoring needs effective July 1, 2017. Board action is being requested.
- XI.F. Enclosure. The audit requires that the County contract with a company to prepare our disclosures required under GASB Statement No. 73 for the Special Separation Allowance for Law Enforcement Officers. Tracy Mathews, County Finance Officer, recommends the approval of the Memorandum of Participation for separation Allowance Benefit with Cavanaugh Macdonald Consulting, LLC located in Kennesaw, GA. The Board will need to review and take action on the enclosed Memorandum of Participation to determine if they wish to proceed with this contract. Board action is being requested.
- XI.G. Enclosure. The County has received the enclosed letter from Coastal Resources Advisory Council (CRAC) requesting the Board's input relating to two important matters: (a) wish list; and (b) CRAC member nominations. Board direction is being requested. Possible action may be requested.
- XII. Enclosure. Pursuant to NC General Statute 143-318.11(3), the Board will need to go into Closed Session to discuss an attorney-client matter and consider Closed Session Minutes for action.

#### **CONSENT AGENDA NOTES**

(Consent items as follows will be adopted with a single motion, second and vote, unless a request for removal from the Consent Agenda is heard from a Commissioner)

- A. Enclosures: Approval of Minutes: May 1, 2017 Regular Meeting, May 15, 2017 Budget Presentations & Regular Work Session; May 18, 2017 Budget Work Session, and May 24, 2017 Budget Work Session
- Enclosure: Tax Refunds see attached list
- C. Enclosures: Personnel Matters

Employee Name	Employee Job Title	Action Required	Grade/ Sten	New Salary	Effective Date
Tashara Gramby	Tax Clerk - Collections	Appointment	58/1	\$23,270	6/5/2017
Debbie Lyman	EMT-i -Fill-in (Rescue)	Appointment	66/4	\$17.12/hr.	9

D. Enclosures: During the Budget process, these merit increases were approved for the employees. The following individuals are being recommended by their supervisor for merit step increases:

Employee Name	Employee Job Title	Grade/ Sten	New Salary	Effective Date
Sherry Schrodt	SW III	69/2	38,708	6/1/17
Joe Aan White	Social Worker III	69/5	41,636	6/1/17
Christopher Murray	Deputy Sheriff	65/2	32,460	6/1/17
Amanda Layden	Administrative Ass'1 - Rec. Dept.	58/6	26,299	6/1/17

E. Enclosure: The following Board resignation/appointments/reappointments are being presented for Board action:

NAME	BOARD	ACTION	TERM	EFFECTIVE DATE
Wallace Neison	COA Board of Trustees	Appointment	4 vis.	7/1/2017
Holman, Liffian	Senior Tarheel Regional Advisory Board	Reappointment	l vr.	7/1/2017
Layden, Dianne	Social Services Board	Reappointment	3 vrs.	7/1/2017
Jones, Kyle	Recreation Advisory Committee - Commissioner	Resignation		7/1/2017
Leigh, Fondella	Recreation Advisory Committee - Commissioner	Appointment	3 vrs.	7/1/2017
Lassiter, Rodney	Recreation Advisory Committee - Belvidere	Reappointment	3 yrs.	7/1/2017
Smith, April	Recreation Advisory Committee - Parksville	Appointment	3 yrs.	7/1/2017
Proctor, Jeff	Recreation Advisory Committee - Bethel	Reappointment	3 yrs.	7/1/2017

- F. Enclosures: Budget Amendment Nos. 19 20 are presented for Board action.
- G. Enclosure: The following Resolutions are presented for Board review and action:
  - VAR Technology Finance: The Board of Education has requested that the Board adopt the enclosed Resolution continuing the contract with VAR Technology Finance for the school computers. Board action is being requested.

- Resolution Opposing Mandatory Regionalization of Social Services Departments: The Board will need to consider the enclosed Resolution opposing the mandatory regionalization of Social Services Department. Susan Chaney mentioned this during her report last month.
- H. Enclosures: The Board needs to take action on the following Juvenile Crime Prevention Council (JCPC) documents for FY 2017-18
  - 1. Certification for FY 2017-18: This is to certify the funding through JCPC for FY 2017-18.
  - 2. Inter-Agency Council Appointment for FY 2017-18: This is to certify the Inter-Agency Council Members for FY 2017-18.
  - 3. <u>Juvenile Crime Prevention Council County Plan for FY 2017-18</u>: This is for information only. No action required.

#### PUBLIC NOTICE

The Perquimans County Board of County Commissioners will hold a Quasi-Judicial Hearing on Monday, June 5, 2017 at 6:05 PM in the Commissioners' Meeting Room on the 1<sup>st</sup> floor of the Perquimans County Courthouse Annex Building located at 110 North Church Street, Hertford, NC, next door to the Historic County Courthouse, to consider: 1) Conditional Use Permit No. CUP-17-02 (Brown Family Sun Farm), requested by Heath McLaughlin on behalf of Blue Green Energy, LLC, for a 5 MW Large Scale, ground-mounted Solar Power Energy System Facility on the east side of Ocean Highway South (US Hwy. 17) approximately 3,000 feet south of Perry Long Road on property owned by Robert L. Brown, Tax Parcel No. 2-0069-0013J; then at 6:50 PM 2) Conditional Use Permit No. CUP-17-03, requested by Ismael Melendez on behalf of Island Christian Fellowship, to construct a church on Tax Parcel Nos. 2-D082-0046-HI, 2-D082-O059-HI and 2-D082-J001-HI.

Property owners, residents and other interested parties may review these items during normal business hours before the quasi-judicial Public Hearing at the Perquimans County Planning & Zoning Office, at 104 Dobbs Street, Hertford, NC, or call 252-426-2027 or email <a href="mailto:rhondamoney@perquimanscountync.gov">rhondamoney@perquimanscountync.gov</a> for more information.

Publish in Perquimans Weekly on May 24, 2017

# PERQUIMANS COUNTY BOARD OF COMMISSIONERS PLANNING & ZONING STAFF REPORT

Deadline for Submission - Tuesday 9 a.m. - Six Days Prior to BCC Meeting

June 5, 2017
BCC MEETING DATE

°O: F	Lauk U	eatn,	County Manager			DATE	: May	17, 201	7	
ROM:	Rhon	da M	oney, GIS/Planne	ır			PHONE:	426-20	27	f
UBJECT:	Consideration of Conditional Use Permit No. CUP-17 Heath McLaughlin on behalf of Blue Green Energy, L Solar Power Energy System Facility on the east s approximately 3,000 feet south of Perry Long Road Parcel No. 2-0069-00013J.				LC, for ide of	a 5 MW Lar; Ocean High	e Scale, ground-mo		nd-mounte	
								7	t	Danis
								L	egar	Review
ZONING AMEND		x	CONDITIONAL USE PERMIT		ORDINANCE OR RESOLUTION		LEGISLATI PUBLIC HE	VE	egar egar	)
	MENT TEXT	x		x		×		VE ARING IICIAL	( (	)

BACKGROUND INFORMATION: (Attach additional pages if necessary)

Introduction/Purpose: This report is being provided to the Board of County Commissioners (BCC) for the purpose of reviewing potential conditions as contained in the Draft Conditional Use Permit (CUP) document (see attached). Blue Green Energy's application package was received by Planning & Zoning Office staff March 1, 2017, with revisions received May 4th.

Potential Schedule for Public Hearing(s): Planning Board tabled the case on April 11th then at its meeting May 9th, the Board recommended approval of the proposed Conditional Use Permit No. CUP-17-02. In accordance with the County's Zoning Ordinance and State Law, Public Notices were sent to adjacent and nearby property owners, the site was posted and a newspaper notice was published.

Consideration of CUP Criteria and Proposed Conditions: The County's Zoning Ordinance provides for the BCC to consider the proposed Draft CUP at a Public Hearing and to use Sections 903(a) thru (d) as summarized in the Table as a guide (see below), and to look for concurrence with Section 907.28, Solar Power Energy System regulations. If approved, the CUP document will run with the land and shall be binding on the original applicants for the Conditional Use Permit, their heirs, successors, and assigns.

Quasi-Judicial Procedures for Conditional Use Permit: Quasi-Judicial procedures apply to the BCC's public hearing for the purpose of receiving information from the applicant and any other person of standing for the proposed Conditional Use Permit.

-Continued on next page-

SUGGESTED MOTIONS/RECOMMENDATIONS/ACTIONS: (See Table of Findings on next page)

Pursuant to Sections 903, 907 and 907.28 of the Zoning Ordinance: once the Board of County Commissioners has completed a separate review and action on each one of the four findings [Sections 903(a), (b), (c) and (d)] in consideration of this case, the following scripts may be used to form the desired motion for the fifth and final action, to either approve or deny the proposed solar energy system facility, as follows:

SUGGESTED ACTION TO APPROVE: Motion to Approve Conditional Use Permit No. CUP-17-02: to establish a 5 Megawatt Large Scale, ground-mounted Solar Energy System on a portion of Tax Parcel No. 2-0069-0013J, occupying approximately 45 acres within the +/-60-acre subject property proposed, located on the east side of Ocean Highway South (US Hwy. 17) approximately 3,000 ft south of Perry Long Road, conditioned upon (revise, add or delete from list of conditions contained in the DRAFT Conditional Use Permit), adopting Section 903 Findings to support the motion (see Table of Findings on next page).

SUGGESTED ACTION TO DENY: Motion to deny Case No CUP-17-02 would utilize the above-noted motion stated

FORM REVISED 12-01-09

When making a motion, BCC members are requested to reference the Draft CUP and the potential conditions proposed therein. As indicated in Section 903, the Draft CUP, if approved by the BCC, must contain conditions included by the BCC's motion, if so moved.

Section 903 Table of Findings for Case No. CUP-17-02: Proposed Brown Family Sun Farm on +/- 60 acres located on the east side of Ocean Hwy South approx. 3,000ft south of Perry Long Rd.					
Motion to approve finds:  Motion to deny finds:					
1) That the CUP will not materially endanger the public health or safety if located according to the plan submitted and approved.	That the CUP will materially endanger the public health or safety if located according to the plan submitted and approved.				
2) That the use meets the required conditions and specifications.	That the use does not meet the required conditions and specifications.				
3) That the use will not substantially injure the value of adjoining or abutting property, or that the use is a public necessity.	3) That the use will substantially injure the value of adjoining or abutting property, or that the use is not a public necessity.				
4) That the location and character of the use, if developed according to the plan as submitted and approved, will be in harmony with the area in which it is to be located and in general conformity with the Perquimans County Land Use Plan.	4) That the location and character of the use, if developed according to the plan as submitted and approved, will not be in harmony with the area in which it is to be located and not be in general conformity with the Perquimans County Land Use Plan.				

#### Attachments:

- 1) Application form and related materials received from applicant
- 2) Draft Conditional Use Permit No. CUP-17-02
- 3) Memorandum of Real Property Exchange Agreement



# Perquimans County, North Carolina APPLICATION FOR CONDITIONAL USE PERMIT REQUEST Case No. Cup - 17-02

This section to	be completed by County:
Date received: 3-1-17/5-4-17	Received by: R. Money
Subject Property Tax Map No(s).:	1-0069-00135
Subject Property Zoning District(s):	
Will proposed Conditional Use requ	ire sile improvements?
Will proposed Conditional Use requ	ite review by other agencies?

### Applicant's Information

Name(s) of Owner(s): Robert L. Brown
Street Address: 304 Meadow Creek Drive
City/State/Zip Code: Chesapeake, VA 23323
Phone Number(s): (757) 646-6611 Fax: E-mail Address:treadway23@aol.com
Applicant (if different from Owner): Blue Green Energy, LLC
Street Address: 176 Mine Lake Court, Suite #100
City/State/Zip Code: Raleigh, NC 27615
Phone Number(s): (321) 202-3600 Fax: (321) 226-7000 E-mail Address; Heath@Blue-GreenEnergy.com
Person to receive comments and correspondence: Heath McLaughlin
Description of Property
Address(es) of Subject Property: Ocean Hwy South Hertford, NC 27944 (911 Address TBD)
Property Appraiser's Parcel Nos.: 2-0069-0013J
Location: This property is located on the east side of + US Hwy 17 / Ocean Hwy S. Road,
approximately 3,000 feet southwest of Perry Long Road.
Township/Region: Bethel Subdivision: N/A Block - Lot Nos.:
Size of Property: 43.90 / or greater acres. Lot width: ~785 (TBD) feet. Lot depth: ~2,672 (TBD)
Flood Plain: No Community Panel No.: Subject Property is approximately 60 acres with land swap
I) I (We), the undersigned, do hereby respectfully make application and request the Planning Board and Board of Commissioners to consider a proposed Conditional Use Permit to make use of the
subject property as follows: Agriculture, Timber, and Solar Farm . The subject
property is zoned RA . The subject property is
as evidenced by deed recorded in Real Estate
Book 430 , Page 230 OR Will File Number in the Perquimans County Register of Deeds.



February 25, 2017

Board of Commissioners Perquimans County, NC P.O. Box 45 Hertford, NC 27944

Re: CUP Application - Brown Family Sun Farm

Dear Board of Commissioners:

On behalf of Mr. Robert L. Brown and approximately a forty-five acre portion of parcel number 2-0069-0013J, Blue Green Energy, LLC as the Applicant and Mr. Brown as the property owner would like to request thoughtful consideration for CUP approval to construct a 5 mega-watt solar farm on his property in Perquimans County. The subject property has been in Mr. Brown's family for more than 75 years and Mr. Brown would sincerely appreciate Board of Commissioner approval to lease his land for what Mr. Brown deems to be the best and highest use for the foreseeable future.

With time of the essence, Mr. Brown has urged the Applicant to submit this CUP application to secure Mr. Brown's interests to develop his property under the current land use and zoning ordinance. Mr. Brown believes this CUP application to be a suitable and irreplaceable opportunity that will benefit the Brown family as well as promote the public good and general welfare of Perquimans County.

Please note this CUP application has been in the works for close to a year and initial site plan(s) were completed in July of 2016. There have been a number of site plan iterations since then and Mr. Brown has spent considerable time discussing his plans and intentions with abutting land owners to ensure his best efforts were acceptable and compatible with minimal impact on prime farmland, public view, and good use of his property. In the spirit of cooperation, Mr. Brown has agreed to swap prime road front acreage for a certain portion of less desirable acreage to accommodate concerns raised by an adjacent property owner and to continue to improve the site plan in harmony with the area in which it is to be located.

The Applicant believes responsible solar farm development is a "net positive" for Perquimans County with its significant increase in tax revenue to support local government services with almost no services required in return. The Applicant and the property owner are fully committed to work closely with Perquimans County Planning & Zoning Staff, the County Manager, Technical Review Committee, Planning Board, and Board of Commissioners to ensure this CUP Application will meet all required conditions and specifications in accordance with the current zoning ordinance for Large Energy Solar Systems.



Mr. Brown's professional background is infrastructure construction and he has been involved in constructing many roads, highways, and bridges in Eastern North Carolina. Of course, the construction of a "clean energy" solar farm on his own property would be a crowning achievement and admirable culmination of a 40+ year career of professional services dedicated to rural communities like Hertford, Winfall, and Perquimans County.

Mark Finkelstein with Smith Moore Leatherwood LLP has been engaged and is committed to support this CUP application with competent evidence for the four findings found in Section 903 as required for Board of Commissioners CUP approval. Mark will also be available throughout the review process and arrange for expert testimony to address the evidentiary burden of proof necessary to affirm:

- 1. That the use will not materially endanger the public health or safety, if located according to the plan submitted and approved;
- 2. That the use meets all required conditions and specifications;
- 3. That the use will not substantially injure the value of adjoining or abutting property, and
- 4. That the location and character of the use, if developed according to the plan as submitted and approved, will be in harmony with the area in which it is to be located and in general conformity with the Perquimans County Land Use Plan.

The final site plan shall be in compliance with the Conditional Use Permit executed by the Applicant and filed with the Perquimans County Register of Deeds. All specific conditions shall run with the land and shall be binding on the Applicant for the Conditional Use Permit, its heirs, successors, and assigns.

Thank you kindly in advance to the Board of Commissioners for your time and consideration of this Conditional Use Permit Application.

With sincere regards,

Blue Green Energy, LLC

Heath McLaughth,

Authorized Representative

February 25, 2017

Board of Commissioners Perquimans County, NC P.O. Box 45 Hertford, NC 27944

Re: Conditional Use Permit Application - Robert L. Brown Property

Dear Board of Commissioners:

My name is Robert L. Brown and I am the Owner of a 43.90 acre farm parcel located in Perquimans County, better known as the Ainsley Farm. This property has been in our family for nearly 80 years, and passed down from generation to generation.

My nephew Franky Brown who operates Browns Construction Company in Perquimans County, has kept me informed of a number of solar projects he has worked on over the past few years and the many advantages property owners have with leasing a portion of their farm acreage for a certain number of years.

I have spent considerable time on my own researching the industry and speaking with solar farm owners and operators and have come to the conclusion that a Solar Farm will be the most productive use of my Property with the advantage of local investment into the community, increased tax revenue for Perquimans County, and much needed farm income for the benefit of the property owner. I have also studied my property and worked over the past year carefully preparing a 35 acre layout that will work well for a non-permanent solar farm and future land use. I have spoken with the adjacent property owners, and Heath McLaughlin concerning my property and feel like a solar farm is the best possible outcome with the layout proposed.

As a property owner with three parcels totaling 71.24 acres, I would greatly appreciate the Board of Commissioner's support and kind approval for a Conditional Use Permit to construct a 35 acre solar farm on my property.

Thank you for consideration of this Conditional Use Permit application.

Sincerely,

Robert L Brown, Sr.

Robert L. Brown Property Owner

# Application for Conditional Use Permit Request Case No. Euf -17- 02

2) The following is from the most recent County Tax Office listing and contains all of the individuals, firms, or corporations owning properties involved in the Conditional Use Permit request as well as the owners of all properties any portion of which is within one-hundred fifty (150) feet of the subject property. This includes any property owner who is adjacent to the subject property (to the side, rear or front) and across the street.

Nar	me	Address
a.	FIATP SSF TIMBER, LLC	15 Piedmont Ctr, Ste 1250
Ь.	Frank A. Brown	Atlanta, GA 30305 507 Edenton Road Street
c. ,	David Bryan Perry	Hertford, NC 27944
d.	Ambrose Willis Proctor	Hertford, NC 27944
	Pohort I Day	718 Davenport Lane Edenton, NC 27932
e.	Robert L. Brown	304 Meadow Creek Dr. Chesapeake, VA 23323
f.		0.1000pcome, VA 20020
g		
h.		
-		
i		
j		
k		
۰. ـ		

# Application for Conditional Use Permit Request Case No. Cup -17-02

Use an additional sheet of paper if necessary.

3)	Statement of the nature of the proposed use: The proposed nature of this Conditional Use Permit
	is to develop and construct a 5 mega-watt solar farm on approximately 45 acres owned by Robert L. Brown.
	The proposed solar farm will consist of low-profile ground-mount racking with pilings driven into the ground
	to an engineered depth well suited for coastal conditions. The racking technology will be a single-axis
	tracker ground-mount rack system oriented north/south for maximum clean energy power production
	during the daylight period. The solar power system will not exceed 15' in height with minimal to no
	security lighting required for near silent operation both day and night. Sight impact to public right-of-way
	on US Hwy 17 will be minimal as the system will be set back outside of 500' CH Highway Business Corridor
	with a 20' vegetative buffer and screening that will satisfy the required screening found in the Perquimans
	County Zoning Ordinance in Article XVIII, Sections 1802 and 1803. Solar farm operations and maintenance
	will also be minimal post construction with very little traffic, noise, or additional county services required
	All federal, state, and local building permits will be satisfied prior to start of construction and in compliance
	with NC state building codes and national electric codes with UL approved electrical system components.
	Please note the current total acreage for parcel number 2-0069-0013J is 43.90 +/- acres. The intent with
	with this CUP request is to complete an agreed upon land swap once the CUP has been approved and
	certain contingencies satisfied to permit Mr. Brown to construct a solar farm on his property. The primary
	purpose for the land swap is to increase the setback distance from US Hwy 17 and to reduce the impact
	on prime farmland available for row crop production and future CH Highway Commercial development.
	The new parcel size and dimensions will be identified and plat recorded with Perquimans County Register
	of Deeds with an approximate new total acreage 60 +/- acres. Gunther Law has been engaged to facilitate
	the land swap on behalf of Property Owner - Robert L. Brown, Sr.
	To address any concern with vegetative buffer screening, the Applicant is willing for this CUP application
	to be conditioned with a \$20,000 cash bond (or other security) to be held in escrow until such time as the
-	buffer screening requirements in the approved CUP are satisfied. Upon issuance of a Certificate of
	Zoning Compliance or other final inspection to confirm compliance with CUP requirements, such bond
-	or other security shall be released or cancelled within ten (10) days thereafter.
-	
3	See attached letter from Mr. Mark Finkelstein which is incorporated herein by reference as part of the Application

# Application for Conditional Use Permit Request Case No. <u>Cur-17-02</u>

Attac	th the following:
<u>χ</u> <sup>(*)</sup> <u>χ</u>	_ Completed Application.
₿# <u>X</u>	Letter addressed to the Perquimans County Board of Commissioners explaining your intentions in detail. The Applicant is advised to address any general and specific conditions and finding required by the Zoning Ordinance, Sections 903(a), (b), (c) and (d), 905, and 907A through X.
κ <sup>μ[</sup> X	_ Proof of Ownership.
೯ <u>, X</u>	_ Owner's Authorization for Agent, if applicable.
Ř^1 X	PC3, Stide (84) Legal Description(s) and/or boundary survey(s) to be used as an exhibit to the proposed Conditional Use Permit.
	Site plan prepared in accordance with Section 509 and Article IX of the Perquimans County Zoning Ordinance. Needs more defail and larger fort on dimension intespen
Ř <sup>™</sup> X	Two self-addressed stamped envelopes and two sets of stamped pre-addressed envelopes of all property owners of subject, adjacent and nearby properties within 150 feet and/or across the street (as per current Tax Office listings), to whom notice of public meeting and hearing must be sent. Said notices will be sent by the Planning & Zoning Office in envelopes provided by Applicant.
<u>x</u>	Filing Fee of \$300 made payable to Perquimans County. County
	Additional information needed by Planner, Technical Review Committee or County Officials:
~	
descri	PPLICATIONS WILL NOT BE SCHEDULED FOR PUBLIC MEETING UNTIL COMPLETE ), the undersigned, do hereby respectfully apply for a Conditional Use Permit on the property bed herein. I (We) affirm that this application form and attached materials are true and accurate to st of my (our) knowledge.
Sionaf	West Saugh February 25, 2017
n-Engt	ure of Owner or Authorized Applicant Date

(This Application must be submitted to the Planning and Zoning Administrator no less than 25 days prior to the Planning Board's meeting and, where deemed necessary, additional time may be required for review by Technical Review Committee member[s]).



434 Fayetteville Street Suite 2800 Raleigh, NC 27601

February 27, 2017

Perquimans County Board of Commissioners
Attn: Mary Hunnicutt, County Clerk
128 N. Church Street
Hertford, North Carolina 27944
Submitted as a part of the Conditional Use Permit Application Only

Re: Conditional Use Permit Application - Blue Green Solar, LLC and Robert L. Brown

Dear Chairman Jones and Commissioners Muzzulin, Nelson, Leigh, Hoffler, and Woodard:

I write on behalf of my client Blue Green Energy, LLC ("Blue Green"). We are filing with this letter as part of the Conditional Use Permit Application to operate a Large Scale, ground mounted Solar Power Energy System ("Solar Farm") on Tax Parcel No: 2-0069-0013J on Ocean Hwy South (US Hwy 17 South), in Perquimans County, North Carolina. In support of this request, we provide the following information:

#### I. Introduction

Blue Green proposes to construct a solar farm on a portion of a parcel totaling approximately 43.90± acres (Tax Parcel Number: 2-0069-0013J) located on Ocean Hwy South (US Hwy 17), approximately three thousand feet southwest of Perry Long Road in Perquimans County, North Carolina (collectively the "Property") owned by Robert L. Brown. The Property is zoned Rural Agriculture ("RA") and Highway Commercial ("CH"). Adjacent and nearby properties, also zoned RA and CH, to include vacant land used for agriculture and/or timber production.

The portion of the Property to be developed is located within the RA zoning district, which permits development of a Solar Farm under the use category "Large scale, ground-mounted Solar Power Energy System" with a conditional use permit approved by the Board of Commissioners for Perquimans County. Section 907.28 of the Perquimans County Zoning Ordinance ("Zoning Ordinance") sets out requirements for development in the requested use category. The attendant permit application, including a site plan and this brief, is complete and complies with all requirements of the Zoning Ordinance.

The Solar Farm will contain rows of Photovoltaic (PV) cells mounted on pilings driven into the ground. These rows of PV cells are referred to as "solar arrays." The power generated from the Solar Farm will be connected to the power grid for local community "clean power" consumption.

Solar energy is a public necessity. Demand for electricity will continue to increase and solar energy is a clean, cheap, and an unlimited resource with little environmental impact.

The proposed Solar Farm will consume almost no county services: no seats in schools or on school buses, no refuse or recycling needs, no special sheriff protection, no emissions of any kind, no demand for water from depleted aquifers, and no sewage disposal.

#### II. Statement in Support of Application

A. The proposed Solar Farm will comply with all of the requirements of the "Large scale, ground-mounted Solar Power Energy System" use category in Section 907.28 of the Zoning Ordinance.

#### Site Considerations.

The height of the proposed Solar Farm will not exceed 15 feet excluding electric transmission lines and utility poles. It will meet or exceed all setback requirements as depicted on the Site Plan.

#### 2. Lighting.

No lighting or minimal security lighting is proposed for the site.

#### Screening.

The Solar Farm will be screened from US Hwy 17 in accordance with the Perquimans County Zoning Ordinance. A 20-foot landscaped buffer comprising of evergreen trees to reach a height of 7' in 3 years will be planted along both the western-facing front yard portion of the Property facing US Hwy 17 as well as the north and south side yards of the solar facility to screen public right-of-way view from US Hwy 17. The landscaped buffer will be installed outside of the security fence to mitigate sight impact from US Hwy 17 and there are no existing residences on the adjacent properties.

The entire perimeter of the site will be secured by 6-foot-tall chain link fence topped with three (3) strands of barbed wire for a total height of 7 feet and gated for security purposes. The western-facing landscaped buffer, comprised of evergreen plantings, will be planted outside of the security fence with a minimum setback for the security fence in excess of 500 feet from US Hwy 17 and outside of the Highway Corridor Overlay District.

#### Operational Considerations.

The access gate from Ocean Hwy (US Hwy 17) will remain closed and shall be secured at all times except when accessed periodically for entry of maintenance vehicles. The secured entrance will provide 24/7 access for fire department and other public safety vehicles via a NCDOT approved driveway and gravel road for site access.

#### 5. Application Requirements.

All application requirements have been met through submission of the attendant permit application, including a site plan and this brief. The Site Plan shows all required buffers outlined in the Zoning Ordinance and includes horizontal and vertical elevations drawn to-scale. State and local stormwater permits will be sought if required under Article V of the Zoning Ordinance. A driveway permit providing entry from Ocean Highway (US Hwy 17) will be obtained from the NCDOT as required by state law.

#### 6. Approved Solar Components.

All solar components and equipment will have a United Laboratories (UL) Listing (or equivalent). The proposed solar panel configuration is a low profile, fixed-tilt system. The solar panels will face south with 20° tilt to capture maximum solar irradiance and prevent glare.

#### 7. Compliance with Building Code.

Construction of the proposed Solar Farm will be in compliance with all state and local Building Codes and will pass inspection by the Perquimans County Building Inspector once construction is complete.

#### 8. Compliance with National Electric Code.

The photovoltaic system to be installed will be in compliance with the National Electrical Code as approved by the NC Department of Insurance current at the time of construction.

- B. This Conditional Use Permit application for a Solar Farm meets all the general standards for approval as required under Article IX, Conditional Uses of the Zoning Ordinance.
  - 1. That the use will not materially endanger the public health or safety, if located according to the plan submitted as approved.

The proposed Solar Farm will not materially endanger the public health or safety. The site will generate less traffic than one (1) single family home. The solar facility will not be staffed daily; employees are expected to visit the property periodically to check and maintain the equipment and make repairs. The site will be accessible via a driveway from Ocean Hwy (US Hwy 17) in accordance with NCDOT driveway permit.

The proposed Solar Farm will protect against soil erosion and sedimentation. The areas beneath the solar panels will be planted with grass, alfalfa or similar to stabilize the site. During construction, erosion control measures will be maintained in accordance with state

and local regulations. The site will comply with State of North Carolina and Perquimans County stormwater regulations.

The proposed Solar Farm will protect the public, community, and private water supplies and will avoid adverse impacts on surface water or ground water. As there will be no employees on site, there is no need for utilities. State environmental buffers will be maintained and respected.

### 2. That the use meets all required conditions and specifications.

The proposed Solar Farm, if developed according to the plan as submitted and approved, will comply with all specific requirements for the "Large scale, ground-mounted Solar Power Energy System" use category in Section 907.28 of the Perquimans County Zoning Ordinance and the general conditions and regulations contained therein. Setbacks will comply with the setback provisions under Section 907.28 as described above. The proposed Solar Farm meets all height requirements. As such, no system equipment or solar arrays will exceed 15 feet in height excluding electrical transmission lines and utility poles.

All landscape and fencing requirements will be met. The active portion of the site containing equipment will be enclosed and secured by a chain link metal fence 6 feet in height with three strands of barbed wire for a total of 7 feet in height. The site will be accessible by emergency officials 24/7 via a secured, gated entrance.

The proposed Solar Farm is designed to conform to and will be installed in compliance with all building and electrical codes set forth by the State of North Carolina and Perquimans County. All solar system components will have a UL listing and the design and placement of solar panels will be in compliance with the National Electric Code.

# 3. That the use will not substantially injure the value of adjoining or abutting property or that the use is a public necessity.

The proposed use will not injure the value of adjoining or abutting properties. Solar farms are quiet and passive in nature. The only sound occurs during daylight hours with only a quiet hum of electrical transformers, inverters, and substation delivering solar power to the power grid. At night, when the sun is not available, there is no energy being created and no sound on the site. Solar farms generate fewer vehicle trips than the average home. Employees visit the site only periodically to check and maintain the equipment. Solar panels are designed to absorb light rather than reflect it, thus minimizing glare.

Solar energy is a public necessity; it is essential and desirable to the public. Demand for electricity has increased in recent years, and our society is dependent upon conventional sources of power such as coal, gas, and nuclear energy. Conventional sources of electricity are expensive, finite resources that require significant environmental disruption and public

safety risk to maintain or extract. Solar energy is a clean, inexpensive, unlimited resource with little environmental impact.

4. That the location and character of the use, if developed according to the plan as submitted and approved, will be in harmony with the area in which it is to be located and in general conformity with the Perquimans County Land Use Plan.

The location and character of the proposed solar farm, if developed according to the plan as submitted and approved, will be in harmony with the area in which it is to be located. The adjoining properties to the proposed Solar Farm are also zoned RA and CH. The proposed Solar Farm is consistent with the agricultural and rural residential land use pattern that exists in the area today. Solar farms make good neighbors: they are quiet; they do not create dust or odors. Solar farms allow owners to maintain large tracts of land, thereby preserving the rural agricultural characteristics of surrounding districts.

The proposed solar farm will be in general conformity with the Perquimans County Land Use Plan ("CAMA Core Land Use Plan"). According to the map of Projected Future Land Use of Unincorporated Portions of Perquimans County, the Property falls within the Residential Agricultural land use classification. (See Exhibit IX-B to the CAMA Core Land Use Plan.) The Land Use Plan classification for this area is Residential Agricultural, which permits varied residential and non-residential land uses with the goal of maintaining rural character. Solar farms are low-impact land uses that maintain rural character. Their appearance, although lower in profile and some screened with a vegetative buffer, is similar to greenhouses commonly found in agricultural areas.

#### II. Conclusion.

We respectfully request issuance of a conditional use permit to construct a solar farm on the subject property.

Sincerely,

SMITH MOORE LEATHER WOOD LLP

Mark A. Finkelstein

Encureally on Folders, Deputy
JACQUELINE S. FRIERSON, PERQUIMANS CO. NC

Excise Tac \$0.00

BOOK 430 PAGE 230 (2)

PERQUIMANS COUNTY
LAND TRANSFER TAX
AMOUNT S 0.00 B
PAID S 0.00 F

Prepared by & return to:

David R. Pureza

THOMPSON & PUREZA, P.A.

101 West Main Street Elizabeth City, NC 27909

NORTH CAROLINA PERQUIMANS COUNTY

COMMISSIONERS' DEED

THIS DEED made this 31 day of July, 2014, by DONALD MADRY, C. TOMMY HARRELL and EDWARD L. NIXON, Commissioners, collectively "Grantor", to ROBERT L. BROWN, Grantee.

### WITNESSETH:

WHEREAS, DONALD MADRY, C. TOMMY HARRELL and EDWARD L. NIXON are the duly appointed Commissioners and were authorized in that certain Special Proceeding No. 97-SP-13 originally entitled "ROBERT L. BROWN, PETITIONER VS. WILLIAM F. AINSLEY, DORIS A. AINSLEY, FRANK A. BROWN, JOANNE S. BROWN AND DENISE I. HARE," to partition certain real property described in the Petition filed therein, according to the law; and

WHEREAS, the said Commissioners presented their findings and recommendations to the Court;

WHEREAS, The Court thereafter approved the Commissioners' findings and appointed JOSIAH A. WEBB, III, as Surveyor to physically survey the real property in question and prepare a survey in accordance with the findings of the Commissioners;

WHEREAS, in accordance with the Commissioners' findings and the Court's instruction, JOSIAH A. WEBB, III, prepared a survey, which said survey is entitled in part "A SURVEY AND PLAT FOR THE CLERK OF SUPERIOR COURT, PERQUIMANS COUNTY, N.C., ROBERT L. BROWN, PETITIONER VS. WILLIAM F. AINSLEY, DORIS A. AINSLEY, FRANK A. BROWN, JOANNE S. BROWN AND DENISE I. HARE, RESPONDENTS, FILE NO. 97-SP-13", dated January 2, 2014;

WHEREAS, said survey along and the Commissioners' findings and recommendations were presented to the parties and the Court entered an ORDER CONFIRMING REPORT OF COMMISSIONERS approving the Commissioners' findings and the survey prepared in accordance with the written findings of the Commissioners; and

NOW, THEREFORE, NOW, THEREFORE, for and consideration of the foregoing, the said Commissioners do by these present convey unto Grantee, her heirs and assigns, that certain parcel or tract of land situated in Bethel Township, Perquimans County, North Carolina, and more particularly described as follows:

All that certain lot or parcel of land described, delineated and designated as "PARCEL ONE, 3.22 ACRES", "PARCEL THREE, 43.90 ACRES" and "PARCEL SIX, 24.12 ACRES" on that certain map, plat or survey prepared by Josiah A. Webb, III, Registered Land Surveyor, entitled in part "A SURVEY AND PLAT FOR THE CLERK OF SUPERIOR COURT, PERQUIMANS COUNTY, N.C., ROBERT L. BROWN, PETITIONER VS. WILLIAM F. AINSLEY, DORIS A. AINSLEY, FRANK A. BROWN, JOANNE S. BROWN AND DENISE I. HARE, RESPONDENTS, FILE NO.

97-SP-13", dated January 2, 2014, and recorded in Plat Cabinet 3, Slide 4, Map, Perquimans County Public Registry.

TO HAVE AND TO HOLD the aforesaid tract or parcel of land to said Grantee and her heirs and assigns forever, in as full and ample manner as the said DONALD MADRY, C. TOMMY HARRELL and EDWARD L. NIXON, as Commissioners, are authorized and empowered to convey the same.

IN WITNESS WHEREOF, the said Commissioners have hereunto set their hands and seals the day and year first above written.

COMMISSIONERS:

Novele Made (SEAL

DONALD MADKY

C TOMON WARDELL

Edward N. Xon (SEAL)

NORTH CAROLINA

PERQUIMANS COUNTY

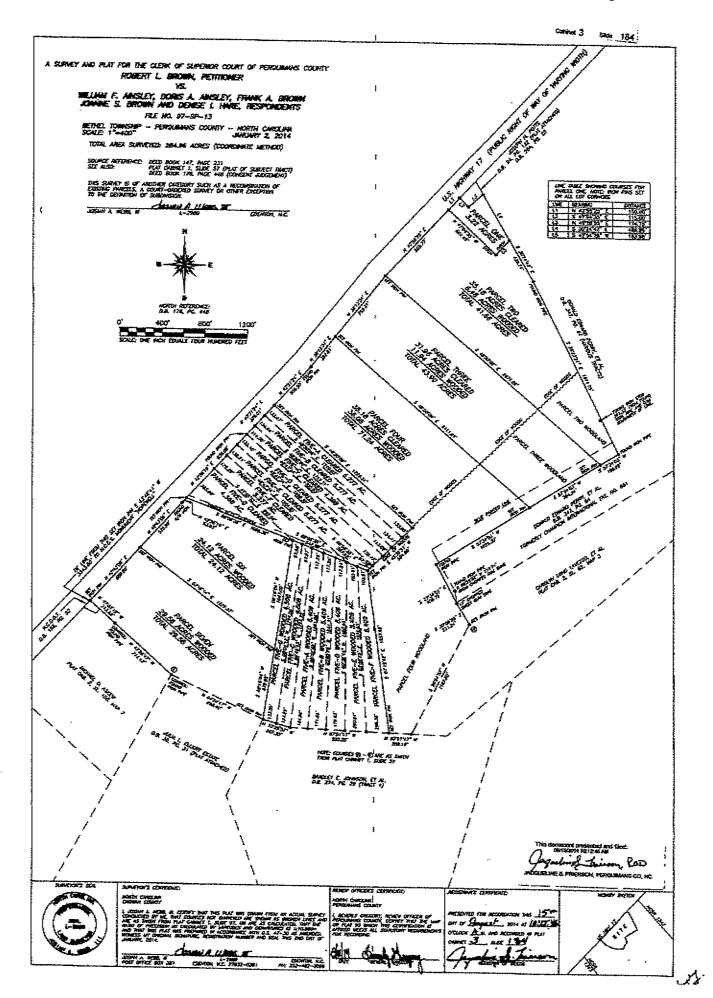
CLERK OF SUPERIOR COURT

I, the undersigned Notary Public of the State and County aforesaid, do hereby certify that DONALD MADRY, C. TOMMY HARRELL and EDWARD L. NIXON, duly appointed Commissioners, personally appeared before me this day and acknowledged the due execution of the foregoing instrument.

Witness my hand and notarial seal this 31 day of July, 2014.

NOTARY PUBLIC

CLERK OF SUPERIOR COURT



# Application for Conditional Use Permit Request Case No. Cuf -17-02

# Owner's Authorization for Agent

NOTE: IF THE APPLICANT REQUESTING DEVELOPMENT APPROVALS OR PERMITS FOR A

PARTICULAR PIECE OF PROPERTY IS NOT THE ACTUAL OWNER OF THE PROPERTY, THE ACTUAL OWNER MUST COMPLETE THIS FORM. IF THE PERSON WHO IS REQUESTING THE APPLICATION IS THE OWNER, PLEASE DISREGARD THIS FORM.
Robert L. Brown - (911 Address TBD) I am (We are) the owner(s) of the property located at Ocean Hwy South, Hertford, NC 27944
I (WE) HEREBY AUTHORIZE Blue Green Energy, LLC / Heath McLaughlin TO ACT ON
MY/OUR BEHALF to appear with my consent before the Perquimans County Board of Commissioners
and Planning Board in order to request approval(s) for development and/or use of those lands described
within the attached application, and as described in the attached deed or other such proof of ownership
as may be required, or other action pursuant to one or more of the following:
[ ] Rezoning Request [ ] Administrative Appeal [ ] Conditional Use District Rezoning [X] Conditional Use Permit [ ] Zoning Variance [ ] Non-Zoning Variance
I authorize you to advertise and present this matter in my name as the owner of the property. If there are
any questions, you may contact me at address 304 Meadow Creek Drive, Chesapeake, VA 23323 or
by telephone at (757) 646-6611  BY: Robert L. Brown
Signature of Owner  Robert L. Brown 1757\ 646\ 6614
1/3//040-0011
Telephone Number
Signature of Owner
Print Name Telephone Number
Sworn to and subscribed before me, this the 25th day of February, 2017.  Notary Publication of Chesapeake  State of Virginia  My commission expires: 4.30-2017

BRITANIE A BRYANT
NOTARY PUBLIC
COMMONWEALTH OF VIRGINIA
MY COMMISSION EXPIRES APR. 30, 2017
COMMISSION # 7585603

# Application for Conditional Use Permit Request Case No. Cup -17 - 02

#### Owner's Authorization for Agent

NOTE: IF THE APPLICANT REQUESTING DEVELOPMENT APPROVALS OR PERMITS FOR A PARTICULAR PIECE OF PROPERTY IS NOT THE ACTUAL OWNER OF THE PROPERTY, THE ACTUAL OWNER MUST COMPLETE THIS FORM. IF THE PERSON WHO IS REQUESTING THE APPLICATION IS THE OWNER, PLEASE DISREGARD THIS FORM.

I am (We are) the owner(s) of the property located at 1400 Block of Ocean Hwy S., Hertford NC 27944

I (WE) HEREBY AUTHORIZE Blue Green Energy, LLC & Robert L Brown TO ACT ON

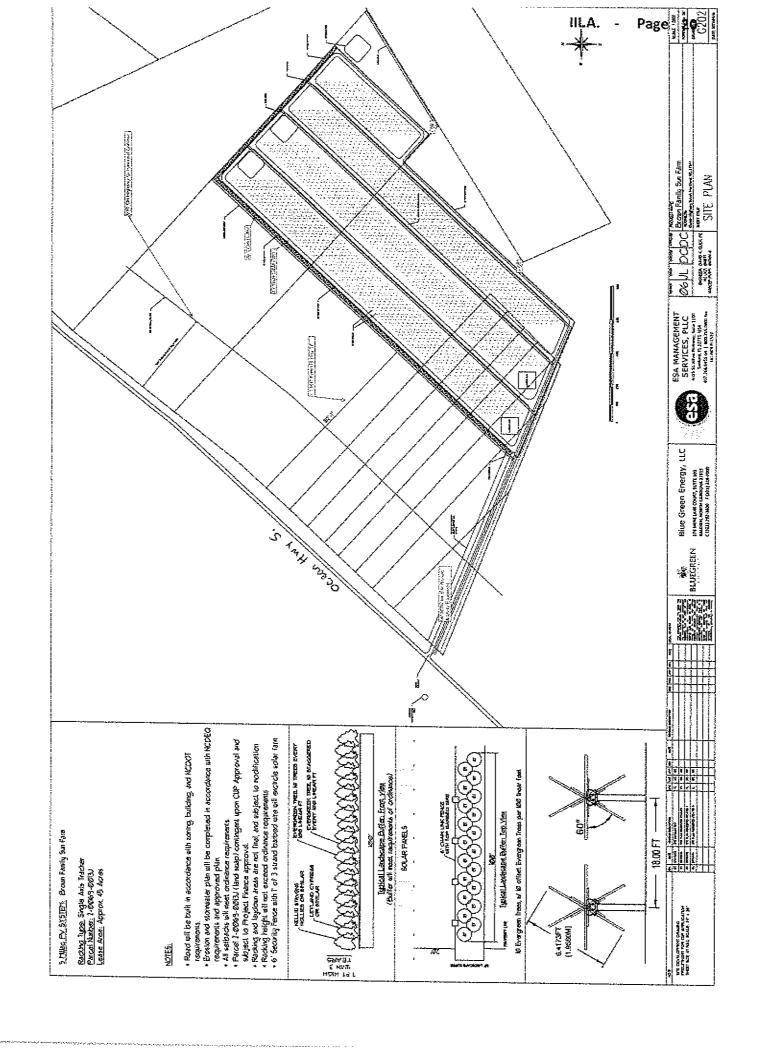
MY/OUR BEHALF to appear with my consent before the Perquimans County Board of Commissioners

and Planning Board in order to request approval(s) for development and/or use of those lands described

within the attached application, and as described in the attached deed or other such proof of ownership

as may be required, or other action pursuant to one or more of the following:

within the attached application, and as described	in the attached deed or other such proof of ownership
as may be required, or other action pursuant to one	
[ ] Rezoning Request [ ] Conditional Use District Rezon [ ] Zoning Variance	[ ] Administrative Appeal ing [x] Conditional Use Permit [ ] Non-Zoning Variance
I authorize you to advertise and present this matte	er in my name as the owner of the property. If there are
any questions, you may contact me at address 7	18 Davemports Lane, Edenton MC 27022
by telephone at (252) 339-7565	or Davembores bane, Edenton, NC 27932 Or
BY: July Alle July Signature of Owner	
Ambrose Willis Proctor	(252) 339-7565
Print Name Llerae N Wooder	Telephone Number
Signature of Owner	
Deborah H. Proctor	
Print Name	Telephone Number
Sworn to and subscribed before me, this the	day of May , 2017.
Notary Public Connu C. Junce Co State of North Canolina	ounty of Jugumans
My commission expires: September 15	5, 2020  SINIE C. PIERCHIE  NOTARY
	PUBLIC OF AN COUNTY



# Do NOT record this page

-Beginning of Proposed Conditional Use Permit No. CUP-17-02 to be recorded by Blue Green Energy, LLC

for

Large scale, ground-mounted Solar Power Energy System located on the east side of Ocean Hwy South (US Hwy 17) approximately 3,000 ft south of Perry Long Road on property owned by Robert L. Brown, Tax Parcel # 2-0069-00013J

Do NOT record this page

# CONDITIONAL USE PERMIT No. CUP-17-02 Page 1 of 8

On the date(s) listed below, the Board of Commissioners for Perquimans County met and held a public hearing to consider the following application:

Authorized Applicant: Blue Green Energy, LLC/Heath McLaughlin, Member

176 Mine Lake Court, Suite #100

Raleigh NC 27615

Property Owners: Robert L. Brown

304 Meadow Creek Drive Chesapeake, VA 23323

Site Location: Portion of 60 +/- acre parcel located on the east side of Ocean Highway

South (US Hwy 17) approximately 3,000 feet south of Perry Long Road.

Tax Parcel Nos: 2-0069-0013J

Zoning Districts: RA, Rural Agriculture

**Proposed Use of Property:** To construct and operate a Large-Scale ground-mounted Solar Power Energy System on property located in Perquimans County, as described herein and depicted on the attached Site Plan. As stated by the Applicant in his Statement of the nature of the proposed use:

"The proposed nature of this Conditional Use Permit is to develop and construct a 5 mega-watt solar farm on approximately 45 acres owned by Robert L. Brown. The proposed solar farm will consist of low-profile ground-mount racking with pilings driven into the ground to an engineered depth well suited for coastal conditions. The racking technology will be a single-axis tracker ground-mount rack system oriented north/south for maximum clean energy power production during the daylight period. The solar power system will not exceed 15' in height with minimal to no security lighting required for near silent operation both day and night. Sight impact to public right-of-way on US Hwy 17 will be minimal as the system will be set back outside of 500'

### CONDITIONAL USE PERMIT No. CUP-17-02 Page 2 of 8

CH Highway Business Corridor with a 20' vegetative buffer and screening that will satisfy the required screening found in the Perquimans County Zoning Ordinance in Article XVIII, Sections 1802 and 1803. Solar farm operations and maintenance will also be minimal post construction with very little traffic, noise, or additional county services required. All federal, state and local building permits will be satisfied prior to start of construction and in compliance with NC state building codes and national electric codes with UL approved electrical system components."

Meeting & Hearing Dates: Planning Board on 4-11-17 & 5-9-2017; & Board of County Commissioners on 6-5-2017

Having heard all the evidence and argument presented at the hearing(s), the Board finds that the application is complete, that the application complies with all of the applicable requirements of the Perquimans County Zoning Ordinance for the development proposed, and that therefore the application to make use of the above-described property for the purpose indicated is hereby approved, subject to all applicable provisions of the Zoning Ordinance pertaining to "Solar Farm (Large-scale, ground-mounted Solar Power Energy System)" and other conditions as follows:

- A. The Applicant, heirs and assigns shall conduct operations in accordance with the plans and application materials submitted to and approved by the Board of Commissioners (BCC), a copy of which is contained in the County Planning & Zoning Office and recorded with the Register of Deeds Office. Any Major Modification proposed to the approved plans shall require reapplication and approval by the Board of County Commissioners. "Major Modification" is defined as "Any significant change in land use, and/or change in the project boundary or property boundary and/or any change that results in an increase in the density or intensity of the project, as shown and described in the approved Conditional Use Permit and Site Plans." However, it is understood that the conceptual layout of the Solar Farm as shown on the attached Site Plan may require adjustments in the exact location of the equipment, pending the outcome of final survey, wetlands delineation, storm water permits, Army Corp of Engineers requirements, and maximization of solar energy production, as applicable. Minimum setbacks and buffering must comply with Section 907.28 of the Perquimans County Zoning Ordinance. In addition, adjustments may be needed in the final locations of access roads within the overall subject property
- B. The approved Site Plan includes a total 5 Mega-watts (AC) of solar power production throughout the subject property. The facility will generate power which will be sold directly to the Power Company servicing the facility. The Solar Farm will consist of a single phase of construction.

#### CONDITIONAL USE PERMIT No. CUP-17-02 Page 3 of 8

- C. The main point of ingress and egress for the facility will be directly off of U. S. Highway 17 South) with an assigned 911 address of Ocean Highway South, Hertford, NC 27944. For both aesthetics and safety, the driveway entrance leading from the public highway shall be surfaced with asphalt or six inches (6") of concrete as measured from the edge of the road for at least 30 feet to facilitate site access in coordination with the NCDOT District Engineer's Office. The remainder of the access or service roads will be constructed of 6" of size 12 crushed stone compacted in native soil to a width of 20 feet with a minimum 30-foot radius of curvature. The Access Roadway is further defined as: "A road bed having a width of 20 feet with a paved entrance apron a minimum of 30 feet long and a minimum 30-foot centerline radius of curvature, with 6" inches of size 13 gravel compacted on native soil in order to provide reliable site access for site construction, maintenance, and emergency vehicles. Said roads must be maintained by the Applicant, heirs and assigns to allow access for emergency vehicles. The access roadway shall be located as specified on the proposed CUP Site Plans.
- D. Prior to final project approval and issuance of a Zoning Permit, the Applicant must apply for and obtain a Driveway Permit from the North Carolina Department of Transportation (NCDOT).
- E. No occupied building structures are anticipated for the solar facility at this time, however, any future proposal to construct an Accessory Building on the property will require the Applicant, heirs and assigns to first apply for and obtain Zoning and Building Permits in compliance with minimum design standards and may require review by the Planning Board to determine if the proposed improvement constitutes a Major Modification. Prior to issuance of a Zoning Permit for any new building, the Applicant, heirs and assigns must provide a Site Plan detailing the existing and proposed site improvements, pursuant to Section 509 of the Perquimans County Zoning Ordinance.
- F. The Solar Energy System equipment and any potential future buildings or structures, shall be secured and screened from routine view from public rights-of-way, existing residential uses and adjacent properties, through compliance with Sections 907.28B(3)(a) and (b), 1802 and 1803.
- G. More specifically, all solar panels and related equipment will meet all required buffering and setbacks along property or leased project boundary lines. The buffering will consist of a security fence plus screening, as required by Sections 907B(3)(a) and (b), 1802 and 1803, and will be continuous around those portions of the perimeter of the project which are not shielded by existing woods or which are interrupted by vehicular access roads. Mounting structures and solar panels will not exceed the maximum height of 15'. Outdoor lighting is expected to be minimal. Standard access gates will be used for any entrances to the Solar Farm and will be kept locked and secured at all times when authorized personnel are not occupying the property. The Facility will meet all Local, State and Environmental requirements.

### CONDITIONAL USE PERMIT No. CUP-17-02 Page 4 of 8

- H. The Solar Farm shall be enclosed with a 6' security fence with 1' of barbed wire with a minimum height of seven (7) feet and screened with either a minimum three foot (3') wide strip planted with dense evergreen vegetation such as Wax Myrtle, Wax-Leaf Ligustrum or other suitable plant material with an initial height of at least five feet (5') with expected growth of at least seven (7) feet in height within three (3) years or a twenty (20) foot wide strip of natural wooded area. Minimum setbacks and buffering must comply with Section 907.28 of the Perquimans County Zoning Ordinance.
- I. <u>Vegetative Buffer Bond</u>: Applicant shall produce a \$20,000 cash bond (or other security) to be held in escrow until such time as the buffer screening requirements in the approved CUP are satisfied. Upon issuance of a Certificate of Zoning Compliance or other final inspection to confirm compliance with CUP requirements, such bond or other security shall be released or cancelled within (10) ten days thereafter. Vegetative buffer must be completed and approved prior to commercial operation date.
- J. The Applicant, heirs and assigns shall take every precaution to ensure there is no increased stormwater directed onto adjacent properties resulting from new construction and development on the subject property. Should unforeseen stormwater problems occur, the Applicant, heirs and assigns shall take immediate action to rectify the situation in coordination with the owner of any adjacent property adversely impacted by stormwater runoff.
- K. The Applicant, heirs and assigns shall submit a drainage plan for review by the Perquimans County Soil & Water Conservation District Office to confirm acceptance of proposed culverts and compliance with storm drainage requirements of the NCDEQ.
- L. Applicant's Obligation to Restore the Property at the end of the Lease Term: The Applicants, heirs and assigns shall do the following with respect to any portions of the Property disturbed in the course of Solar Operations:
  - Within six (6) months after completion of construction of the solar project, the Applicant, heirs and assigns, shall restore such portions of the Property to a condition reasonably similar to its condition on <u>June 5, 2017</u>, except for any parts of the Property that the Applicant determines it needs for continuing Solar Operations; and
  - 2) Within twelve (12) months after the expiration, surrender or termination of the Lease between Robert L. Brown and Blue Green Energy, LLC, the Applicants, heirs and assigns shall restore the Site to substantially its RA (Rural Agricultural) condition as of the CUP approval date using prudent engineering practices where applicable, including, without limitation, the removal of (i) all improvements and solar farm related alterations on the

### CONDITIONAL USE PERMIT No. CUP-17-02 Page 5 of 8

subject Tax Parcel, without limitation, all fencing, roads, solar panels, racking, and pilings, and other improvements or alterations, and shall rough grade the Site to the same condition of level as existed as of the CUP approval date, and (ii) any electrical or communication or other utility poles, lines and connections (unless such lines, equipment, and connections are used in connection with subject Tax Parcel and Property Owner elects to allow such lines and connections to remain); provided, however, that Applicant shall not be obligated to replant any crops or plants, and (iii) remove from such portions of the Property any Solar Energy System owned or installed by Applicant thereon, and (iv) restore, in a commercially reasonable manner and to commercially reasonable standards, such portions of the Property to a condition reasonably similar to its condition as of *June 5, 2017*, specifically to a farmable condition.

- M. The Conditional Use Permit is approved and recorded with the Applicants' conceptual Site Plans, to become the basis for the Zoning Permit issued by the Planning & Zoning Office upon submittal and approval of a final Site Plan. If the Conditional Use Permit is not recorded in the Register of Deeds Office by the Applicant, heirs and assigns within three (3) months from the date of BCC approval, the BCC may revoke the Conditional Use Permit.
- N. Annual Reports: The Planning Board and Board of County Commissioners hereby acknowledge the Applicant's intent to complete construction of the Solar Farm in 2017. During construction of the project, the Applicant, heirs and assigns shall provide the County with annual reports outlining progress to date along with circumstances that may result in delays. In the event construction will be delayed beyond (June 5, 2018), the Applicant, heirs and assigns shall formally request an extension be granted by the Board of County Commissioners; otherwise the BCC may revoke the Conditional Use Permit.
- O. Prior to the issuance of a Certificate of Zoning Compliance, the Applicant, heirs or assigns shall provide certified "as built drawings" to the County showing the locations of the solar panel farm location, roads, transmission lines, equipment, components, and all related improvements. Operation of the entire facility or any individual component of the facility may be delayed at the discretion of the Planning & Zoning Administrator to allow for the review and issuance of said certificate which is based upon determination by County staff or its outside consultants, of compliance with the CUP and other applicable zoning standards.
- P. Pursuant to Section 509 of the Perquimans County Zoning Ordinance, no Certificate of Zoning Compliance will be issued until all required site improvements have been completed and an appropriately licensed person submits an "as built" plan, where deemed necessary. No Final Building Inspection will be conducted and no Certificate of Occupancy will be issued until a Certificate of Zoning Compliance has been issued.

### CONDITIONAL USE PERMIT No. CUP-17-02 Page 6 of 8

- Q. <u>Continued Access and Inspections</u>: For a period of up to 12 months after the Applicant, heirs and assigns submits the certified "as built" drawings, County staff may confirm compliance with the specifications determined to be within compliance according to the Perquimans County Zoning Ordinance, Sections 907.28B.(1)-(8), as amended.
- R. <u>Cultural Resources</u>: The Applicant, heirs and assigns shall inform the County about any historical or archaeological resources found within the project boundaries and provide an opportunity for the County to document said resources. In addition, the Applicant, heirs and assigns shall submit a copy to the County of any inventory, study, plan, etc., required or prepared by State or Federal regulations or agencies which documents historical or archaeological resources found within the project boundaries.
- S. <u>Sign Permits</u>: A separate Sign Permit must be obtained from the Planning & Zoning Office and the Building Inspections Department for any sign not exempted or otherwise required by local, State or Federal law.
- T. Applicant, heirs and assigns shall accommodate and support and hold training sessions for emergency service personnel if requested by the Emergency Services Director with adequate advanced notice.
- U. The access point from Ocean Highway South and the point of interconnection and related attachment facilities and appurtenances are approved for certain portions of the subject property (known as Tax Parcel No. 2-0069-0013J) which are zoned CH and RA as per the approved CUP Site Plan in support of the proposed Solar Power Energy System located on the east side of Ocean Highway South (US Hwy 17 South) approximately 3,000 feet south of Perry Long Road. All other site improvements for the proposed Brown Family Sun Farm Solar Power Energy System shall be located within the RA, Rural Agriculture District.

If any of the conditions affixed hereto or any part thereof shall be held invalid by a court or void without remedy, then this permit shall be void and of no effect.

# CONDITIONAL USE PERMIT No. CUP-17-02 Page 7 of 8

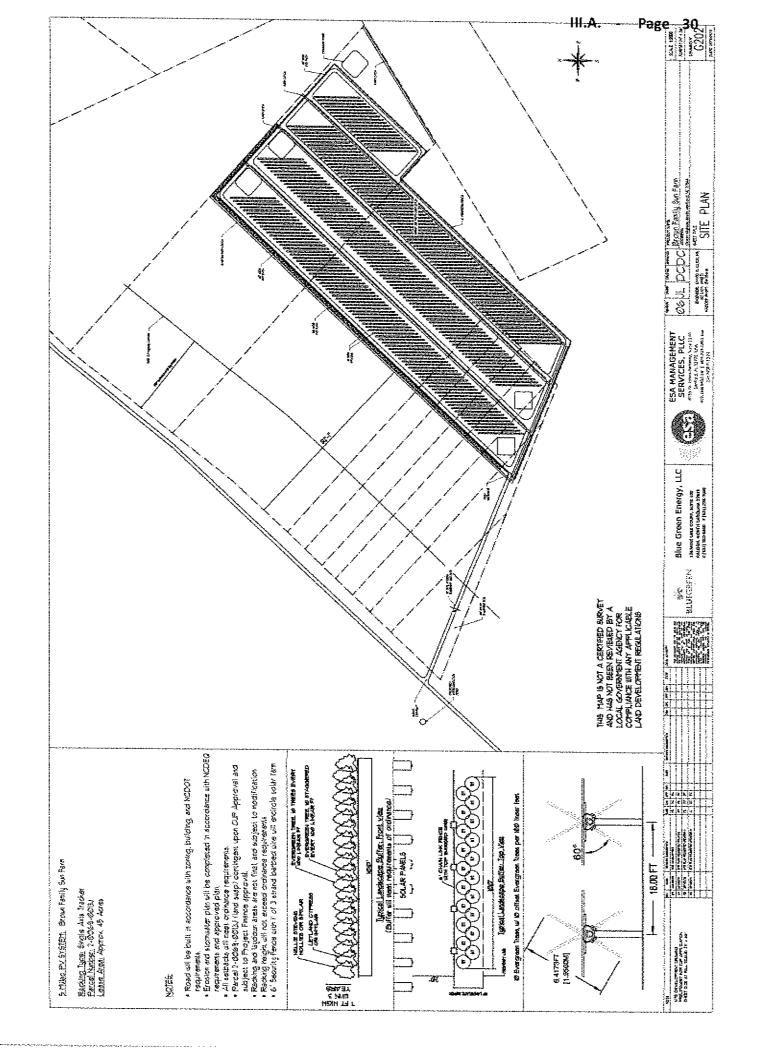
IN WITNESS WHEREOF, Perquimans County has caused this permit to be issued in its name, and the undersigned, being all the authorized applicants, agents, representatives, or property owners of the property above described, do hereby accept this Conditional Use Permit, together with all its conditions, as binding on them and their successors in interest.

T. Kyle Jones, Chai	r, Board of Comn	nissioners	]	Date	<del></del>
Attest:Mary	P. Hunnicutt, Cl	erk to the Board		Date	(Seal)
				*******	
I (We),	of its conditions a	ge that no work	may be done	nursuant to this r	ermit except in
			·		
Blue Green Energy, By: Heath McLaugh				Date	
The State of	<b>***</b> *********************************				
	Count				
I,hereby certify that _				for the said State :	
before me this day a		the due execution	n of the forgo	ing instrument.	onany appeared
WITNESS my hand	and notarial seal,	this the	day of	, 20	'
WITNESS my hand	and notarial seal,	this the	day of	, 20	·'
WITNESS my hand  My Commission exp		this the	day of Notary I		

### CONDITIONAL USE PERMIT No. CUP-17-02 Page 8 of 8

Insert Here Site Plan(s) no larger than 8.5" X 14" which bear(s) the following statement:

"THIS MAP IS NOT A CERTIFIED SURVEY AND HAS NOT BEEN REVIEWED BY A LOCAL GOVERNMENT AGENCY FOR COMPLIANCE WITH ANY APPLICABLE LAND DEVELOPMENT REGULATIONS."



## Do <u>NOT</u> record this page

-End of Proposed Conditional Use Permit No. CUP-17-02 to be recorded by Blue Green Energy, LLC-

for

Large scale, ground-mounted Solar Power Energy System located on the east side of Ocean Hwy South (US Hwy 17) approximately 3,000 ft south of Perry Long Road on property owned by Robert L. Brown, Tax Parcel # 2-0069-00013J

Do <u>NOT</u> record this page

This document presented and filed: 05/10/2017 04:05:58 PM

JACQUELINE S. FRIERSON, PERQUIMANS CO, NO

414626

BOOK 463 PAGE 362 (3)

Prepared by/return to: Rachel S. Gunther, Esq. 147 N. Church Street Hertford, NC 27944

Tax Parcels:

2-0069-0013L

2-0069-0013J

2-0069-0013K

2-0069-0013A

2-0069-0013B

2-0069-0013C

2-0069-0013D

2-0069-0013E

2-0069-0013F

## MEMORANDUM OF REAL PROPERTY EXCHANGE AGREEMENT

This is a memorandum of that unrecorded REAL PROPERTY EXCHANGE AGREEMENT ("Contract") dated May \_\_\_\_\_, 2017, between: ROBERT L. BROWN, SR., hereinafter referred to as "BROWN", and AMBROSE WILLIS PROCTOR, AND DEBORAH H. PROCTOR hereinafter collectively referred to as "PROCTOR" for the exchange of real property which are currently portions of the parcels known as Perquimans County Tax Map Numbers 2-0069-0013L; 2-0069-0013J; 2-0069-0013K, 2-0069-0013A,

2-0069-0013B, 2-0069-0013C, 2-0069-0013D, 2-0069-0013E, 2-0069-0013F hereinafter referred to as "the Property".

Let it be known, that for good and valuable consideration, BROWN and PROCTOR agreed to exchange divided portions of the Property upon the terms and conditions set forth in the Contract. Except as provided in the Contract from the date hereof, neither PROCTOR nor BROWN shall not have the right, with respect to the

Property, to enter into any new contracts, agreements, oral or written, without the prior written consent of the other party.

This Memorandum is not a complete summary of the Contract. Provisions of this Memorandum shall not be used in interpreting the Contract. In the event of conflict between this Memorandum and the Contract, the Contract shall control.

WITNESS the following duly authorized cionate

and the second and and second second signal	res:
PROCTOR:  AMBROSE WILLIS PROCTOR	5-9-17 Date
STATE OF NORTH CAROLINA COUNTY OF Propriessor to wit:	·
I, a Notary Public of the County and State afor PROCTOR, personally appeared before me this the foregoing instrument. Witness my hand	and official stamp, this day of
DEBORAH H. PROCTOR	Date PUBLIC
STATE OF NORTH CAROLINA COUNTY OF Projumans, to wit:	THO MAN COLATE
I, a Notary Public of the County and State PROCTOR, personally appeared before me this the foregoing instrument. Witness my hand	day and acknowledged the execution of and official stamp, this 9 day of
•	WOTAR A
	A COUNTY OF

## PERQUIMANS COUNTY BOARD OF COMMISSIONERS PLANNING & ZONING STAFF REPORT

Deadline for Submission - Tuesday 9 a.m. - Six Days Prior to BCC Meeting

### June 5, 2017

#### BCC MEETING DATE

TO:	Frank H	eath, (	County Manager			DATE:	May	17, 20	)17	
FROM:	Rho	nda Mo	ney, GIS/Planner	·		1	PHONE:	426-	2027	<del></del>
SUBJECT	D082	2-0046	ion of Conditions sland Christian F -HI, 2-D082-0059 nto one parcel zo	9-НІ <b>%</b> епо <b>м</b> аг	ip, to construct 2-D082-J001-Hi	a shar	~~~ ~~~	by Is	mael l	
									Legal	Review
	ng map Idment	X	CONDITIONAL USE PERMIT	<del></del>	ORDINANCE OR RESOLUTION		legislati Public he	-	ι	)
	ng text Idment		major Subdivision	x	Consistency STMNT & MOTIO		QUASI-JUD PUBLIC HE		•	)
	R TEXT IDMENT		PUD MAJOR MODIFICATION	<b>X</b>	EX PARTE COMMUNICATION	₹S	other pl Item	ANNING	•	)
		FORM	MODIFICATION  IATION: (Attach	additio		4S	item			·

#### PROCEDURAL ISSUES:

Potential Schedule for Public Hearings: Advertisement and notification were timely and in accordance with other State and local laws, thereby qualifying the request for the Planning Board's review and actions on May 9, 2017, and the Public Hearing by the Board of County Commissioners.

Consideration of CUP Criteria and Proposed Conditions: Similar to the Planning Board's review, the County's Zoning Ordinance provides for the BCC to consider the proposed CUP at a public hearing and to use Sections 903(a) thru (d) as summarized in the Table as a guide (see next page).

Quasi-Judicial Procedures for Conditional Use Permit: Quasi-Judicial procedures apply to the BCC's public hearing for the purpose of receiving information from the applicant and any other person of standing for the proposed Conditional Use Permit.

-Continued on next page-

## SUGGESTED MOTIONS/RECOMMENDATIONS/ACTIONS: (See Table of Section 903 Findings)

Pursuant to Sections 903 (a) through (d) of the Zoning Ordinance: The BCC is requested to use one of the following sets of scripts to form the desired motion for approval or denial of the proposed CUP, as follows:

### SUGGESTED ACTIONS TO APPROVE:

- (1) Motion to find proposed Conditional Use Permit No. CUP-17-03 to be consistent and in harmony with the existing development pattern in and around 315 Holiday Lane; and
- (2) Motion to Approve Conditional Use Permit No. CUP-17-03: requested by Ismael Melendez on behalf of Island Christian Fellowship, to construct a church on current combined Tax Parcel number 2-D082-Q059-HI zoned RA-25, conditioned upon (revise, add or delete from list of conditions contained in the DRAFT Conditional Use Permit), adopting other Section 903 Findings to support the motion.

**SUGGESTED ACTIONS TO DENY:** Motion to deny Case No CUP-17-03 would utilize both of the above-noted motions stated in the negative tense.

REVISED 8-20-12



# Perquimans County, North Carolina APPLICATION FOR CONDITIONAL USE PERMIT REQUEST Case No. Cuβ - 17 - 63

This section to be completed by County:
Date received: 4-20-2017;av.sv Received by: P. Men sy
Date completed: Confirmed by:
Subject Property Tax Map No(s): 462/649 tembered to 2-Dosa-Q 459
Subject Property Zoning District(s): LA-25
Will proposed Conditional Use require site improvements? Yes
Will proposed Conditional Use require review by other agencies? Y & S

Applicant's Information
Name(s) of Owner(s): I sland Christian Fellowship, INC.
Street Address: 121 Chubhouse Rd
City/State/Zip Code: Hertford NC 27964
Phone Number(s): 252.562. 5000 Fax: 252.404. 0215 E-mail Address: ismaelmelendez 63
Applicant (if different from Owner): Ismad mounces @gmail.com.
Street Address: 31 Queenswood Blud
City/State/Zip Code: Elizaboth City NC 27909
Phone Number(s): 252-5620 Fax: 252-404-0215 E-mail Address: ismaclinety dez 13
Person to receive comments and correspondence: Isnitel melandez @gmail. @pm
Description of Property
Address(es) of Subject Property: 315 Holiday Lane, Hertford NC 27944
Property Appraiser's Parcel Nos.: 2-D082-0 046-HI: 2D082-0 059-HI: 2D082-J 661-HI
Location: This property is located on the <u>NE</u> side of + Holiday / Anc. Road
approximately 425 feet East of Willernes Total Road
Township Region: Bethel Subdivision: Holidan Island Block - Lot Nos deg dul 7
acres. Lot width: 48'-200' feet. Lot depth: /49'-265'
Flood Plain: AE. 2%, x Community Panel No.:
1) I (We), the undersigned, do hereby respectfully make application and request the Planning Board
and Board of Commissioners to consider a proposed Conditional Use Permit to make use of the
Subject property as follows: 2.11 4.4
property is zoned Place A. f. L.
owned by Island Christian Followshy, Two as evidenced by deed recorded in Real Estate
Book, Page OR Will File Number in the Perquimans County Register of
Deeds.  7 Lot J1 Book 400, Page 332  Lot O46 Book 383, Page 119  Lot \$659 Book 383, Page 117

Perquimans County Board of Commissioners Hertford North Carolina 27944 March 13, 2017

Dear Members of the Board of Commissioners:

The congregation of Island Christian Fellowship desire a permanent home and the membership believe that our mission is to serve and provide spiritual growth for this community as well as provide an opportunity for the "unchurched" residents in our local area. We have increasingly measurable success in that eight new members have joined within the last six months and new visitors who live here are now attending our services on a regular basis.

From our beginning as a church in February of 2008, the congregation voted to set aside 10% of our general fund offering to have resources to purchase land when an appropriate site became available. A site search committee was formed and the site, affirmed in this application, was proposed. After a thorough assessment and presentation, the congregation voted unanimously to proceed with the acquisition of these three lots, lot 59-0, lot 46-0, and lot J1. It was determined lot J1 was not in a flood plain and would therefore be suitable for building the church building.

The lots provide adequate building space, adequate parking space, a viable location and esthetically pleasing surroundings. We believe the church to be an asset to the present and future growth of this community. We also believe the church will improve property values to neighboring and nearby properties.

ICF has already purchased some expensive equipment, including an electronic keyboard, communion trays and chalices, linens and banners, power point projection and sound system, some office furnishings, four sets of song books to serve the various needs of our congregation, storage equipment, and a portable rack for transporting equipment.

We have continued to hold weekly Worship Services each Sunday beginning at 10:00 AM and Bible Study every Wednesday night beginning at 6:30 PM, in the Holiday Island Property Owners Association Clubhouse by a rental agreement for the last nine years.

We have examined metal and stick-built buildings, and have determined our preference will be a metal building. We are now beginning our third year of successful, intensive fund raising for this purpose. We plan to have two paved handicapped parking spaces (14x18) near the entrance alongside three reserved parking spaces. There will be twenty regular (9x18) parking spaces in the adjoining lots. The parking areas will be gravel. Both the entrance and exit to the church will be a two-way, 24-foot drive, allowing traffic in both directions and will therefore provide safety both on entering and exiting the church via Holiday Lane.

The building will be 36x66 will include a 45x36 sanctuary to seat 70 people. Additional space will be allocated to two bathrooms, a stage area, and office and storage areas.

We would like your support for our endeavor. We are a church ready for a permanent home and believe this site chosen by the membership to be the ideal location for Island Christian Fellowship Church.

Ismael Melendez, Pastor Island Christian Fellowship Church 121 Clubhouse Road Hertford NC 27944

## Application for Conditional Use Permit Request Case No. 641-17-03

2) The following is from the most recent County Tax Office listing and contains all of the individuals, firms, or corporations owning properties involved in the Conditional Use Permit request as well as the owners of all properties any portion of which is within one-hundred fifty (150) feet of the subject property. This includes any property owner who is adjacent to the subject property (to the side, rear or front) and across the street.
See attacked chart.

Name	Address
a	
ь.	
b	
C	
d	
e	
f	
g.	
g	
h	
;	
i	
j	
k	
ì	

NAME	ADDRESS_1	ADDRESS_2	ADDRESS 3
BENSON, ELMER	336 HOLIDAY LANE	HERTFORD, NC 27944	
COATS, ROBERT V. & PATRICIA A.	108 AUTUMN COVE DRIVE	<u> </u>	
COX, LEONA E	291 GREAT HOPE CHURCH RD	4	***************************************
DENNIS, KENNETH A & ROSEMARY J	4405 PUTNAM COURT	VIRGINIA BEACH, VA 23462	4-1-4-5-1-5-1-5-1-5-1-5-1-5-1-5-1-5-1-5-
ELLIS, LAVONNE P. REVOCABLE	LIVING TRUST	917 MAINS CREEK ROAD	CHESAPEAKE, VA Z3320
	6419 E DAVID DR.	TUCSON,AZ 857300-3606	
GLENN, JAMIE A & ABIGAIL	409 GARRISON PLACE	VIRGINIA BEACH, VA 23452	**************************************
GODWIN, JIMMY L. & BETTY J.	324 HOLIDAY LANE	HERTFORD, NC 27944-9677	**************************************
HAROLD-WILLIAMS DEVELOPMENT CO	5101 CHESHIRE LANE	LANHAM, MD 20706	***************************************
ISLAND CHRISTIAN FELLOWSHIPING	120 DRIFTWOOD DRIVE	HERTFORD, NC 27944	}*************************************
LARKIN, LILLIAN L.	3300 WAFEFIELD DRIVE	PORTSMOUTH, VA 23703	
MILLS, RICHARD T & FAITH ANN	132 OAK RIDGE COURT	HERTFORD, NC 27944	
MOREFIELD, CHARLES E. & NORMA	901 LOUISA AVENUE		
RIES, KENNETH L, TRUSTEE	UNDER JUNE 6, 1997 AGREM	181 FLYWAY DRIVE	HERTFORD, NC 27944
: ليب	% 1211 E CHESTNUT STREET	KANKAKEE, IL 60901-4320	00000
SMILEY, WAYNE E & CINDY	126 REDWOOD STREET	HERTFORD, NC 27944	
SPEARS, ROY E. & MERILYN C.	8604 PARTRIDGE PT RD		
VIRGINIA MUSEUM OF MARINE SCI.	717 GENERAL BOOTH BLVD.	VA BEACH, VA 23451	
WALKE, WILLIAM W. & MARIE B.	3973 BORDER WAY	VIRGINIA BEACH, VA	23456-1506
WITHROW, JAMES A & GARLON ANN	114 DISCOVERY COURT	HERTFORD, NC 27944	***************************************
		**************************************	

## Application for Conditional use Permit Request

Case No. Cup -17-03

Use an additional sheet of paper if necessary.

## 3) Statement of the nature of the proposed use:

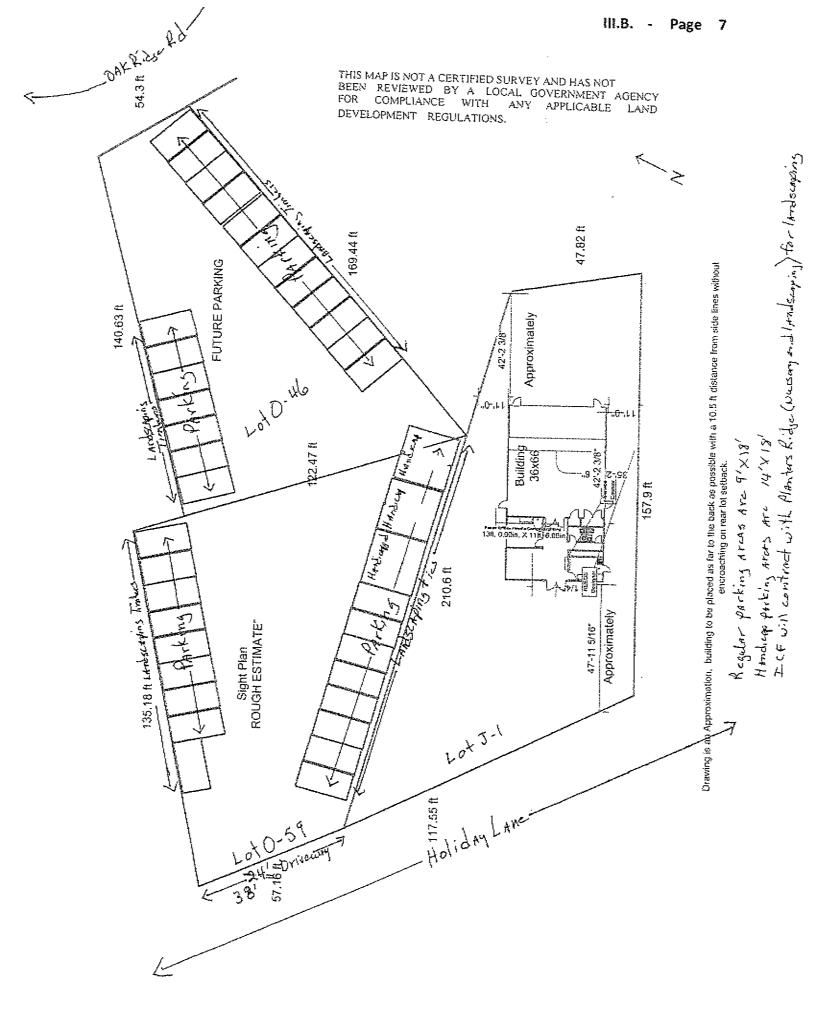
February of 2008 was the beginning of Island Christian Fellowship. Since that time we have rented space from the Holiday Property Owners Association to hold worship services, Bible study, and meetings and fundraisers and other special events that are always open to the community and surrounding areas. We are now seeking a permanent home.

The congregation unanimously approved purchase of lot O-59, lot O-46, and lot J-01. After much investigation it was determined that lot J-01 was the most suitable for building our building. Lots O-59 and O-46 will be utilized for parking and a two-way 24 foot wide driveway with both entrance and exit onto Holiday Lane. This will maintain a high level of safety.

We have examined metal and stick-built buildings and have determined our preference will be a metal building. We are now beginning our third year of successful, intensive fund raising for this purpose. We plan to have two paved handicapped parking spaces (14'x18') near the entrance alongside three reserved parking spaces. There will be twenty regular 9x18' parking spaces in the adjoining lots. The parking areas will be gravel. Island Christian Fellowship will contract with Planters Ridge (nursery) for landscaping the grounds to insure curb appeal to all who passes by.

The building will be 36'x66' and will include a 45'x36' sanctuary to seat 70 people. Additional space will be allocated to two bathrooms, a stage area, and office and storage areas. We have already purchased some expensive equipment, including an electronic keyboard, spinet piano, communion trays and chalices, linens and banners, power point projection and sound system, some office furnishings and storage equipment.

We believe the church to be an asset to the present and future growth of this community and that it will be maintained with proper landscaping to add to the aesthetics of the area. Island Christian Fellowship is seeking your approval of our request to build a permanent home for our congregation.



## Application for Conditional Use Permit Request Case No. 64 - 17 - 03

Attach the fol	ollowing:	
Comp	pleted Application.	
	r addressed to the Perquimans County Board of tail. The Applicant is advised to address any red by the Zoning Ordinance, Sections 903(a), (	
Proof	of Ownership.  Church beerd signed it er's Authorization for Agent, if applicable.	
Legal Condit	Description(s) and/or boundary survey(s) to itional Use Permit.	be used as an exhibit to the proposed
Site pla Zoning	lan prepared in accordance with Section 509 an g Ordinance.	d Article IX of the Perquimans County
street (	self-addressed stamped envelopes and two sets rty owners of subject, adjacent and nearby pr (as per current Tax Office listings), to whom no Said notices will be sent by the Planning & cant. 2 more stamps attached	operates within 150 feet and/or across the
Filing I	Fee of \$300 made payable to Perquimans Coun	ity. receipt # 91/399
5 follow Reco	onal information needed by Planner, Technical	Review Committee or County Officials:
	ing Comm. Hee Meeting Minutes	
I (We), the un described herei	The information and statement times for Constituted Conjunction Architectural ATTIONS WILL NOT BE SCHEDULED FOR PURPLEMENT ASSETTIONS WILL NOT BE SCHEDULED FOR PURPLEMENT. I (We) affirm that this application form and (our) knowledge.	SCORDER OF THE PROPERTY OF THE
Signature of Ov	wner or Authorized Applicant D	4/19/17 ate

**9** 

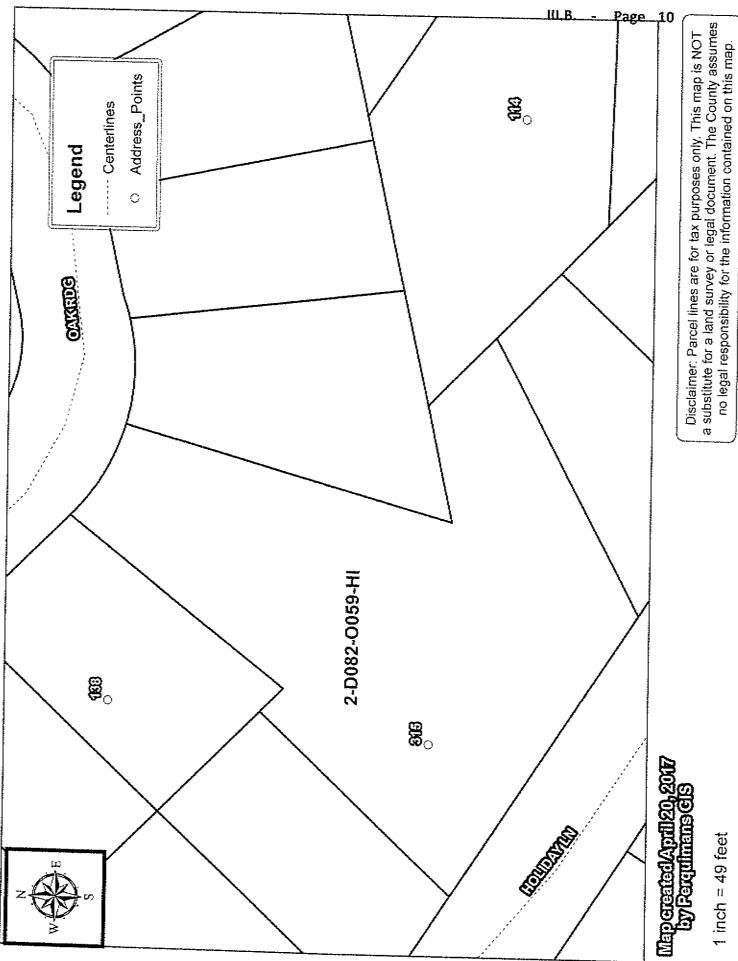
(This Application must be submitted to the Planning and Zoning Administrator no less than 25 days prior to the Planning Board's meeting and, where deemed necessary, additional time may be required for review by Technical Review Committee member[s]).

## Application for Conditional Use Permit Request Case No. 17-15-03

## Owner's Authorization for Agent

NOTE: IF THE APPLICANT REQUESTING DEVELOPMENT APPROVALS OR PERMITS FOR A PARTICULAR PIECE OF PROPERTY IS NOT THE ACTUAL OWNER OF THE PROPERTY, THE ACTUAL OWNER MUST COMPLETE THIS FORM. IF THE PERSON WHO IS REQUESTING THE APPLICATION IS THE OWNER, PLEASE DISREGARD THIS FORM.

I am (We are) the owner(s) of the property located at 315 Holiday Lane Hothad, NC
I (WE) HEREBY AUTHORIZE Pastor Ismael Melendez TO ACT ON
MY OUR BEHALF to appear with my consent before the Perquimans County Board of Commissioners
and Planning Board in order to request approval(s) for development and/or use of those lands described
within the attached application, and as described in the attached deed or other such proof of ownership
as may be required, or other action pursuant to one or more of the following:
to one of those of the following:
[ ] Rezoning Request [ ] Conditional Use District Rezoning [ ] Zoning Variance [ ] Non-Zoning Variance
I authorize you to advertise and present this matter in my name as the owner of the property. If there are
any questions, you may contact me at address (2) ( WMANICE LAST
by telephone at (252) 426-1701. (Holiday Island)
(mana)
BY: Kuth Hickhinson
Signature of Owner
Print Name  Telephone Number
Telephone Number  Helin Beatter (overseer)
Signature of Owner
Olelia Beatty 252-370-4377
Print Name Telephone Number
KEITH THACKMONTON OVERSEAR
Super to and subscribed 1. Company to and the super su
Sworn to and subscribed before me, this the 7th day of 11 A 4 , 2017.
Notary Public Easline V Hecha County of longumans
State of North Carolina
My commission expires: 75 2020 EARLINE V HERBA NOTARY PUBLIC
PERQUIHANS COUNTY North Carolina Hy Commission Expires 07/05/2020



1 inch = 49 feet

## Do NOT record this page

-Beginning of Proposed Conditional Use Permit CUP-17-03 to be recorded by Island Christian Fellowship

> to construct a church at 315 Holiday Ln in Holiday Island subdivision

> > Do NOT record this page

## CONDITIONAL USE PERMIT No. CUP-17-03 Page 1 of 4

On the date(s) listed below, the Board of Commissioners for Perquimans County met and held a public hearing to consider the following application:

Authorized Applicant: Is

Ismael Melendez for Island Christian Fellowship Church

121 Clubhouse Road, Hertford NC 27944

Site Location:

315 Holiday Lane, Hertford NC 27944

Tax Parcel No:

2-D082-Q059-HI (re-combination April 20, 2017; Deed Bk 462, pg 649)

**Zoning District:** 

RA-25, Residential & Agriculture

Proposed Use of Property: Construction of a 36' X 66' Church Building (to include a 45' X 36' sanctuary for 70 persons and onsite parking as shown on attached Site Plan to serve as a permanent home for Island Christian Fellowship Church (ICF) to hold weekly Sunday Worship Services, Sunday School for all ages, Monday morning prayer service and committee meetings for a variety of services and programs in the church. Entrance and exit to church parking will utilize a two-way driveway onto Holiday Lane. In addition to the 1,620 square foot sanctuary, additional space will be allocated to two bathrooms, a stage area, an office and storage areas. ICF plans to have two paved handicapped parking spaces (14'x18') near the entrance alongside three reserved parking spaces. The parking areas will be gravel. Proposed construction is subject to the conditions listed in the Minutes of the Board of County Commissioners and in accordance with all applicable Federal, state and local permits, licenses and other approvals required for a church building.

Meeting & Hearing Dates: Planning Board on 5/9/17 & Board of Commissioners on 6/5/2017

Having heard all the evidence and argument presented at the hearing(s), the Board finds that the application is complete, that the application complies with all of the applicable requirements of the Perquimans County Zoning Ordinance for the development proposed, and that therefore the application to make use of the above-described property for the purpose indicated is hereby approved, subject to all applicable provisions of the Zoning Ordinance pertaining to "Churches and their customary uses" and subject to the following conditions:

## CONDITIONAL USE PERMIT No. CUP-17-03 Page 2 of 4

- (1) Applicant shall conduct operations strictly in accordance with the plans and application materials submitted to and approved by the Board of Commissioners (BCC), a copy of which is contained in the County Planning Office and filed with Register of Deeds office. Any major modification proposed to the approved plans shall require reapplication and approval by the BCC;
- (2) County staff to confirm compliance with conditions stated at Section 907.15 (regarding additional building setbacks for accessory buildings; screening and buffering of buildings, parking lots and intensive recreational uses, and vehicular access and traffic circulation), as well as general compliance with Section 509 (site improvements, surfacing materials) and Article XIX (other parking lot requirements);
- (3) The main entrance and exit of the Church property shall be via Holiday Lane. Oak Ridge may serve only as a secondary point of ingress and egress, however, the Church will make every effort to minimize vehicular traffic on Oak Ridge which is a local residential road with the primary function of providing access to single family residences;
- (4) The Holiday Lane driveway located on the south side of the property as shown on the attached Site Plan shall be surfaced with asphalt or six inches (6") of concrete for a distance of fifteen (15) feet back from the edges of the paved public road (Holiday Lane). This will function as an apron to prevent excessive wear and tear to the edge of the pavement;
- (5) Driveway Permits or Encroachment Permits from NCDOT shall be obtained by the Applicant prior to commencing above-noted work within State right-of-way;
- (6) At least 18 parking spaces shall be appropriately demarcated with wheel stops, painted lines, landscape timbers, railroad ties or other markings;
- (7) The number of handicapped parking spaces required by the State Building Code must be marked in accordance with any additional State law which may apply, in coordination with the Planning & Zoning Office and Inspections Department for applicable Sign Permit (issued separately from the Zoning Permit);
- (8) Any additional improvement required for compliance with State law to serve the handicapped parking space, such as an all-weather surface path leading from parking space to the church;
- (9) Directional signage and/or painted arrows for traffic flow; and
- (10) Prior to construction of site plan "Future Parking" on previous lot O-46, a detailed Drainage Plan prepared with professional assistance will need to be provided to the satisfaction of the Soil and Water Conservation District Office along with a bona fide Site Plan to meet Section 509 of the Zoning Ordinance and to mitigate adverse impacts to adjacent properties. At that time, the Applicant will also delineate the actual types and locations of shrubs along the boundaries of the "Future Parking" site, other

## CONDITIONAL USE PERMIT No. CUP-17-03 Page 3 of 4

landscaping of the parking lot and a "typical" parking space as to length, width, wheel stop, etc., in compliance with Article XIX Parking Lot Standards.

(11) Applicant shall provide approval of project by the Holiday Island Property Owner's Association or other governing body such as the Architectural Control Committee.

If any of the conditions affixed hereto or any part thereof shall be held invalid or void, then this permit shall be void and of no effect.

IN WITNESS WHEREOF, Perquimans County has caused this permit to be issued in its name, and the undersigned, being all the authorized applicants, agents, representatives, or property owners of the property above described, do hereby accept this Conditional Use Permit, together with all its conditions, as binding on them and their successors in interest.

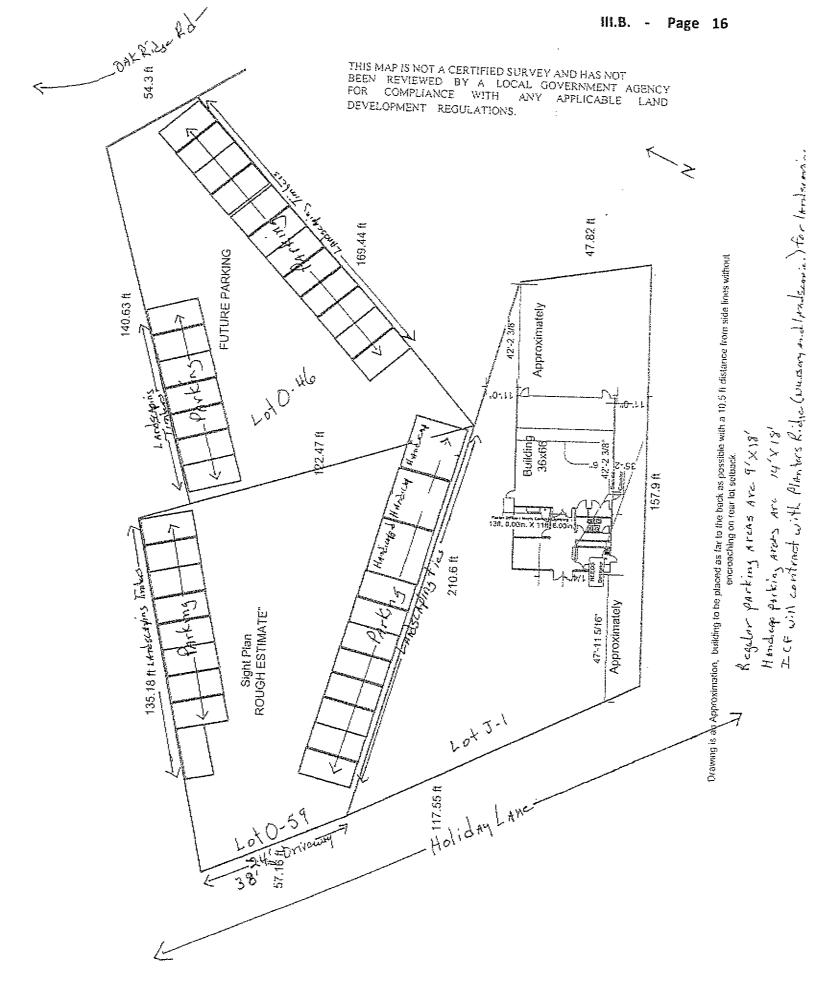
T. Kyle Jones, Chair, Board of Commissioners	Date	X.
Attest:	ilija Grava	500 1000 1000 1000 1000 1000 1000 1000
Mary P. Hunnicutt, Clerk to the Board	Date	(Seal)
I, (We), a	uthorized Applicar	of the above identified
property, do hereby acknowledge receipt of this (further acknowledge that no work may be done puall of its conditions and requirements and that this successors in interest.	irsuant to this near	ut except in accordance with
Authorized Applicant(s)	Date	
The State of North Carolina Perquimans County  I. a Notar	v Public in and fo	r the soid State and Country
do hereby certify that	y i done in and to	r the said State and County, personally
appeared before me this day and acknowledged the	e due execution of	the forgoing instrument.
WITNESS my hand and notarial seal, this the	day of	, 20
My Commission expires:	N	otary Public
(Not valid until fully executed and recorded)		

## CONDITIONAL USE PERMIT No. CUP-17-03 Page 4 of 4

Insert Here Site Plan(s) no larger than 8.5" X 14" which bear(s) the following statement:

"THIS MAP IS NOT A CERTIFIED SURVEY AND HAS NOT BEEN REVIEWED BY A LOCAL GOVERNMENT AGENCY FOR COMPLIANCE WITH ANY APPLICABLE LAND DEVELOPMENT REGULATIONS."



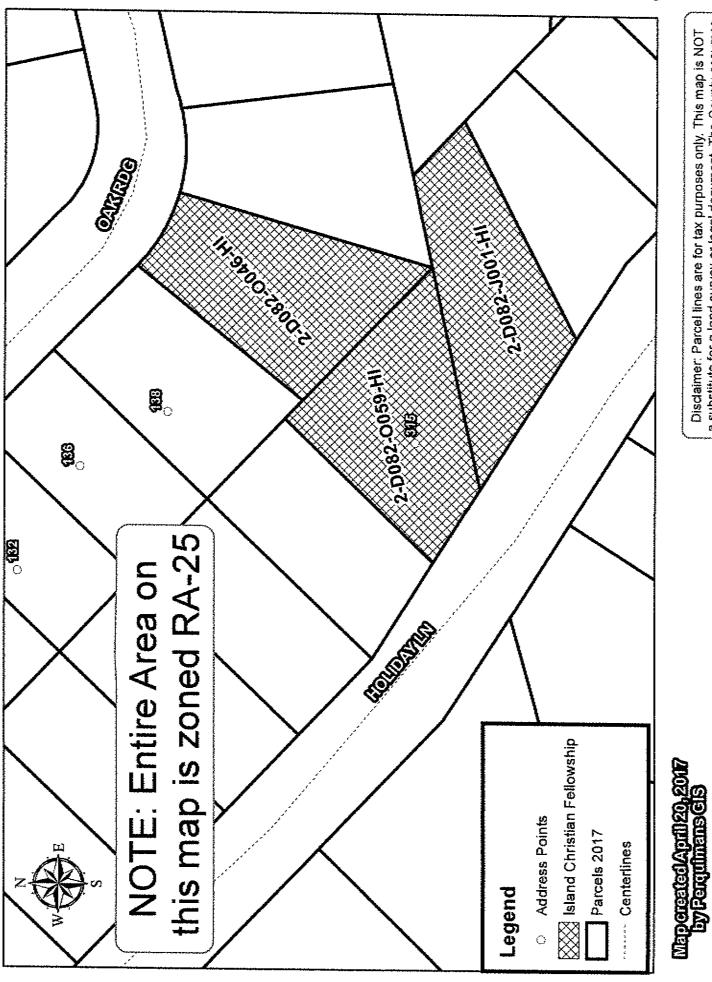


## Do NOT record this page

End of Proposed Conditional Use Permit CUP-17-03 to be recorded by Island Christian Fellowship

to construct a church at 315 Holiday Ln in Holiday Island subdivision

Do NOT record this page



Disclaimer: Parcel lines are for tax purposes only. This map is NOT a substitute for a land survey or legal document. The County assumes no legal responsibility for the information contained on this map.

1 in = 63 ft

- To ensure moster magniculance of regularive and other sereming methods, a cash bond equal to the initial cost of installing (¢) buffers will be required to be ledd by Pensumans County until project decommissioning
- Operational Considerations: Any access gate which affords views from an existing residence or from within the Highway Cartidor Overlay District must be kept closed and locked at any time the Solar Farm is not occupied by the operator for preventive mazintenance, repair and similar activities, etc.
- Application Requirements;
  - (a) Submit Site Plan prepared in accordance with current Site Plan Requirements of Section 509 and denoting the dimensions of the subject property, proposed solar form location, including the arrangement of solar pariets, distance from the proposed site improvements to all property lines, and focation of proposed draveway(s). No portion of the Solar Farm may encreach into the

  - The Sile Plan should also show the location of any required buffers as outlined in Sections 1803 and £804.

    Submit horizontal and vertical (elevation) to-scale drawings with dimensions. The drawings must show the location of the (E)
  - State and local stormwister permits may be required subject to Article V Site Plan and other requirements as applicable
  - If applicable, the applicant must apply to and receive from the North Carolina Department of Transportation (NCEXOT) a driveway permit, or submit documentation from NCEXOT that the existing site access is acceptable for the proposed use prior to
- (3) Apparoved Solar Components: Solar energy system components must have a UL listing and must be designed with anti-reflective
- Compliance with Building Code: Ail active solar courgy systems shall neet all requirements of the North Carolina State Building Code and shall be inspected by a Perquimans County Building Inspector.
- (5) Compliance with National Electric Code: All photovoltaic systems shall comply with the National Electrical Code, current edition.
- Decommissioning: Following a six morals period in which no electricity is generated, the remnit holder will have sec (6) months to complete decommissioning of the large scale solar energy facility. Decommissioning includes removal of solar energy facility. collumns, fences, buffert, buildings, cabling, electrical components, and any other associated facilities down to 35 inches below grad.

  A decorporationing study showing the total cost, not include estimate value, what he provided an unforted every five (31 years 2). cash bond equal to this amount will be required to be held by Perquimant County until project decommissioning.
- Transfer of Ownership:

Any solar from permitted under the rules and regulations identified in this section that is sold or transferred to another entiry is still bound to the rules and regulations as stated in this recisin, any state or federal regulations as well as any additional regulations in most during the Conditional Use Permit process, Technical Review Committee process, or the Building Permit process.

While Mr. Heath was presenting the changes, the Board discussed each item and made suggestions that Mr. Heath would take back and discuss with the Planning Board and bring the revise proposed changes to the May Work Session for Board discussion.

### ADJOURNMENT

There being no further business to discuss, the Chairman adjourned the meeting at 8:05 p.m.

T. Kyle Jones, Chairman

Clerk to the Board

## \*\*\*\*\*\*\*\*\*\*\*

REGULAR MEETING May 1, 2017

6:30 p.m. The Perquimans County Board of Commissioners met in a regular meeting on Monday, May 1, 2017, at 6:30 p.m. in the Commissioners Room located on the first floor of the Perquimans County

MEMBERS PRESENT:

Kyle Jones, Chairman

Fondeila Leigh, Vice Chair

Joseph W. Hoffler

Edward R. Muzzulin

Wallace E. Nelson

Charles Woodard

MEMBERS ABSENT:

OTHERS PRESENT:

Frank Heath, County Manager

Mary Hunnicutt, Clerk to the Board

Hackney High, County Attorney After the Chairman called the meeting to order, Commissioner Woodard gave the invocation and the Chairman led the Pledge of Allegiance.

#### **PUBLIC HEARING**

## Conditional Use Permit No. CUP-17-01 (White Family Sun Farm)

Chairman Jones opened the Public Hearing stating that the purpose of this public hearing is to receive comments to consider Conditional Use Permit No. CUP-17-01 (White Family Sun Farm), requested by Heath McLaughlin on behalf of Blue Green Energy, LLC for a 5 MW Large Scale, ground-mounted Solar Power Energy System FacRity in the 700-block of Ocean Highway South (US Hwy. 17) on property owned by White Family Company, LLC, to include Tax Parcel Nos. 3-0049-00012 and 3-0049-00013. Mr. Jones further explained the notification procedures. He discussed the difference between legislative proceedings and quasi-judicial proceeding. Mr. Jones swore in our Planning Officer, Rhonda Money, who provided a brief overview of the propose Conditional Use Permit No. CUP-17-01 and informed the Board that the request was unanimously approved by the Planning Board at their meeting on April 11, 2017. After her overview, Chairman Jones explained that the following bload at their massage or room to the proceeding: Weyerhaeuser Company, Broughton Dail, Lewis Perry Bond, Kay Dail Whitley, Alice W. Simons, HMM Family Farm, LLC, and White Family Company, LLC. Chairman Jones then asked if either of these parties were represented by counsel. Kay Dail Whitley stated that Attorney Thomas Wood was representing her. County Attorney High informed Chairman Jones that Mr. Wood had texted him stating that he was on the way. Mr. High asked to privately speak to petitioners' attorney, Mark Finkelstein. Broughton Dail would be representing himself. Clay White stated that he would like to speak and Mr. Finkelstein said that Mr. White was part of the landowners' witnesses. After talking with petitioners' attorney, Mr. High stated that, in fairness of opposing attorney, to wait for him to arrive. Mr. Jones asked Mr. Finkeistein to have his witnesses to stand to be swom in. While waiting on Mr. Wood, Mr. Finkelstein distributed an Exhibit to the Board for use during the proceedings. Mr. Finkelstein showed the exhibit to Mr. McLaughlin, Applicant for this project. Mr. Finkelstein called his first witness,

Mr. Keith McLaughlin, Managing Member of Blue Green Energy, LLC. Mr. Finkelstein asked Mr. McLaughlin to explain his education and experience and give a presentation on the proposed project. During his presentation, Mr. McLaughlin asked Clay White, representative of the White Family, to provide a history in the White family. After Mr. White's comments, Mr. McLaughlin continued with his presentation. Mr. McLaughlin ended his presentation with how this project meets the requirements for these basic four findings:

- That the use will not materially endanger the public health or safety, if located according to the plan submitted and approved;
- That the use mosts all required conditions and specifications;
- Inst the use meets are required conductors and spectroscation.

  That the use will not substantiably injure the value of adjoining or abutting property, or that the use is a public necessity; and That the location and character of the use, if developed according to the plant as submitted and approved, will be in harmony with the area in which it is to be located and in general conformity with the Perquirmans County Land Use Plan.

Chairman Jones asked Mr. Wood, attorney for opposition, if he would like to cross-examine Mr. McLaughlin. He did. During the cross-examination, County Manager Heath clarified what the tax abatement covered. Mr. Jones then asked Broughton Dail if he had any questions for Mr. McLaughlin. He had none. Chairman Jones opened the facor for questions from the Board. The Board asked the following information:

- > Commissioner Hoffler: Mr. Hoffler asked who will use the energy locally. Mr. McLaughtin answered the question and said that it basically would depend on the demand for the energy.
- Commissioner Woodard: Mr. Woodard asked who would buy the electricity from this particular solar farm. Mr. McLaughlin said that they would sell it to Daminico Power. Mr. Woodard also asked where the funds earne from to build the solar farm. Mr. McLaughlin said that it came from independent financial entities that specialize in some farms. Mr. Wooderd further asked if this solar farm would pay for itself. Mr. Med aughlin said that it would eventually.

Chairman Jones asked if there were any further questions for Mr. McLaughlin or Mr. Whita. There being none, Chairman Jones asked County Attorney High if it would be appropriate for them to pause the Quasi-Judicial Hearing in order for the scheduled appointments and other business to be conducted. County Attorney High said that it would be akay. Therefore, Chairman Jones proceeded with the rest of tonight's meeting.

#### **AGENDA**

On motion made by Edward R. Muzzulin, seconded by Fondella A. Leigh, the Board unanimously approved the Agenda as amended.

### CONSENT AGENDA

The following items were considered to be routine and were unanimously approved on motion made by Edward R. Muzzulin, seconded by Fondella A. Leigh.

- 1. Approval of Minutes: April 3, 2017 Regular Meeting, April 10 & 11, 2017 Departmental Budget Presentations, April 17, 2817 Joint Work Session with the Board of Education & the Regular Work Session.
- 2. Personnel Matter;

Employee		<del></del>				
Name	Employee	Action	Grade/	New	Effective	
Rober Trueblood	Job Title	Required	Step	Salary	Date	
Ston Marit I.	Macintenance Supervisor	Appointment	62/8	\$37.076	5050012	

Step/Ment Increases:

	Employee					
	Game	£æpløyee	Grade	New	Effective	7
		Job Title	/Step	Salary		ı
	Janet Stallings	Administrative Assistant			Date	┛
	Beverly Gregory		61/6	\$30,010	5/1/2017	ı
_ '	·	Tax Clerk	58/16	\$33,566	5/1/2017	1

Budget Amendments:

#### BUDGET AMENDMENT NO. 19 GENERAL FUNDS

	OCHOLDEN PORTS		
CODE NUMBER	DESCRIPTION OF CODE		DUNT
16-348-600	State Grants - Social Services	INCREASE	DECREASE
10-610-454 EXPLANATION: To business	Child Day Care		251 251
alan Cinneities II	actual Daycare Funds to be received in FY 2016-	7 as approved by the St	ate.

Salary Classification Revision: After reviewing the current Salary Classifications, it was noted that the Sergeant's position was omitted from the schedule. Amend the Salary Classifications as follows:

POSITION	GRAD		
County Manager	83		
Secretary/Clerk to the Board/Personnel Officer	65		
rinance Utticer	77		
Supervisor - Board of Elections	64		
Telecomnaurications:	<del></del>		
Telecommunicator - Chief	- 54		
Telegerniauricator - Certified	- 52		
Telecomisurientos			
Planner	72		
Energency Managensent Coordinator	67		
Energeacy Medical Services:	97		
Captain	····		
EMT-D	68		
EMT-I	6		
Building Enspector:			
Chief	<del></del>		
Assislard	71		
Code Enforcement Officer/Safety Officer	67		
Administrative Assistant	61		
Recreation Department:	61		
Recreation Director	<u></u>		
Athletic Program Supervisor	70		
Administrative Assistant	64		
Senior Citizens:	58		
Senior Citizens Coordinator	<del></del>		
Secretary - Senior Citizens	63		
Register of Deeds:	- 60		
Register of Decds			
Assistant Register of Deeds	70		
Deputy Register of Deeds	- 60		
Siseraff's Department:	58		
Sheriff			
Deputy - Investigator	75		
	68		

POSITION	GRADE
Deputy - Sergeant Depusy	4 67
Deputy - Uncertified	65
Animal Control	64
	62
Animai Control Assistara	58
Bailiff	1 54
Administrative Assistant	60
Tax Department:	
Tax Administrated/Special Projects Coordinator	75
Assistant Fax Administrator	. 66
Fax Clerk f	58
Tax Clerk II	
Tax & Finance Specialist	
Маррия	59
Water Department:	68
Water Supervisor	·
Water Treatment Plant Superinterstent	68
Water Plant Operator	6B
Backhoe Operator	64
Water Technicism	65
Water Technician at	5.8
Water Technician [1]	60
Billing/Collection Clark	68
Buildings & Grounds:	61
Maintenance Sepervisor	
Housekeepers	62
All other Secretaries with the County	54
Social Services Staff are According to State Grades	57
Director	
Income Maintenance	76
Caseworker []	
Caseworker III	63
GIACANICKEL III	65
Superviser	63
	67
Accounting Technicism (V) Office Assistant (II)	63
	57
Public Information Assistant IV	59
Social Worker SI	66
Social Worker [I]	68
Social Worker/FA&T	70
Human Services Coordinator	68
Human Resources Placement	63
Social Worker Supervisor III	72

 No-Wake Zone - Portlon of Yeopim Creek at Heritage Shores North Subdivision: In October, 2016, the Board adopted a resolution requesting a No Wake Zone for a portion of Yeopan Creek at Heritage Snores Subdivision. The Wake Zone has been approved. This is for information purposes only.

7. Enclosure: The following Board approximent/resignations were approved by the Board:

 NAME	BOARD	ACTION	TERM	EFFECTIVE DATE					
Charic Lacelield	COA Board of Trestees	Resignation							
Kyle iones	Social Services Board	Resignation	22 22 22 23	06/30/2017					
Charles Weodard	Social Services Board (complete Kyle Jones' term)			93/93/2017					
	The programment of the house teaching	Appointment	2 wrs.	05002/2017					

- 8. Resolution/Proclamations: The following Resolution and Proclamations were unanimously approved by the Board:
  - Proclamation Older American Month 2017: At the request of Area Agency on Aging, the Board adopted the following Proclamation proclaiming May, 2017 as Older Americans Month:

#### Older Americans Month 2017 A Preciamation

Whereas, Perquimans County includes older Americans who righly contribute to our community, and

Whereas, we acknowledge that what it means "to age" has changed—for the better.

Whereas, Perquimans County is committed to supporting older adults as they take charge of their health, explore new opportunities and activities, and focus on independence, and

Whereas, Perquimans County can provide opportunities to ensich the lives of individuals of all ages by:

- involving elder adults in the redefinition of aging in our community,
- premeting home- and consmunity-based services that support independent living;
- cacouraging older adults to speak up for theraselves and others; and
- providing opportunities for older adults to share their experiences.

NOW, THEREFORE, BE IT RESOLVED that the Pergaintans County Board of Commissioners do livrely proclaim May 2017 to be Older Americans Month. We tage every resident to take time during this month to acknowledge older adults and the people who serve them as influential and vital parts of our community.

ADOPTED the 1<sup>rt</sup> day of May, 2017.

7.16   1
7. Kyle Jones, Cheirman
Perquinsues County Board of Commissioners

#### ATTESTED:

Mary P. Hunnicum, Clerk to the Board Perquimans County Board of Commissioners

Proclamation - Vulnerable Adult & Elder Abuse Awareness Months: At the request of Area Agency on Aging, the Board adopted the following Proclamation proclaming Mother's Day through Father's Day as Vulnerable Adult & Elder Abuse Awareness Months:

#### **VULNERABLE ADULT AND ELDER ABUSE** AWARENESS MONTHS 2017

#### A PROCLAMATION

WHEREAS, North Carolina joins the world in recognizing World Elder Abuse Awareness Day every June 15th; and

WHEREAS, protecting North Carolina's vulnerable and older adults is a community responsibility and all citizens are charged under State law to report suspected abuse, neglect or exploitation to their local County Department of Social Services; and

WHEREAS, North Carolina's vulnerable and older adults of all social, economic, racial and estatic backgrounds may be targets of abuse, neglect or explaination which can occur in families, long-term care settings and communities; and

WHEREAS, in state fiscal year 2016 there were 25,980 reports of abuse, neglect or exploitation of vulnerable and older adults were made to Nosth Carolina's 100 County Departments of Social Services, and

WHEREAS, national and international research shows that abuse, neglect and exploitation of vulnerable and older adults is

WHEREAS, the State of North Carolina enacted the nation's first elder abuse law and recognizes the need for a comprehensive system of protection for vulnerable and older adults; and

WHEREAS, Mother's and Fulber's Days are national holidays intended to hanor, respect, and promote the dignity and well-

NOW THEREFORE BE IT RESOLVED, that the Perquimans County Board of Commissioners do hereby proclaim MOTHERS DAY 10 FATHERS DAY 2017 as "VULNERABLE ADULT AND ELDER ABUSE AWARENESS MONTHS" in and commend its observance to the Perquimans County citizens.

Adopted this the 1" day of May, 2017.

Perquimans County Board of Controssioners

T. Kyle Jones, Chairman

SEAL

**ልተ፣ፍናተ**-

Mary P. Hungicult, Clerk to the Board

Resolution - Supporting Sales Tax Refund/Exemption for Public Schools: Board adopted the following Resolution supporting Sales Tax Refund/Exemption for Public Schools

#### Perquimans County Board of Commissioners Resolution Supporting Sales Tax Refund/Exemption for Public Schools

WHEREAS, from 1998 until 2005, local boards of education were able to provide additional educational expectualities with savings from State and inical scies and use tax refunds; and

WHEREAS, a 2005 budget provision revoked LEA sales and use tax refund authority and extempted to supplant the estimated \$33.3 million in loss revenues by statisticing a quarterly transfer of revenue to the State Public School Fund; and

WHEREAS, during the 2006 tegistative session, the General Assembly reinstated local school boards' authority to apply for the focal sales tax rotund, but declined to do likewise with regards to the State sales tax refund, and

WHEREAS, today school districts remain one of the few public entities that cannot apply for a State sales tax refund at a cost the General Associabily's Fiscal Research Division has estimated to exceed \$40 million a year, and

WHEREAS, many other entities, including cities, counties, public universities, charter schools, private schools, and other nonprofits, can apply for a State sales tax refund or exemption; and

WHEREAS, no enaity in recent history, other than public schools, has lost the ability apply for a State sales tax refund or

WHEREAS, even after a comprehensive tax reform, local boards are still excluded and are rightly troubled at being excluded from the group of entities eligible for a State sales tax refund; and

WHEREAS, one of the most problematic aspects of school districts' inability to apply for a State sales tax refund is that no adicmative revenue options are available to supplicat the lost fends; and

WHEREAS, county governments are already appropriating almost \$2.7 billion per year for public school operating costs and bearing the psimary burden for an estimated \$8.2 billion in school facility needs; and

WHEREAS, inability to apply for a State sales tax refund is costly for districts that are huilding or renovaling schools; and

WHEREAS, a 2009 report from the General Assembly's Joint Education Oversight Committee found that without authority to apply for a State soles tax refund many school districts are resorting to a bordensome, wasteful, and highly inefficient exercise of transferring title to their buildings to the county during the construction phase so that the county can apply for the sales tax refund on the school district's behalf; and

WHEREAS, the Committee found that "there are reports of significant costs related to these property transfers, and that the ability to engage in such passiers varies depending on the relationship between the school board and county commissioners,"

WHEREAS, districts that carenet transfer their capital costs, meanwhile, have delayed necessary tenovations longer than they otherwise would because of the added costs; and

WHEREAS, the end result has been a user loss to public schools statewide, with negative repercussions on classroom operations and the delivery of quality educational services across the state.

NOW, THEREFORE BE IT RESOLVED that the Perquimans County Board of Commissioners does request that public schools be treated equally as other entities. If North Carolina's tax code is going to continue to allow numerous entities, including other governmental entities, to not pay sales tay, then the Perquirmans County Beard of Commissioners does request that local boards of education either be granted a sales tax exemption or have their sales tax refund reinstated.

Adopted this 1° day of May, 2017

T. Kyle Junes, Chairman Perquimans County Board of Commissioners

SEAS.

Clerk to the Board

## ALICE COROMOSKI, HOLIDAY ISLAND

Ms. Coromoski of Holiday Island presented the Board with a petition signed by residents in Hotiday Island to allow Golf Carts in their community. Commissioner Hoffler asked how many golf carts are in their community. Ms. Coromoski said about 100. Chairman Jones stated that, as the Board remembers, they have just addressed Snug Harbor's request to allow golf carts in their community. He further stated that the appetite was not there enough to allow this Board to pass any change in our current Ordinance. This may be discussed further at a Work Session if the appetite is there.

## BUDDY LAWRENCE, ALBEMARLE PLANTATION

Mr. Lawrence explained that Albemarle Plantation is again planning a July 1st fireworks show at the Plantation and is coming before the Board for approval. He has talked to chief of Bethel Fire Department and they are on board to assist with the fireworks show. He said that the same company, Pyrotechnics Contract, will be handling the fireworks. On motion made by Edward R. Muzzulin,

seconded by Charles Woodard, the Board unanimously approved the July 1st Fireworks at Albemarle Plantation.

## ASHLEY STOOP, ALBEMARLE REGIONAL HEALTH SERVICES

Prior to her speaking, Commissioner Nelson provided some background as to what Ms. Stoop was going to present. He further stated that there are some opportunities that can be addressed during the Budget process to see how we can improve the health in our community. Ms. Stoop of Albernarie Regional Health Services presented a PowerPoint presentation that gave an overview of the recent Health Assessment that was taken for Perquimans County. Commissioner Nelson thanked her for preparing this presentation.

## BILL JENNINGS, TAX ADMINISTRATOR

Mr. Jennings presented his monthly report.

## SUSAN CHANEY, SOCIAL SERVICES DIRECTOR

Ms. Chaney presented her monthly report, notified the Board of the upcoming Foster Parent Class, and welcomed Charles Woodard to the Social Services Board to replace Kyle Jones.

## JILL COHEN, PERQUIMANS COUNTY SCHOOLS

Ms. Cohen explained the program and presented a certificate to County Manager Heath designating Perquimans County as a Work Ready Community.

## COMMISSIONER'S CONCERNS/COMMITTEE REPORTS

There being none, Chairman Jones moved onto the old business.

#### UPDATES FROM COUNTY MANAGER

County Manager Health presented the following updates:

- Jack the Dog. Mr. Heath explained again why he was showing a picture of Jack the Dog who was adapted from our Tri-County Animal Shelter. Every time Jack's picture is shown at a Commissioners' meeting, the Tri-County Animal Shelter would secrive \$200 from Jack's owner. These funds will be used to expand the Tri-County Shelter facility.
- Library Project: Mr. Reach explained that the roof will be done this week, interior HVAC work is about completed, and bricking will soon begin. The project is still on schedule for late August completion.
- Ferguinnes County Marine Industrial Park Boat Ramp Project. Mr. Healb explained that the Board Ramp has been poured it is quite an impressive piece of construction. It is on schedule for completion the end of this month including the paving of the parking lots.

## BOARD APPOINTMENTS: NURSING HOME ADVISORY COMMITTEE

We still have ло one to appoint so the matter was tabled until next month.

## LOCAL LIBRARY BOARD APPOINTMENTS

County Manager Heath informed the Board that there are three members on the Local Library Board whose terms are due to expire on June 30, 2017. Of the three, two are agreeing to serve another term. We have received two applications to fill this vacancy. Therefore, the Board will need to consider the following reappointments and an appointment to replace Bob Bastek. The individuals who have applied to replace him are Rhonda Money and Jennifer Poppert. On motion made by Wallace E. Nelson, seconded by Joseph W. Hoffier, the following Local Library Board reappointments and appointment were

NAME Desia Mathews	BOARD	ACTION	TERM	EFFECTIVE DATE				
	Local Library Board	Reappointment	4 yrs.	07/01/2017				
Rhonda Morsey	Local Library Board  Local Library Board	Reappointment	4 yrs.	07/01/2017				
	COCAR CHOISEY BORING	Арроіяннец	4 313.	07/01/2017				

## RESOLUTION: SUPPORTING THE DISPOSAL OF ELECTRONICS IN LANDFILLS

County Manager Heath explained that Albemarle Regional Health Services has requested that the Counties would consider adopting this resolution that supports the disposal of electronics in landfills. Mr. Heath further explained that disposal of electronics in landfills have become quite expensive since we have to contract out collection of these items. If the device is intact, we cannot dispose of it in the landfill. On motion made by Wallace E. Nelson, seconded by Charles Woodard, the Board adopted the following Resolution:

#### RESOLUTION SUPPORTING THE DISPOSAL OF ELECTRONICS IN LANDFILLS

WHEREAS, the large increase of the disposal of electronics and no funding from the State of North Carolina has become a financial burden on Perquimans County; and

WHEREAS, because of the laws as set out in the North Carolina General Statutes, electronics connot be disposed of in the landful by counties; and

WHEREAS, Pergainmans Country has to contract with an electronic specialty company to remove the products from the country, causing a substantial cost to Perquintans Country, and

WHEREAS, North Carolina General Statute 130A-309.130 through 130A-309.141 ("Discarded Computer Equipment and Television Management") establishes an electronics recycling program for the State of North Carolina with shared responsibility between computer manufacturers, television manufacturers, retailers, total and state government, and consumers. The goal of the pragram is to foster a statewide recycling infrastructure for these materials. In conjunction with this program, the law bans televisions, computers, manifers, printers, scanners and consquer peripherals such as keyboards and mice from disposal in landfills; and

NOW THEREFORE BE IT RESOLVED, that the Perquimans County Board of Commissioners supports the Solid Waste section reviewing and rewriting the law above permitting the disposal of electronics in landfills, provided the landfill meets the requirements supported by the Solid Waste section and has no environmental or public health impacts.

A A A A A A A A A A A A A A A A A A A	-
BE IT FURTHER KNOWN AND RESOLVED, that the Perquimans County Commissioners voted of the above information with further action being taken by the North Carolina Solid Waste section to resolve this concern.	in suppor
ADOPTED this day of 2017.	
7.17.1	

Attest:

Clark to the Board

## COA BOARD OF TRUSTEES APPOINTMENT

As mentioned under Consent Agenda, Charlie Lacefield has resigned from the COA Board of Trustees so the Board will need to appoint a replacement for him. Chairman Jones asked what the Board's pleasure was. Commissioner Neison stated that he feets that the Board really needed to take time to discuss this appointment and that, if you look at the surrounding counties, you will see that a commissioner sits on the Board of Trustees. On motion made by Wallace E. Nelson, seconded by Charles Woodard, the Board tabled the matter until next month.

## CONTINUATION OF QUASI-JUDICIAL HEARING FOR CUP-17-01

With the completion of the other Agenda Items, Chairman Jones reopened the Quasi-Judicial Hearing for Conditional Use Permit No. CUP-17-01.

Mark Finkelstein called his next witness, Tommy Cleveland, Solar VP Engineer with Advanced Energy Corporation. Mr. Finkelstein asked Mr. Cleveland to introduce himself and asked him to give his education and experience background that would qualify him as an expert witness in this Solar Farm Conditional Use Permit. Mr. Finkelstein tendered Mr. Cleveland as an expert witness in solar engineering, solar farm safety, and solar power. Chairman Jones asked Mr. Wood if he had any questions or problems with qualifying him as an expert witness in these fields. Mr. Wood had no objections. Mr. Finkelstein began his examination of Mr. Cleveland by asking which of these four 903 findings would he be addressing tonight:

- (a) That the use will not materially endanger the public health or safety, if located according to the plan submitted and approved;

- (a) That the use will not substantially injure the value of adjoining or abatting property, or that the use is a public necessity, and (d) That the location and character of the use, if developed according to the plan as submitted and approved, will be in harmony with the area in which it is to be located and in general conformity with the Perquimans County Land Use Plan.

Mr. Cleveland will be addressing be item (a). After asking several questions, Mr. Cleveland concluded that this use will meet all the requirements with regard to item (a). Mr. Wood cross-examined Mr. Cleveland. Chairman Jones asked Mr. Dail if he had any questions. He did not. Mr. Jones asked if there were any questions from the Board. The following question was asked:

> Commissioner Woodard: Mr. Woodard stated that we are in an area that has tornadoes and hurricanes. What would happen if one of these events hits our area and the solar panels get blown around the county, who will pick them up and recycle them? Mr. Cleveland said that he did not thick it would be affected by the hurricane but a lornade would be a different situation. Mr. Cleveland further stated that he had not heard of anything like that has accurred, but he did not think it would be dangerous to

Mr. Finkeistein asked to redirect with a question about recycling. Mr. Cleveland responded to his questions. Mr. Jones asked if there was any recross from Mr. Wood or Mr. Dail. Mr. Wood asked a question. Mr. Dail had no

There being no further questions for Mr. Cleveland, Mr. Finkelstein called his next witness, Keith Hardt, Chief Executive Officer of Pungo Engineering Services, PLLC. Mr. Finkelstein asked Mr. Hardt to introduce himself and asked him to give his education and experience background that would qualify him as an expert witness in this Solar Farm Conditional Use Permit. Mr. Finkelstein tendered Mr. Hardt as an expert witness in solar engineering, local government issues, and solar power. Chairman Jones asked Mr. Wood if he had any questions or problems with qualifying him as an expert witness in these fields. Mr. Wood asked which of these findings Mr. Hardt would be

- (a) That the use will not materially endanger the public health or safety, if located according to the plan submitted and approved;
- (b) Tant the use meets all required conditions and specifications;
- That the use will not substantially injure the value of adjoining or abutting property, or that the use is a public necessity; and
- (d) That the location and character of the use, if developed according to the plan as submitted and approved, will be in harmony with the area in which it is to be located and in general conformity with the Perquimans County Land Use Pian.

Mr. Finkelstein said that it would be (a) and (b). Mr. Dall had no problem. Mr. Finkelstein began his examination of Mr. Hardt. After answering several questions, Mr. Hardt concluded that this use would not endanger public health or safety and met all the required conditions and specifications. Chairman Jones asked if Mr. Wood had any questions for Mr. Hardt. Mr. Wood cross-examined Mr. Hardt. Upon the completion of Mr. Wood's crossexamination, Chairman Jones asked Mr. Dail and the Board if they had any questions. There being none, Mr. Finkelstein called his next witness Christ Sandifer, PE, an independent consultant for solar farms and asked Mr. Sandifer to introduce himself and asked him to give his education and experience background that would qualify him as an expert witness in this Solar Farm Conditional Use Permit. Mr. Finkelstein tendered Mr. Sandifer as an expert witness in solar engineering, solar regulatory compliance, and solar power. Chairman Jones asked Mr. Wood if he had any questions or problems with qualifying him as an expert witness in these fields. Mr. Wood asked which of these findings Mr. Sandifer would be addressing.

- (a) That the use will not moterially endanger the public health or safety, if located according to the plan submitted and approved;
- (b) That like use meets all required conditions and specifications;
- (c) That the use will not substantially injuse the value of adjoining or abusting property, or that the use is a public necessity; and (d) That the location and character of the use, if developed according to the plan as submitted and approved, will be in harmony with the area in which it is to be located and in general conformity with the Perquimans County Land Use Pizo.

Mr. Finkelstein said that it would be (a), (b), and (d). Mr. Dail had no problem. Mr. Finkelstein began his examination of Mr. Sandifer. After answering several questions, Mr. Sandifer concluded that this project would not endanger public health or safety, met all the required conditions and specifications, it is a public necessity, and will be in harmony with the surrounding area. Chairman Jones asked if Mr. Wood had any questions for Mr. Sandifer. Mr. Wood cross-examined Mr. Sandifer. Upon the completion of Mr. Wood's cross-examination, Chairman Jones asked Mr. Dail and the Board if they had any questions. There were none. Mr. Finkelstein asked to redirect regarding harmony. He asked Mr. Sandifer, "Would the fact that a particular use is in fact one of the approved uses for a particular zoning area, fike solar farms, being explicitly approved by this Board as an appropriate use for RA property be some indication of harmony to you?" Mr. Sandifer said that it would be in Nash County. Mr. Finkelstein properly as some reaccount of manifold to your will be seen and the whole of an expert in Land Use for a particular county approved a particular use unanimously indicate harmony to you? Mr. Sandifer said that it would. Mr. Finkelstein asked, "Would the fact that a facility that is smaller in acreage and further back from any road than another approved solar farm make you think that a solar farm in that adjacent area might be in harmony with that area." Mr. Sandifer said that it certainly would not be in less harmony. That concluded Mr. Finkelstein's redirect of Mr. Sandifer. Mr. Wood objected to the entry of that redirect testimony in that Mr. Sandifer is testifying for himself and that under redirect we had testimony that came in that was not included in examination of Mr. Sandifer. chairman Jones asked to elaborate on that objection. Mr. Wood referred to a solar farm being unanimously approved by the Planning Board showing harmony. That was not under direct examination nor under cross-examination of the witness. Chairman Jones deferred to County Attorney High. Mr. High explained that the Board tries to go by evidentiary standards during quasi-judicial hearings, but sometimes we do not always go strictly by

rules of evidence. He continued by saying that one rule of evidence is that redirect is limited to something that was brought up during examination and cross-examination that needed clarification. Chairman Jones began to say that he was going to sustain the objection per information County Attorney High presented. Mr. Finkelstein asked to be heard. He said that the only reason he raised that question during redirect was because the issue of harmony was raised in cross-examination. He continued to say that he was only rebutting any concern that this body had that would in any way weaken this particular witness' testimony on the issue of harmony. That was why he felt it to be relevant to the redirect. He further stated that he would be happy if Mr. Wood would like to proceed with a re-cross examination. Chairman Jones and County Attorney High took a moment to confer with each other. After their conference, Chairman Jones sustained the objection and asked that the redirect be stricken from the record. Chairman Jones asked if there were any further questions from Mr. Dail or the Board. The following questions were

> Commissioner Wondard: Mr. Woodard asked if Mr. Sandifer lived in Nash County. Mr. Sandifer replied that he did. He further asked Mr. Sandrifer if his solar farms were in Nash County. Mr. Sandrifer said that they do have solar farms in Nash County but his sokar farms are located in Lee County. He further stated that he did not own the solar farm but is leasing the property which is sianidar to the situation here.

Chairman Jones asked if there were any other questions. There being none, Mr. Finkelstein called his next witness Thomas Hester, MAI, owner of Hester & Company - an appraisal firm and asked Mr. Hester to introduce himself and asked him to give his education and experience background that would qualify him as an expert witness in this Solar Farm Conditional Use Permit. Mr. Finkelstein tendered Mr. Hester as an expert witness in appraisal, property values, and effects of land use on property values. Chairman Jones asked Mr. Wood if he had any questions or problems with qualifying him as an expert witness in these fields. Mr. Dail had no problems. Mr. Finkelstein stated that Mr. Hester would be testifying on finding (c):

- (a) That the use will not materially endunger the public health or safety, if located according to the plan submitted and approved;
- (a) That the use meets all required conditions and specifications;
- (c) That the use will not substantially injure the value of adjoining or abutting property, or that the use is a public necessity, and
- (d) Tast the location and character of the use, if developed according to the plan as submitted and appraised, will be in humany with the area in which it is to be located and in general conformity with the Perquinsans County Land Use Plan.

Mr. Finkelstein began his examination of Mr. Hester. After answering several questions, Mr. Hester concluded that this project would not substantially injure the value of adjoining or abutting property. Chairman Jones asked if Mr. Wood had any questions for Mr. Hester. Mr. Wood cross-examined Mr. Hester. Upon the completion of Mr. Wood's cross-examination, Chairman Jones asked Mr. Dail and the Board if they had any questions. The following questions were asked:

- County Manager Heath: Mr. Heath stated that Porquintana County has slicee solar farms in operation in Perquinana County. Did he do a proximity analysis on those farms or took a look at some of the sales data, if any. Mr. Hester said that he did look at those but did not find any data to use. Mr. Health further stated that Mr. Hester mentioned two solar farms in perticular during his testimenty, Seima and Goldsboro. Did you find enough data from the Selma farra to be statistically significant? Mr. Hester said that there was only one sale in that area. From a statistical standpoint, that was not very beneficial. He further stated that the Goldsboro property is a bester case because there were at least 20 cases and they were fairly uniform. Mr. Heath asked that on a usual appraisal, does he usually aim for three variables. Mr. Hester said he tries for five but three would be the minimum. Mr. secure equipment, over the small real state of the ground was in Goldsboro, was it visible from the sales you looked at? Mr. Hester said that they were partially visible from the nearest development.
- Chairman Junes: What is the closest approved solar farm to this proposed solar farm. Mr. Bester said that he believed it would
- Commissioner Nelson: Mr. Nelson said that, after reviewing his Affidava, he asked a question about the Selma solar farm. He recognizes that the small sample size of the Selma project is not statistically sound but he felt it was interesting that in properties in close proximity of the solar farm actually sold higher per square foot than the property further out. Mr. Neisen's question is that is it a fair judgment to look at that statement in your Affidavic. He wanted Mr. Hester's opinion on how to review that statement. Mr. Hester explained how he interpreted that information.
- Chairman Jones: How close is this project to the project that this body has approved for Mr. McLaughlin? Mr. Pinkelstein and Mr. McLaughlin said that Mr. Hester would not know this information. Mr. Jooes withdrew his question
- Commissioner Woodard: Mr. Woodard asked Mr. Hester if the solar farms that he has looked at had complete screening or partial screening. Mr. Hester said that most of the ones that you see that he looked at were very close to no screening. The newer the project the more acreering they have. Mr. Woodard asked if Mr. Hester would know the reason for that. Mr. Hester said that it would be up to the decision of the Board approving it.

There being no further questions for Mr. Hester, Mr. Finkelstein called his next witness Chad Sary, Senior Planner for Stewart, Inc., a Land Planning, Design & Engineering Firm. Mr. Finkelstein asked Mr. Sary to introduce himself and asked him to give his education and experience background that would qualify him as an expert witness in this Solar Farm Conditional Use Permit. Mr. Finkelstein tendered Mr. Hester as an expert witness in land use, land use regulations, and land use planning. Chairman Jones asked Mr. Wood if he had any questions or problems with qualifying him as an expert witness in these fields. Mr. Wood nor Mr. Dail had any problems. Mr. Finkelstein stated that Mr. Sary would be testifying on findings (b) and (d):

- (a) That the use will not materially endanger the public health or safety, if boosted according to the plan submitted and approved;
- (c) That the use meets all required conditions and specifications;
  (c) That the use will not substantially injure the value of adjoining or abutting property, or that the use is a public necessity; and
- (d) That the location and character of the use, if developed according to the plan as submitted and approved, will be in harmony with the area in which it is to be located and in general conformity with the Perquinnans County Land Use Plan.

After asking several questions, Mr. Sary concluded that this use will meet all the requirements with regard to Item (a) and would be in harmony with the area in which it is to be located. Mr. Wood had no cross-exemination of Mr. Sary. Chairman Jones asked Mr. Dail if he had any questions. He did not. Mr. Jones asked if there were any questions from the Board. There being no further questions, Mr. Finkelstein rested his case.

Chairman Jones asked if Mr. Wood had any witnesses. Mr. Wood said that he would be calling Kay Matthews (Kay Whitley in the Tax Office), Edgar Robinson, Dr. Heiniger, and Dr. Herb Echerlin. Mr. Jones asked Mr. Wood to have his witnesses to stand to be sworn in. Chairman Jones swore the witnesses in. Mr. Wood called his first wilness, Kay Matthews, owner of abutting property. After distributing a copy of her testimony, Ms. Matthews read her report to the Board. Chairman Jones asked Mr. Wood if he was going to ask Ms. Matthews any questions. Mr. Jones asked Mr. Dail if he had any questions. He then asked if there were any questions from the Board. Chairman Jones realized that he forgot to ask Mr. Finketstein if he wished to cross-examine Ms. Matthews and he said yes he would. Mr. Finkeistein cross-examined Ms. Matthews. Mr. Wood redirect. Chairman Jones asked if there were any questions or concerns. There being none, Mr. Wood called his next witness Edgar Robinson, resident along U.S. Highway 17 South. Mr. Robinson gave his testimony. Following his testimony, Mr. Wood asked Mr. Robinson a few questions. Mr. Jones asked Mr. Finkelstein to cross-examine Mr. Robinson. Following a few questions, Mr. Finkelstein asked that Mr. Robinson's testimony be stricken on two items: (a) he is not with standing in the case due to the fact that his property is over 150 feet from the side; and (b) it was hearsay testimony. Chairman Jones sustained Mr. Finkelstein's objection. Mr. Wood responded to Mr. Finkelstein's objection. Chairman Jones ruled as follows: (a) with respect to standing, Mr. Jones would overrule the objection; and (b) with respect to hearsay testimony, Mr. Jones sustained the objection. Mr. Jones asked Mr. Dail and the Board if they had any questions. There being none, Mr. Wood proceeded with his next witness.

Mr. Wood called Dr. Ron Heiniger, Professor at N.C. State University. Dr. Heiniger presented his testimony addressing three impacts of solar farms: (a) hydrology of land is affecting the land; (b) vegetation control; and (c)

affects the economy of the community. Mr. Wood asked several questions of Dr. Heiniger. Mr. Finkelstein crossexamined Dr. Heiniger. After the cross-examination, Chairman Jones asked Mr. Dail and the Board if they had any questions. Mr. Dail stated that 0x. Heiniger was able to answer a question that he has asked before. The following

- > Commissioner Nolson: Mr. Nelson asked about the requirements of herbicide use on a solar farm and the use of herbicide on row crep. How do these things differ? Dr. Heiniger said that there hasn't been much research on this with solar farms but believes that
- > Chairman James: Mr. Jones asked Mr. Wood which of the four 903 Findings did Dr. Heiniger address. Mr. Wood said that it
- Commissioner Wondard: Mr. Woodard asked if they have seen where these weeds have become resistant to these herbicides. Dr. Heiniger said that there is more research on resistant weeds to berbicides than has over been. He is sure that there will be more

Mr. Wood called Dr. Herb Echerlin, Professor Emeritus at N.C. State University. Dr. Echerlin presented his testimony via PowerPoint presentation. Mr. Wood had no questions for Dr. Echerlin. Mr. Finkelstein crossexamined Dr. Echerlin. Mr. Dail had left the proceedings. Chairman Jones asked if the Board had any questions. There being none, Mr. Wood called his final witness, Bert Eure, operator of a seed business in Perquimans County. After he gave his testimony, Mr. Finkelstein cross-examined Mr. Eure. Chairman Jones asked if there were any questions for Mr. Eure from the Board. There being none, Chairman Jones gave each attorney five minutes for closing arguments. Mr. Wood went first and Mr. Finkeistein followed.

Chairman Jones stated that the quasi-judicial hearing had been concluded, information was provided on this request, and it was time for the Board to approve or deny the request. The first step is to address each of the follováng findings in Section 903:

- (a) Wallace E. Nelson made a motion that this use will not materially endanger the public health or safety, if located according to the wanter E. reason made a moreon that has use who not measurably encounter the positive states of salety, at located according to the plan submitted and approved. The motion was seconded by Edward R. Muzzulin. Chairman Jones opened the floor up for discussion. Chairman Jones explained that the applicant's witnesses, Mr. Cleveland and Mr. Hardt, presented evidence for approval of this motion. Dr. Heiniger provided information in opposition of the motion. The motion was unanimously approved.
- (b) Foodella A. Leigh made a motion that this use meets all required conditions and specifications. The motion was seconded by Joseph W. Hoffler. Commissioner Nelson expirined that the applicant's witnesses presented evidence that the application was complete and the stipulations were met and he did not hear any evidence relusting that testimony. The motion was unanimously
- (c) To deay: Charles Woodard made a mution that the use will substantially injute the value of adjoining or abuting property, or that the use is a public necessity. The motion was seconded by Joseph W. Hoffler. Mr. Woodard said that the Board is here to protect all the residents of Perquimans County. This project will affect everyone including businesses and agriculture. It will trickle down.

  Commissioner Hoffler concurred with Commissioner Woodard. Chairman Jones ested Commissioners Woodard and Hoffler to elaborate on what evidence they used to make this motion. Commissioner Woodard said like he based this on the lestimony from Dr. Echerlin and Mr. Eure. Commissioner Nelson stated that we have an ordinance in place. Mr. Hester testified that this would not have a significant effect on abulting property values. He further stated that we need to base this on the evidence received tonight. Chairman James said that Mr. Hester, Mr. Roberson, and Dr. Eckerin testified to the third finding further discussion, the motion was unausmously denied with a vote of four (4) to two (2) with Commissioners Woodard and Hoffler voting for the motion and Commissioners Nelson, Leigh, Muzzulin, and Jones voting against the motion.
  - To approve: Edward R. Muzzutin made a motion that the use will not substantially injure the value of adjoining or abulting property, or that the use is a public necessity. The motion was seconded by Fondella A. Leight. There being no discussion, the motion was emanismously approved with a vote of four (4) to two (2) with Commissioners Nelson, Leigh, Muzzulin, and Jones voting for the motion and Commissioners Woodard and Hoffler voting against the motion.
- (d) Wallace E. Nelson made a raotion that the location and character of the use, if developed according to the plan as submitted and approved, will be in harmony with the aren in which it is to be located and in general conformity with the Perquimans County Land approved, with or in narrinoty when the area in which it is to be seemed and in general conformity with the Ferquimans County Land Vise Plan. The medion was seconded by Edward R. Muzzulin. Chairman Jones opened the floor up for discussion. Commissioner Woodard stated that he did not think that this project will be in lamonty with our vision. Commissioner Nelson stated that there was a lot of evidence presented by the applicant that was not reducted by the opposition. Commissioner Nelson stated that there evidence tonioth the final they have used this propingness. Chairman long said that the Condition Mr. Search Mr. Sear evidence tonight, he feels that they have use this requirement. Chairman Jones said that Mr. Sandifer, Mr. Sary, Mr. Hester from the applicant and Ms. Matthews, Dr. Eckerlin, and Mr. Eure addressed these issues. The evidence for the applicant was more compelling. There being no sucher comments or discussion, the motion was unanimously approved by a vote of four (4) to two (2) with Commissioners Nelson, Leigh, Muzzuiin, and Jooes voting for the motion and Commissioners Woodard and Hoffer voting

Now that the Section 903 Findings have been acted upon, Chairman Jones asked for a motion to approve or deny the Conditional Use Permit No. 17-01. Fondella A. Leigh made a motion to approve Conditional Use Permit No. CUP-17-01: to establish a 5 Megawatt Large Scale, ground-mounted Solar Energy System on a portion of current Tax Parcel No. 3-0049-00012, occupying approximately 35 acres within the +/-75-acre subject property, located to the west of 708 Ocean Highway South (US Hwy. 17 South), conditioned upon the conditions listed in the draft conditional use permit, adopting the following Section 903 Findings to support the motion:

- (a) That the use will not materially endanger the public health or safety, if located according to the plan submitted and approved;
- (5) That the use meets all required conditions and specifications;
- (c) Thus the use will not substantially injure the value of adjoining or abutting property, or that the use is a public necessity; and
- (d) That the locations and character of the use, if developed according to the plan as submitted and approved, will be in harmony with the area in which it is to be located and in general conformity with the Perquimans County Land Use Piza.

The motion was seconded by Edward R. Muzzutin. Chairman Jones asked if there was any discussion. Wallace E. Nelson asked about Condition I about buffering. He asked if there was any language that the buffering being in place prior to hook up to electrical service. Mr. McLaughlin, applicant, said that it could be done. Also, when is the "as built" drawings supposed to be presented. Mr. McLaughlin said that when they apply for the final Zoning Permit, the drawing will need to be submitted. Mr. Nelson said that, if we are covered, he is fine with that Wallace E. Nelson made a motion to amend the original motion to add to Item "I" in the Conditional Use Permit wording that the vegetative buffer would need to be added prior to book up to electrical service. The amendment to the motion was seconded by Edward R. Muzzulin and unanimously approved by the Board. There being no discussion on the original motion and amendment, Chairman Jones asked if there was any discussion. There being none, the Board unanimously approved Conditional Use Permit No. 17-01 (See Attachment A).

#### PUBLIC COMMENTS

There being no public comments, Chairman Jones proceeded to adjourning the meeting.

#### ADJOURNMENT

There being no further comments or business to discuss, the Regular Meeting was adjourned at 11:57 p.m. on motion made by Joseph W. Hoffler, seconded by Fondella A. Leigh.

		T. Kyle Jones, Chairman
Clerk to the Board		
	******	

#### ATTACHMENT A

#### Do NOT record this page

-Beginning of Proposed Conditional Use Permit No. CUP-17-0: to be recorded by Blue Green Energy, LLC

Large scale, ground-mounted Solar Power Energy System located west of 708 Ocean Hwy South (US Hwy 17)

May E, 2017 BCC amendment offered by Commissioner Wallace Nelson and transferently approved by the whole Board. Amend condition (I) to add the language, "Vegetative buffer must be completed and approved prior to commercial operation date."

2) Site Location on page 1 --- changed "West of 4/8 Ocean Highway Souta" to "at 728 Ocean Highway Souta"

#### Do NOT record this page

#### CONDITIONAL USE PERMIT No. CUP-17-01 Page I of 8

On the date(s) listed below, the Board of Commissioners for Perquimans County met and held a public hearing to consider the following

Authorized Applicant:

Blue Green Energy, LLC/Heath McLaughlin, Member

376 Mine Lake Court, Suite \$100

Raleigh NC 27615

Property Owners: White Family Company, LLC, c/o Clay White

2584 Proden Blvd Sulfolk VA 23434

Site Location-

Portion of a parcel cortaining about 75 acres located at 728 Ocean Highway South, adjacent to the Town of

Tax Parcel No: 3-9049-90012 (re-combination April 4, 2017; Deed Book 462, pg 241)

Zoning Districts: RA, Rural Agriculture and CR, Highway Commercial

Proposed Use of Property: To construct and operate a Large-Scale ground-insulated Solar Power Energy System on property located in Perquirings County, as described berein and depicted on the attached Site Plan. As stated by the Applicans in his Statement of the nature of the

"The proposed nature of this Conditional Use Permit is to develop and construct a 5 mega-wast solar farm on two parcels (~35 acre system footprint) owned by The White Family Company, LLC. The proposed solar farm will consist of low-profile ground-mount racking with pilings driven into the ground to an engineered depth well suited for constal conditions. The racking technology will be a freed-tilt, racking system oriented due south for maximum... power production during the daylight period. ...Sight impact to public right-of-ways and local

#### CONDITIONAL USE PERMIT No. CUP-17-01 Page 2 of 8

residences will be minimal as the height of the system will not exceed 15° and a 6 security fence with 1° of three strand barbed were resources only to minimal as the neight of the system will enclose and a country fence with 1° of three strand barbed were will enclose and accure the facility. The facility will be aethack outside of the CH core more than 500° from US flags 17 with site impact militanced by a 28° wide x 7° high vegetative buffer that will meet and exceed the screening requirements found in the Perguimans County Zuning Ordinance in Article XVIII, Sections 1802 and 1803. Solar farms operations and maintenance will be minimal past construction with very little traffic, noise, or additional county services required... All federal, state and local building accoming with the testified mine to start of contribution and in countribution with the testified mine to start of contribution and in countribution with the testified mine to start of contribution and in countribution with the testified mine to start of contribution and in countribution with the testified mine to start of contribution and in countribution. permits will be eatisfied prior to start of construction and in compliance with NC stare building codes and national electric codes with UL approved system components. The White Family Company acreage not leasted for solar form operations will remain available for rural agricultural use and funne RA & CH development opportunities.

#### Meeting & Hearing Dates: Planning Board on 4-11-17; & Board of Commissioners on 5-1-17.

Having heard all the evidence and argument presented at the bearing(s), the Board finds that the application is complete, that the application complies with all of the applicable requirements of the Perquirans County Zoning Ordinance for the development propased, and that therefore the application to make use of the above-described property for the purpose indicated is hereby approved, subject to all applicable provisions of the Zoning Ordinance pertaining to "Solar Farm (Large-scale, ground-mounted Solar Power Diergy System)" and other conditions as follows:

- The Applicant, beins and assigns shall conduct operations in accordance with the plans and application materials submitted to and approved by the Board of Commissioners (BCC), a copy of which is contained in the County Planning & Zoning Office and recorded with the Register of Deeds Office. Any Major Modification proposed to the approved plans shall require reapplication and approval by the Board of County Commissioners. "Major Modification" is defined as "Any significant change in load use, and/or change in the project boundary or property boundary and/or applicance that results in an increase in the density or intensity of the project, as shown and described in the approved Conditional Line Permit and Site Plans." However, it is understood that the concentral largest of the Solar Farm as shown on the attached Site Plan was require admissioners in the evail location of the project, as transm one parerised in the approved committeed of terminal and one name. General, is a managed that conceptual layout of the Solar Farm as shown on the attached Site Piza may require adjustments in the exact location of the conception repeated to the scott carm as shown on the autence and read may require superuncies in the case received to the equipment, pending the entering of final survey, wellands delineation, storm water pennits, Army Corp of Engineers requirements, and maximization of solar energy production, as applicable. Minimum setbacks and buffering must comply with Section 907.28 of the Perquirement Country Zoning Ordinance. In addition, adjustments may be needed in the final locations of access roads within the
- The approved Site Plan includes a total 5 Mega-waits (AC) of solar power production throughout the subject property. The facility will generate power which will be sold directly to the Power Company servicing the facility. The Solar Farm will consist of a single

#### CONDITIONAL USE PERMIT No. CUP-17-81 Page 3 of 8

- The main point of ingress and egress for the facility will be directly off of U.S. Highway 17 South) with an assigned 911 address of The main point of fighress and egress for the facility will be directly off of the suffering fighress on ragging and suffering from the public highway South, Heatford, NC 27944. For both aesthetics and sufety, the driveway entrance leading from the public highway shall be surfaced with sophalt or six inches (6") of concrete as measured from the edge of the road for at least 30 feet to facilitate site access in coordination with the NCDOT District Engineer's Office. The remainder of the access or service roads will transactists are access in corrollation with the PICDOT District calgares. Significant of the areas of service roses will be constructed of 6° of size 12 crustated stone compacted in native soil to a width of 20 feet with a minimum 30-foot radius of curvature. The Access Roadway is further defined as: "A road hed liaving a width of 20 feet with a paved entrance apren a minimum of 30 feet long and a minimum 30-foot consension radius of curvature, with 6° inches of size 13 gravet compacted on native soil in order to provide reliable site access for site construction, maintenance, and emergency vehicles. Said roads must be maintained by the Applicant, heirs and assigns to allow access for emergency vehicles. The access roadway shall be located as specified on the proposed CUP Site Plans.
- Prior to final project approval and issuance of a Zoning Permit, the Applicant must apply for and obtain a Driveway Permit from the North Carolina Department of Transportation (NCDOT).
- No occupied building structures are anticipated for the solar facility at this time; however, any foliare proposal to construct an Accessory Suilding on the property will require the Applicant, heirs and assigns to first apply for and obtain Zoning and Building Permits in compliance with minimum design standards and may require review by the Planning Board to determine if the proposed integrovenseat consideres a Major Modification. Prior to issuance of a Zoning Permit for any new building, the Applicant, heirs and assigns must provide a Site Plan detailing the existing and proposed site improvements, pursuant to Section 509 of the Perquimans
- The Solar Energy System equipment and any potential future buildings or structures, shall be secured and screened from routine view from public rights-of-way, existing residential uses and adjacent properties, through compliance with Sections 967.28B(3)(a)

G. More specifically, all solar panels and related equipment will meet all required buffering and setbacks along property or leased project boundary times. The buffering will consist of a security fence plus screening, as required by Sections 907B(3)(a) and (b), words or which are interrupted by vehicular access roads. Mounting structures and solar punels will not exceed the maximum and will be kept tooked and secured at all times when authorized personnel are not occupying the property. The Facility will meet all Local, State and Environmental requirements.

#### CONDITIONAL USE PERMIT No. CUP-17-01 Page 4 of 8

- H. The Solar Farm shall be enclosed with a 6' security fence with 1' of barbed wire with a minimum height of seven (7) feet and screened with either a minimum three foot (3") wide strip planted with dense evergreen vegetation such as Wax Myrtle, Wax-Leaf feet in height within three (3) years or a twenty (20) foot wide strip of natural wooded area. Minimum setbacks and buffering must comply with Section 907.28 of the Perquimans County Zoning Ordinance.
- I. <u>Vegetasive Buffer Bond</u>: Applicant shall produce a \$36,000 cash bond (or other security) to be held in estrow until such time as the buffer screening requirements in the approved CUP are satisfied. Upon issuance of a Certificate of Zoning Compliance or other linal inspection to confirm compliance with CUP requirements, such bond or other security shall be released or cancelled within (10) ten days thereafter. Vegetative buffer must be completed and approved prior to commercial operation date.
- I. The Applicant, heirs and assigns shall take every precaution to ensure there is no increased stormwater directed onto adjacent properties resulting from new construction and development on the subject property. Should uniferescen stormwater problems occur, the Applicant, heirs and assigns shall take immediate action to rectify the situation in coordination with the owner of any adjacent property adversely impacted by stormwater runoff.
- K. The Applicant, heirs and assigns shall submit a drainage plan for review by the Perguintans County Soil & Water Conservation. District Office to confirm acceptance of proposed culverts and compliance with storm drainage requirements of the NCDEQ.
- Applicant's Obligation to Restore the Property at the end of the Lease Term: The Applicants, heirs and assigns shall do the following with respect to any portions of the Property disturbed in the course of Solar Operations;
  - Within six (6) months after completion of construction of the solar project, the Applicant, beirs and assigns, shall restore such
    portions of the Property to a condition reasonably similar to its condition on May 1, 2017, except for any parts of the Property
    like the Applicant determines it needs for continuing Solar Operations; and
  - 2) Within twelve (12) menths after the expiration, surrender or termination of the Lease between the White Forsily Company, LLC and Bitte Green Energy, LLC, the Applicants, heirs and assigns shall restore the Site to substantially its RA (Rural Insitation, the removal of (i) all improvements and solar farm related.

#### CONDITIONAL USE PERMIT No. CUP-17-01 Page 5 of 8

alterations on the subject Tax Parcel(s), without limitation, all fencing, roads, safer panels, racking, and pilings, and other to the same condition of the same conditions of the same

to the same condition of level as existed as of the CUP approval date, and (ii) any electrical or communication or other utility poles, lines and connections (unless such lines, equipment, and connections are used in connection with subject Tax Parcel(s) and Property Owner elects to allow such lines and connections to remain); provided, however, that Applicant shall not be obligated to replant any crops or plants, and (iii) remove from such portions of the Property any Solar Energy System owned or standards, such portions of the Property in a communically reasonable manner and to commercially reasonable standards, such portions of the Property to a condition reasonable similar to its condition as of May 1, 2017, specifically to a farmable condition.

- M. The Conditional Use Permit is approved and recorded with the Applicants' conceptual Site Plans, to become the basis for the Zuning Permit issued by the Planning & Zening Office upon submittal and approval of a final Site Plan. If the Conditional Use Permit is not BCC may revoke the Conditional Use Permit, theirs and assigns within three (3) months from the date of BCC approval, the
- M. Annual Reports: The Planning Board and Board of County Commissioners hereby acknowledge the Applicant's intent to complete construction of the Solar Farm in 2017. During construction of the project, the Applicant, beirs and assigns shall provide the County with annual reports cutlining progress to date along with circumstances that may result in delays. In the event construction will be delayed beyond (May 1, 2018), the Applicant, heirs and assigns shall formally request an extension be grazzed by the Board of County Commissioners; otherwise the BCC may revoke the Conditional Use Permit.
- O. Prior to the issuance of a Certificate of Zoning Compliance, the Applicant, heirs or assigns shall provide certified "as built drawings" to the County showing the locations of the solar panel farm location, roads, transmission lines, equipment, components, and all related Planning & Zoning Administrator to allow for the review and issuance of said certificate which is based upon determination by County staff or its outside consultants, of compliance with the CUP and other applicable zoning standards.

#### CONDITIONAL USE PERMIT No. CUP-17-81 Page 6 of 8

- P. Pursuant to Section 509 of the Perquimans County Zoning Ordinance, no Certificate of Zoning Compliance will be issued until all required site improvements have been completed and an approprisedy licensed person submits an "as built" plan, where deemed occassary. No Final Building inspection will be conducted and no Certificate of Occupancy will be issued until a Certificate of Zoning.
- Q. <u>Continued Access and Inspections</u>: For a period of up to 12 months after the Applicant, heirs and assigns submits the certified "as build" frawings, County staff may confirm compliance with the specific specifications determined to be within compliance according to the Perquimans County Zoning Ordinance, Sections 907.28B.(1)-(8), as amended.
- R. <u>Cultural Resources</u>: The Applicant, heirs and assigns shall inform the County about any historical or archaeological resources found within the project boundaries and provide an opportunity for the County to document said resources. In addition, the Applicant, heirs and assigns shall submit a copy to the County of any inventory, study, plan, etc., required or prepared by State or Federal regulations or agencies which documents historical or archaeological resources found within the project boundaries.
- Sign Permits: A separate Sign Permit must be obtained from the Planning & Zoning Office and the Building inspections Department for any sign not exempted or otherwise required by local, State or Federal law.
- T. Applicant, heirs and assigns shall accommodate and support and hold training sessions for emergency service personnel if requested by the Emergency Services Director with adequate advanced solice.
- U. The access point from Ocean Highway South and the point of interconnection and related attachment facilities and appurtenances are approved for certain portions of the subject property (known as Tax Parcel No. 3-0049-60012 as of 4/4/2017) which are zoned CH and RA as per lite approved CLP Site Plan in support of the proposed Solar Power Energy System located behind 708 Ocean Highway South (US Hwy 17 South). All other site improvements for the proposed White Family Sun Fam Solar Power Energy System shall be located within the RA, Rural Agriculture District.

If any of the conditions affixed hereto or any part thereof shall be held by a court to be invalid or void wilbout remedy, then this permit shall be void and of no effect.

#### CONDITIONAL USE PERMIT No. CUP-17-91 Page 7 of 8

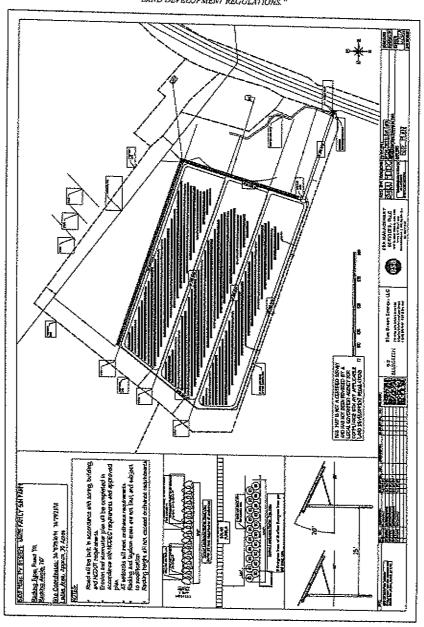
IN WITNESS WHEREOF, Perquimans County has caused this pennix to be issued in its name, and the undersigned, being all the authorized applicants, agents, representatives, or property owners of the property above described, do kereby accept this Conditional Use Permit, together with all its conditions, as binding on them and their successors in interest.

T. Kyle Jones, Chair, Beard of Coromissioners	- Date of the second se
Attest-	Detc
Mary P. Hunnicutt, Clerk to the Board	Date (Seal)
L (We), acknowledge receipt of this Conditional Use Permit. The unders permit except in accordance with all of its conditions and requirent interest.	ourized Applicant(s) of the above identified property, da/does hereby igned does further acknowledge that no work may be done pursuant to this actual and that this restriction shall be binding on them and their successors in
Blue Green Energy, LLC By: Horith McLaughlin, lis	Date
The State of	
County	
t, a Notary Public	in and for the said State and County, do hereby certify that
the forgoing instrument.	rsonally appeared before me this day and acknowledged the due execution of
WITNESS my band and noturial seal, this thedzy of	
Му Сольнізвіли ежрігея:	Notary Public
(Not valid ussis it	ulfy executed and recorded)
	-

#### CONDITIONAL USE PERMIT No. CUP-17-01 Page 8 of 8

insert Here Site Plan(s) no larger than 8.5" X |4" which bear(s) the following statement:

"THIS MAP IS NOT A CERTIFIED SURVEY AND HAS NOT BEEN REVIEWED BY A LOCAL GOVERNMENT AGENCY FOR COMPLIANCE WITH ANY APPLICABLE LAND DEVELOPMENT REGULATIONS."



#### Do NOT record this page

-End of Proposed Conditional Use Permit No. CUP-17-01 to be recorded by Blue Green Energy, LLC

Large scale, ground-mounted Solar Power Energy System located west of 708 Ocean Hwy South (US Hwy 17)

#### CHANGES MADE

t) May 1, 2017 BCC ansendment offered by Commissioner Wallace Nelson and unanimously approved by the whole Board. Amend condition (f) to add the language, "Vegetative buffer must be completed and approved paior to commercial operation date."

Site Location on page 1 --- changed "West of 708 Ocean Highway South" to "at 728 Ocean Highway South"

Do NOT record this page \*\*\*\*\*\*\*\*\*

## BUDGET WORK SESSION & REGULAR WORK SESSION

May 15, 2017 7:00 p.m.

The Perquimans County Board of Commissioners met in a Budget Work Session and Regular Work Session on Monday, May 15, 2017, at 7:00 p.m. in the Commissioners Room located on the first floor of the Perquimans County Courthouse Annex.

MEMBERS PRESENT:

Kyle Jones, Chairman Joseph W. Hoffer

Fondella Leigh, Vice Chair Edward R. Muzzulin

Wallace E. Nelson

Charles Woodard

MEMBERS ABSENT:

OTHERS PRESENT:

Frank Heath, County Manager Tracy Mathews, Finance Officer

Mary Hunnicutt, Clerk to the Board

After the Chairman called the meeting to order, Commissioner Nelson gave the invocation and the Chairman led the Pledge of Allegiance.

## BUDGET PRESENTATION: SOCIAL SERVICES

At 7:00 p.m., Susan Chaney, Social Services Director, presented the FY 2017-18 Budget for Board consideration.

## COLLEGE OF THE ALBEMARLE BOARD OF TRUSTEES APPOINTMENT

While waiting for the Board of Education budget presentation at 8:00 p.m., Chairman Jones opened up the discussion of the replacement for Charlie Lacefield who has decided not to continue to serve on the COA Board of Trustees once his term expires on June 30, 2017. After the discussion, it was the consensus of the Board to recommend the appointment of Wallace E. Nelson to the COA Board under Consent Agenda for the June 5, 2017 meeting.

## BUDGET PRESENTATION: BOARD OF EDUCATION

At 8:00 p.m., Chairman Jones recognized Superintendent Matthew Cheeseman who introduced Jason Griffin, NC Principal of the year. Mr. Griffin made a few comments. Mr. Cheeseman then turned the presentation over to Candy Tilley, Finance Officer, who presented the FY 2017-18 Budget to the Board. Superintendent Cheeseman thanked the Board for their continued support of the School System and asked that they consider this proposed budget request for FY 2017-18.

## PROPOSED CHANGES TO ZONING ORDINANCE REGARDING LARGE SCALE SOLAR **ENERGY FACILITIES**

County Manager Heath distributed copies of the following proposed changes for the Zoning Ordinance regarding Large Scale Solar Energy Facilities:

907.28 Solar Farm (Large scale, ground-mounted Solar Power Energy System)

A. Zopine Districts:

RA (Conditional Use) LL and 315 (Permitted Use)

- Paramble: A large scale Solar Ferm commining ground-mounted solar power electric generation structures, may be permitted in districts as designated in the Table of Permitted and Conditional Uses, subject to the following requirements:
  - (1) Site Considerations:

    - (a) Height: Solar energy system structures and related equipment shall not exceed fifteen (15) feet) in height.

      (b) Sethack: Solar energy system structures and related equipment must meet the minimum zoning suback for the zoning district in which it is located, or 1800 feet, whichever is strictest. A 150 feet suchack shall be required from well-and identified by State.
    - The setback for any building or parking area proposed to serve the Solar Farm shall <u>fifty (50)</u> feet or as otherwise required. whichever is strictest, from any street right-of-way and any continuous property line that is used or zoned for residential surpases or located within the Highway Corridor Overlay District.
    - purposes or located within the Highway Corridor Overlay District.

      (d) The setback for any building and parking area proposed to serve the Solar Farm shall be in keeping with that required by the zoning district as it applies to any street right-of-way and any contiguous property line that is used or zoned for nonresidential
    - Maximium allowed nower generation for any approved project shall not exceed 20 MW.
    - By moving or other means, grass or weeds on the project site shall not exceed 12 inches in height
    - A dramage study, in conjugation with Perguinnans Coanty Soil and Water, shall be performed on each site, and results provided to the Planning Board and Board of County Commissioners
  - (2) Lighting: The project shall utilize minimal lighting. No lighting other than recorned security lighting and that required by government

#### (3) Screening:

- (a) General: Solar energy system structures and related equipment and buildings shall be screened from routine view from public Observant copiar energy system southerns and related equipment and outdough shall be softened trous roundle view from paone rights-of-way, existing residential uses and adjacent properties zoned Residential Agriculture, Historic Agriculture, Rural Agricultural, or Commercial Zoning Districts using the County's Buffers and Screening standards currently found in Article XVIII, Sections 1802 and 1803. Included in these screening options are berns which create an attractive blind barrier as
- (b) Highway Carridor Overlay Districts: When located adjacent to the Highway Carridor Overlay District, screening is required which completely screens from view the solar energy system panels and related equipment. Such screening shall be a durable

walf or sence and access gate(s) at least seven (7) feet high in addition to a minimum fifteen (15) foot wide vegetated strip along any property line adjacent to or wathin five hundred (500) feet of the Highway Confider Overlay District. This vegetated strip shall consist of a naturally wooded area or planted with a max of evergreens and deciduous trees and shrubs to simulate a naturally wooded area within three (3) years...

To ensure proper maintenance of regerative and other entening methods, a cash bond equal to the initial cost of installing buffers will be required to be held by Perquingers County until proceed decommissioning.

(4) Operational Considerations: Any access gate which affords views from an existing residence or from within the Highway Corridor Overlay District must be kept closed and locked at any time the Solor Farm is not occupied by the operator for preventive

(5) Application Requirements:

(f) Submit Site Plan prepared in accordance with current Site Plan Requirements of Section 509 and denoting the dimensions of the subject property, proposed salar farm location, including the arrangement of solar panels, distance from the proposed site improvements to all property lines, and location of proposed driveway(s). No portion of the Solar Farm may encroach into the required setbacks or any buffer area.

The Site Plan should also show the location of any required buffers as outlined in Sections 1803 and 1804.

Submit horizontal and vertical (elevation) to scale drawings with dimensions. The drawings must show the location of the system on the property.

System on the property.

State and local stormwater permits may be required subject to Article V Site Plan and other requirements as applicable.

If applicable, the applicant must apply to and receive from the North Carolina Department of Transportation (NCDOT) a deliveway permit, or submit documentation from NCDOT that the existing site access is acceptable for the proposed use prior to

- Approved Solar Components: Solar energy system components must have a UL listing and must be designed with anti-reflective
- Compliance with Building Code: All active solar energy systems shall meet all requirements of the North Carolina State Building Code and shall be inspected by a Perquineaus County Building Inspector.
- (8) Compliance with National Electric Code: All photovoltaic systems shall comply with the National Electrical Code, current edition.
- Deconnissioning. Pollowing a six month period in which no electricity is generated, the permit holder will have six (6) months to complete decommissioning of the large scale solar enemy facility. Decommissioning includes removal of room parely someon columns: fences, buffers, buffers, buffers, earling, electrical components, and any other associated facilities gown to 36 incless below grad. A decommissioning study showing the total cost, not include salvage value, shall be provided an include every five (5) years. A cash bond equal to this amount will be required to be held by Perguinana Country and project decommissioning.
- (10) Transfer of Ownership:

Any solar farm permitted under the rukes and regulations identified in this section that is sold or transferred to another entity as sold Sound to the rules and resulations as stated in this section, any state or tederal regulations as well as any additional regulations imposed during the Conditional ties Permit process. To third Review Committee process, or the Building Permit process.

It was the consensus of the Board to discuss this item further at the June Work Session with action to be taken at the July 3rd Regular Meeting.

### OTHER BUDGET INFORMATION

County Manager Heath reminded the Board of the Budget Work Session on May 17, 2017 at 7:00 p.m. at the EMS Building. He further provided some insight into some areas that the Board will need to discuss in detail during the Budget Work Sessions.

### **ADJOURNMENT**

There being no further business to discuss, the Chairman adjourned the meeting at 9:00 p.m.

T. Kyle Jones, Chairman Clerk to the Board \*\*\*\*\* BUDGET WORK SESSION May 18, 2017

7:00 p.m. The Perquimans County Board of Commissioners met to hold the Budget Work Session on Thursday, May 18, 2017, at 7:00 p.m. in the Conference Room of the Emergency Medical Services Building located at 159 Creek Drive, Hertford, NC 27944.

MEMBERS PRESENT:

Kyle Jones, Chairman

Joseph W. Hoffler Wallace Neison

Fondella Leigh, Vice Chair Edward R. Muzzulin

Charles Woodard

MEMBERS ABSENT:

OTHERS PRESENT:

Frank Heath, County Manager

Tracy Mathews, Finance Officer

### FY 2017-18 BUDGET

Frank Heath, County Manager, and Tracy Mathews, Finance Officer, presented the proposed Budget for FY 2017-18. County Manager Heath will present his Budget Message at the June 5, 2017 Regular Meeting and a Public Hearing will be held on Monday, June 19, 2017, for Budget adoption.

#### <u>ADJOURNMENT</u>

After completing the review of the proposed FY 2017-18 Budget, the Budget Work Session was adjourned at 9:00 p.m.

	T. Kyle Jones, Chairman
Clerk to the Board	<del></del>
	**********

### \*\*\*\*\*\*\*\*\* BUDGET WORK SESSION

May 24, 2017

7:00 p.m.

The Perquimans County Board of Commissioners met to hold the Budget Work Session on Wednesday, May 24, 2017, at 7:00 p.m. in the Conference Room of the Emergency Medical Services Building located at 159 Creek Drive, Hertford, NC 27944.

MEMBERS PRESENT:

Kyle Jones, Chairman Joseph W. Hoffler

Fondella Leigh, Vice Chair Edward R. Muzzulin

Wallace Nelson

Charles Woodard

MEMBERS ABSENT:

None OTHERS PRESENT:

Frank Heath, County Manager

Tracy Mathews, Finance Officer

### FY 2017-18 BUDGET

Frank Heath, County Manager, and Tracy Mathews, Finance Officer, continued to review the proposed Budget for FY 2017-18.

### **ADJOURNMENT**

After completing	the review	of the	proposed	EV 2017 10	Durinas			_	
adjourned at	p.m.		Pi o pooda	: 1 ZUT1-10	· Duuge,	me anaget	Work	Session	was
-	-								

T. Kyle Jones, Chairman

Clerk to the Board

\*\*\*\*\*\*\*\*\*

May 30, 2017

## Tax Refunds: (Perquimans County)

Patty Jo Ann Riddick \$152.97 Surrendered tag; 7 month refund Abstract #0034862181

#### Tax Refunds: (Town of Hertford)

Patty Jo Ann Riddick \$126.13 Surrendered tag; 7 month refund Abstract #0034862181

Perquimans County's Vision:
To be a community of opportunity in which to live, learn, work, prosper, and play.

DATE SUBMITTED:	5-23-17
-----------------	---------

#### **COUNTY OF PERQUIMANS**

NAN POS	AE:	TASHARA : Tax Cler	M. (	ZRAMB ollect:	Y			C. NO.:
	NEW GRAE	EMPLOYEDE: 58	E EFFE _ STEP	CTIVE	DATE: SAI	6-1- LARY: <u>#</u> PERIOD: <u>6</u>	23,270	
CUR	JOB I	PERFORM/	INCE E	VALUA	TION	SALARY:		
		Date Date	DAT REG GR: DAT RAI GR:	TE OF S COMME ADE: TE OF / SE. (' ADE:	SUCCE NDAT ANNUA YEAR MPLO	SSFUL CON ION BY DEP STEP: L EVALUAT 2 STEP:	MPLETION OF ARTMENT I SALARY TON AND RI 3 4) SALARY	OF PROBATIONARY PERIOD AND FOR PERMANENT STATUS.  ECOMMENDATION FOR STEP  TO UNSUCCESSFUL PROBA-
	Date ABOV ARY IPLETI	GRADI E NAMED LISTED /	COUN	_STEP Ty em Basi	PLOYE ED O	SALA	RY: RECOMMI WORK RSONNEL P	ENDED FOR THE INCREASE IN
**-	ARTMI BU ATE: _	S-23	ngs	PATION			-	MANAGERIAPPROVAL unh feath 6/1/17
		OFFICER				 		

DATE	SUBMITTED:	5/31/2017	7

# COUNTY OF PERQUIMANS FILL-IN EMS/RESCUE EMPLOYEES

NAME: Debbie Owens Lyman	` SOC. SEC. NO.:
POSITION: EMT I	EMS: RESCUE: X
☐ NEW EMPLOYEE EFFECTIVE DATE:05	
GRADE:6 6 Step: 4 \$17.12 SALA	
Complete following information only if for r	
ADDRESS:1609 New Hope Rd.	
CITY/STATE/ZIP Code Hertford NC 27944	
PHONE NUMBER: Cell (252	) 333-0170
EFFECTIVE DATE FOR EMPLOYEE RADIAL CERTIFICATION (PER ATTA	AISE DUE TO ACHED STATE CERTIFICATE OF COMPLETION).
GRADE STEP	SALARY
**************************************	**************************************
EMS DEPARTMENT RECOMMENDATION	RESCUE SQUAD RECOMMENDATION
MANAGER APPROVAL	ust B. Sem
DATE:	DATE: 04/15/2017
Manh Heath	FINANCE OFFICER
DATE: 6-1-17	DATE:

DATE SUBMITTED: May 9, 2017

#### **COUNTY OF PERQUIMANS**

NAME: Sherry So	hrodt	SOC. SEC. NO.
POSITION: Social	Worker III	DEPT.: Social Services
EMPLOYEE EFFEC	CTIVE DATE:	DE 1 Social Services
GRADE:	STEP:	SALARY: \$
ENDING DATE OF CURRENT: GRAD	PROBATIONARY PERIOD: E: STEP: SALA	ARY.
☐ JOB PERFOR	MANCE EVALUATION	****
3.500 a m	_	RCLE)
Date	DATE OF SUCCESSFUL	COMPLETION OF PROBATIONARY PERIOD AND
	GRADE: STEP:	SALARY: \$
<b>∑</b> 6-1-2017 <sub>Date</sub>	INCIONAL LICAR S	LUATION AND RECOMMENDATION FOR STEP 3 4) 2 SALARY: \$ 38,708.00
		ERMINATION DUE TO UNSUCCESSFUL PROBA-
Date	TIONARY PERIOD.	ZAMINATION DUE TO UNSUCCESSFUL PROBA-
RECOMMEND Date:	ATION AND EFFECTIVE DATE GRADE: STEP:	FOR EMPLOYEE MERIT RAISE: SALARY: \$
THE ABOVE NAMI SALARY LISTED COMPLETED:	WHORK DASED ON HE	BEING RECOMMENDED FOR THE INCREASE IN S/HER WORK PERFORMANCE EVALUATION TY PERSONNEL POLICY.
DEPARTMENT REC		*********
	M Chance	Mauh Heath
DATE: May 9	, 2017	Manh Heath  DATE: 5/12/17
FINANCE OFFICER		
DATE:		

DATE SUBMITTED: May 9 2017

#### **COUNTY OF PERQUIMANS**

NAME: Joe	Ann Whit	te		soc	. SEC. NO.	
POSITION: Social Worker III					F.: Social Services	
EMPLOYEE E	FFECTIV	E DATE:		JL,	Social Services	
GRADE:		STE	<b>)</b> :	SALA	ARY: \$	
ENDING DATE CURRENT: G  JOB PER YEAR	RADE: RFORMAN	STE ICE EVALUA  2 3  DATE OF S  GRADE:	P: S ATION 4 SUCCESSI STEP:	: IALARY: (CIRCLE) FUL COMP SALA	LETION OF PROBATION NRY: \$	
	Date Date	GRADE:	STI EMPLOYE	EP;	ON AND RECOMMENDAT  4)  SALARY: \$  ATION DUE TO UNSUCC	
X RECO	MMENDA 6-1-2017	TION AND E GRA	FFECTIVE	DATE FO STEP:	R EMPLOYEE MERIT RA 5 SALARY: \$41,6	ISE: :36.00
THE ABOVE SALARY LIS COMPLETED:		67(0)	TO ON	DIOINER	RECOMMENDED FOR T WORK PERFORMAND SONNEL POLICY.	HE INCREASE IN E EVALUATION
DEPARTMENT	T RECOMI 300 777 Way 9, 201	Chan		** <del>******</del>	county manager app frank fleath Date: 5/12/17	PROVAL
FINANCE OFF	ICER					
DATE:						

DATE SUBMITTED:	5 V.D.2 Page 5 - 3 - 2017	1

#### COUNTY OF PERQUIMANS

NAME: Christopher Murray soc. SEC. NO.:
NEW EMPLOYEE EFFECTIVE DATE:  GRADE:STEP:SALARY: ENDING DATE OF PROBATIONARY PERIOD:
CURRENT: GRADE: 65 STEP:   SALARY: 31,667
JOB PERFORMANCE EVALUATION
YEAR 1 2 3 4 (CIRCLE)
DATE OF SUCCESSFUL COMPLETION OF PROBATIONARY PERIOD AN RECOMMENDATION BY DEPARTMENT FOR PERMANENT STATUS.  GRADE: STEP: SALARY:
DATE OF ANNUAL EVALUATION AND RECOMMENDATION FOR STEP  RAISE. (YEAR 2 3 4)  GRADE: STEP: SALARY:
DATE OF EMPLOYEE TERMINATION DUE TO UNSUCCESSFUL PROBA- TIONARY PERIOD.
(4) 17 RECOMMENDATION AND EFFECTIVE DATE FOR EMPLOYEE MERIT RAISE.  GRADE: 45 STEP: 2 SALARY: 32, 460
THE ABOVE NAMED COUNTY EMPLOYEE IS BEING RECOMMENDED FOR THE INCREASE IN SALARY LISTED ABOVE BASED ON HIS/HER WORK PERFORMANCE EVALUATION COMPLETED:PER THE COUNTY PERSONNEL POLICY.
DEPARTMENT RECOMMENDATION COUNTY MANAGER APPROVAL  Shelts was a manufeath
DATE: 5-3-17 DATE: 6/1/17
FINANCE OFFICER
DATE:

EMPLOYMENT ACTION FORM DATE SUBMITTED:
COUNTY OF PERQUIMANS  STATUS: NEW EMPLOYEE/PROBATIONARY PERIOD/MERIT RAISE  NAME: Amanda Layden Soc. Sec. No.:  POSITION: Asst - Rec. Opt DEPT.: Rec. Dept  NEW EMPLOYEE EFFECTIVE DATE:
GRADE: STEP: SALARY: ENDING DATE OF PROBATIONARY PERIOD:
CURRENT: GRADE:STEP:SALARY:
Date GRADE: 58 STEP: 6 SALARY: 26,299
THE ABOVE NAMED COUNTY EMPLOYEE IS BEING RECOMMENDED FOR THE INCREASE IN SALARY LISTED, ABOVE BASED ON HIS/HER WORK PERFORMANCE EVALUATION COMPLETED: <u>5/ラリア</u> PER THE COUNTY PERSONNEL POLICY.
DEPARTMENT RECOMMENDATION  COUNTY MANAGER APPROVAL  Mank Heath  DATE: 6/1/7  DATE: 6/1/7
FINANCE OFFICER

From: Lillian Holman [mailto:lilaway27944@gmail.com]

Sent: Wednesday, May 31, 2017 9:56 AM

To: Mary Hunnicutt

Subject: Re: Senior Tarheel Regional Advisory Board

She says I can serve as long as I am willing so that is a yes.

From: Lillian Holman [mailto:lilaway27944@gmail.com]

Sent: Wednesday, May 31, 2017 9:37 AM

To: Mary Hunnicutt

Subject: Re: Senior Tarheel Regional Advisory Board

Mary I am willing to serve but do not know if I can. I will contact Laura and let you know.

From: Mary Hunnicutt [mailto:mhunnicutt@perquimanscountync.gov]

Sent: Wednesday, May 31, 2017 8:53 AM

To: Lillian Holman

Subject: Senior Tarheel Regional Advisory Board

Importance: High

Lillian.

I have been trying to get an answer from Laura about the above referenced Board appointment. Has she contacted you yet? Your term on the Senior Tarheel Regional Advisory Board is due to expire on June 30, 2017. Are you willing to continue to serve and do you know if you are eligible to continue to serve? If so, will you please let send me an e-mail to that effect? We will handle the appointment at the Board's June 5<sup>th</sup> Commissioners' meeting.

#### Thanks.

Mary P. Hunnicutt Clerk to the Board Perquimans County P.O. Box 45

Hertford, NC 27944 Phone: (252) 426-8484 Fax: (252) 426-4034

E-Mail: mhunnicutt@perquimanscountync.gov

Perquimans County's Vision:

To be a community of opportunity in which to live, learn, work, prosper and play.

E-Mail: mhunnicutt@perquimanscountync.gov

Perquimans County's Vision:

To be a community of opportunity in which to live, learn, work, prosper and play.

From: Susan Chaney [mailto:schaney@perqdss.net]

Sent: Thursday, May 25, 2017 8:03 AM

To: Mary Hunnicutt

Subject: Re: Social Services Board

I know, she is the appointment by the Social Services Commission and they make the appointment. They are supposed to meet in June to look at the applicants and Dianne has submitted her application for a second term appointment. I will let you know when I do whether she is reappointed and you can do what it is that you do with the Commissioners. I believe they "rubber stamp" the appointment.

Susan M. Chaney Director Perquimans Co. Dept. Social Services P.O. Box 107 Hertford, NC 27944 252-426-7373 252-426-1240 fax

From: Mary Hunnicutt < mhunnicutt@perquimanscountync.gov>

To: Susan Chaney < schaney@pergdss.net>

Sent: 5/24/2017 2:09 PM

Subject: Social Services Board

Susan,

The following individual's term on the Social Services Board is due to expire on June 30, 2017:

Name	Board/Committee	Term	Appt.	Expire	
Layden, Dianne (1st term)	Social Services Board	3 yrs.		6/30/2017	

Is this individual still eligible to serve and is she willing to continue to serve? If so, please send me an e-mail to that effect by Tuesday, May 30<sup>th</sup>, at 9:00 a.m.

Thanks.

Mary P. Hunnicutt Clerk to the Board Perquimans County P.O. Box 45

Hertford, NC 27944 Phone: (252) 426-8484 Fax: (252) 426-4034

E-Mail: mhunnicutt@perquimanscountync.gov

Perquimans County's Vision:

To be a community of opportunity in which to live, learn, work, prosper and play.

## **BUDGET AMENDMENT** PERQUIMANS COUNTY BOARD OF COMMISSIONERS **GENERAL FUNDS**

NO. 19

THE PERQUIMANS COUNTY BOARD OF COMMISSIONERS AT A MEETING ON THE 5th DAY OF JUNE, 2017, PASSED THE FOLLOWING AMENDMENTS TO THE FY 2016 - 2017 BUDGET.

CODE NUMBER	F .	- AIVIC	DUNT
	DESCRIPTION OF CODE	INCREASE	DECREASE
10-610-740	DSS - Capital Outlay		4,000
10-610-320	Inventory Item	4,000	3,000
<del></del>			
		<u> </u>	
······································			
······································			
<del></del>			
		<u> </u>	
XPLANATION: To	cover inventory item expenses FY 16/1	_ <u> </u>	<u> </u>
			<del></del>
		<del></del>	<del></del>
			<del></del>
E, THE BOARD OF	COUNTY COMMISSIONERS OF PERQUIT VE, BY RESOLUTION, THE CHANGES IN	MANS COUNTY.	HERERY

OF SAID BOARD, 5th DAY OF JUNE, 2017.

PASSED BY MAJORITY VOTE OF THE BOARD OF COUNTY COMMISSIONERS OF PERQUIMANS COUNTY ON 5th DAY OF JUNE, 2017.			
Chairman, Board of Commissioners	Finance Officer		

# BUDGET AMENDMENT PERQUIMANS COUNTY BOARD OF COMMISSIONERS GENERAL FUNDS

NO. 20

THE PERQUIMANS COUNTY BOARD OF COMMISSIONERS AT A MEETING ON THE 5th DAY OF JUNE, 2017, PASSED THE FOLLOWING AMENDMENTS TO THE FY 2016 - 2017 BUDGET.

THE FY 2016 - 2017 I	BUDGET.		
0005		AMC	UNT
CODE NUMBER	DESCRIPTION OF CODE	INCREASE	DECREASE
10-510-531	Sheriff - Drug Defense		5,000
10-690-938	Drainage Study		5,000
10-690-997	Transfer to TDA	10,000	0,000
EXPLANATION: To	correct budget to allow funds to be trans	ferred to TDA	for FY 16/17.
			·
· · · · · · · · · · · · · · · · · · ·		· · · · · · · · · · · · · · · · · · ·	
ADOM I AND APPROV	COUNTY COMMISSIONERS OF PERQUIM /E, BY RESOLUTION, THE CHANGES IN T. /E, AND HAVE MADE ENTRY OF THESE CI DAY OF JUNE, 2017.	HE COUNTY RI	IDGET

PASSED BY MAJORITY VOTE OF THE BOARD OF COUNTY COMMISSIONERS OF PERQUIMANS COUNTY ON 5th DAY OF JUNE, 2017.				
	•			
Chairman, Board of Commissioners	Finance Officer			



# PERQUIMANS COUNTY BOARD OF COMMISSIONERS

P.O. BOX 45 HERTFORD, NORTH CAROLINA 27944 TELEPHONE: 1-252-426-7550 T. KYLE JONES
CHARMAN

FONDELLA A, LEIGH
VICE CHAIR

JOSEPH W. HOFFLER

EDWARD R. MUZZULIN

WALLACE E. NELSON
CHARLES WOODARD
W. HACKNEY HIGH, JR.
COUNTY ATTORNEY

#### RESOLUTION

## PERQUIMANS COUNTY BOARD OF COMMISSIONERS

WHEREAS, the Perquimans County Board of Education wishes to enter into a continuing contract for capital outlay under N.C. Gen. Stat. § 115C-528 with VAR Technology Finance for the acquisition of certain computer hardware, software, and/or related equipment to be used for public school purposes; and

WHEREAS, the contract will require the Perquimans County Board of Education to pay VAR Technology Finance a maximum price, including taxes, of Four Hundred Seventy Six Thousand One Hundred Eighty Six Dollars and Thirteen Cents (\$476,186.13) over the 2017-18, 2018-19, 2019-2020 fiscal years, as reflected in more detail on the proposed contract; and

WHEREAS, the contract may be a continuing contract for capital outlay subject to the provisions of N.C. Gen. Stat. § 115C-441(c l) and 115C-528; and

WHEREAS, the Perquimans County Board of Commissioners intends to fund the above acquisition.

NOW, THEREFORE, BE IT RESOLVED, that the Perquimans County Board of Commissioners agrees to appropriate sufficient funds to the Perquimans County Board of Education in the ensuing fiscal years to meet the VAR Technology Finance contract obligations, so long as the amount the Perquimans County Board of Education shall be obligated to pay under the contract shall not exceed the amounts recited above.

Resolved, this <u>5<sup>th</sup></u> day of <u>June</u> Commissioners.	_, 2017, by the Perquimans County Board of
T. Kyle Jones, Chairman Perquimans County Board of Commissioners	SEAL
Clerk to the Board	

Perquimans County's Vision:



# PERQUIMANS COUNTY BOARD OF COMMISSIONERS

P.O. BOX 45 HERTFORD, NORTH CAROLINA 27944 TELEPHONE: 1-252-426-7550 T. KYLE JONES
CHAIRMAN

FONDELLA A. LEIGH
VICE CHAIR

JOSEPH W. HOFFLER
EDWARD R. MUZZULIN

WALLACE E. NELSON
CHARLES WOODARD
W. HACKNEY HIGH, JR.
COUNTY ATTORNEY

#### RESOLUTION

House Bill 608/Senate Bill 594 Family/Child Protection and Accountability Act

WHEREAS, protecting children from maltreatment is of the utmost importance and is a primary function of County Departments of Social Services; and

WHEREAS, House Bill 608/Senate Bill 594 (Family/Child Protection & Accountability Act), Regional Social Services Departments; Working Group, calls for the development of a plan to regionalize the County Departments of Social Services into 30 or fewer Regional Social Services; and

WHEREAS, thousands of children, families, and adults are served each year by the Perquimans County Department of Social Services; and the Perquimans County Department of Social Services, the Consolidated Human Services Board, and the Perquimans County Board of Commissioners have worked consistently to improve and develop a level of excellence in Perquimans County's DSS child welfare programs; and

WHEREAS, the Board of County Commissioners attests that positive results for families and children in Perquimans County have been achieved through collective County vision, commitment and persistence, and through vital community partnerships; and

WHEREAS, we believe the child welfare/protection system in Perquimans County is functioning well and undergoes continuous improvement for which it is accountable; and

WHEREAS, the Board of County Commissioners wants what is best for Perquimans County's children and families; we support a thorough and inclusive study, as is routinely done, to determine the most effective approach(s) for our State as a whole; we urge you to consider that perhaps one size does not fit all; and

WHEREAS, changing the administrative structure of Social Services within our State is not a small endeavor; we must thoroughly study and evaluate what will be the best structural model(s) for our State; we believe all stakeholders such as County Directors of Social Services, Representatives from County Boards of Social Services and/or Consolidated County Human Services Boards, Social Services Attorneys, County Commissioners, and County Managers should be included in determining the best model for Social Services Administration in our State; and

NOW, THEREFORE, BE IT RESOLVED that we, the Perquimans County Board of Commissioners, implore the State of North Carolina and the members of the North Carolina General Assembly (NCGA) to be diligent, thoughtful, proactive, and open-minded regarding possible service delivery models for Social Services Administration.

BE IT FURTHER RESOLVED, that the Perquimans County Board of Commissioners hereby urges you to support amendments to Part 1 of House Bill 608/Senate Bill 594 which would call for a study commission to thoroughly evaluate all possible models of Social Services Administration and include all stakeholders in the study process prior to a decision being made regarding any model of forced regionalization.

Adopted this the 5th day of June, 2017.

T. Kyle Jones, Chairman Perquimans County Board of Commissioners	
ATTEST:	(SEAL)
Clerk to the Board	

Perquimans County's Vision:

To be a community of opportunity in which to live, learn, work, prosper and play.



#### NC Department of Public Safety

#### Juvenile Crime Prevention Council Certification

Fiscal Year: 2017 -2018 County: Perquimans Date: 5/12/17 CERTIFICATION STANDARDS STANDARD #1 - Membership A. Have the members of the Juvenile Crime Prevention Council been appointed by county commissioners? yes B. Is the membership list attached? C. Are members appointed for two year terms and are those terms staggered? yes D. Is membership reflective of social-economic and racial diversity of the community? yes E. Does the membership of the Juvenile Crime Prevention Council reflect the yes required positions as provided by N.C.G.S. §143B-846? yes if not, which positions are vacant and why? No students yet; defense attorney and police chief are vacant as well. STANDARD #2 - Organization A. Does the JCPC have written Bylaws? B. Bylaws are attached or on file (Select one.) yes C. Bylaws contain Conflict of Interest section per JCPC policy and procedure. D. Does the JCPC have written policies and procedures for funding and review? ves E. These policies and procedures □ attached or ☒ on file. (Select one.) yes F. Does the JCPC have officers and are they elected annually? yes JCPC has: ☑ Chair; ☑ Vice-Chair; ☑ Secretary; ☐ Treasurer. STANDARD #3 - Meetings A. JCPC meetings are considered open and public notice of meetings is provided. yes B. Is a quorum defined as the majority of membership and required to be present in order to conduct business at JCPC meetings? yes C. Does the JCPC meet bi-monthly at a minimum? yes D. Are minutes taken at all official meetings? yes E. Are minutes distributed prior to or during subsequent meetings? yes STANDARD #4 - Planning A. Does the JCPC conduct an annual planning process which includes a needs assessment, monitoring of programs and funding allocation process? yes B. Is this Annual Plan presented to the Board of County Commissioners and to DPS? yes C. Is the Funding Plan approved by the full council and submitted to Commissioners for their approval? yes

A	STANDARD #5 - Public Awareness  Does the JCPC communicate the availability of funds to all public and private non- profit agencies which serve children or their families and to other interested						
8.	community members? ( RFP, distribution list, and article attached)  Does the JCPC complete an annual needs assessment and make that information available to agencies which serve children or their families, and to interested community members?	yes					
		yes					
A.	As recipient of the county DPS JCPC allocation, does the County certify that it has no overdue tax debts, as defined by N.C.G.S. §105-243.1, at the Federal, State, or local level?	r					
D.	iadi a matter a sur a su	yes					
ВΠ	iefly outline the plan for correcting any areas of standards non-compliance.						
Having complied with the Standards as documented herein, the Juvenile Crime Prevention Council may use up to \$15,500 of its annual Juvenile Crime Prevention fund allocation to cover administrative and related costs of the council. Form JCPC/OP 002 (b) JCPC Certification Budget Pages detailing the expenditure budget must be attached to this certification.  The JCPC Certification must be received by June 30, 2017.							
	JCPC Administrative Funds SOURCES OF REVENUE						
	SOURCES OF REVENUE  DPS JCPC						
	SOURCES OF REVENUE  DPS JCPC Only list requested funds for						
	SOURCES OF REVENUE  DPS JCPC Only list requested funds for JCPC Administrative Budget 0						
	DPS JCPC Only list requested funds for JCPC Administrative Budget.  Local						
	DPS JCPC Only list requested funds for JCPC Administrative Budget.  Local Other						
	DPS JCPC Only list requested funds for JCPC Administrative Budget.  Local Other Total  O						
	DPS JCPC Only list requested funds for JCPC Administrative Budget.  Local Other Total  O	16.7					
JC	SOURCES OF REVENUE  DPS JCPC Only list requested funds for JCPC Administrative Budget.  Local Other Total  O  COUNTY OF TOTAL  O  DPS JCPC Only list requested funds for JCPC Administrative Budget.  O  Local Other Total  O  SOURCES OF REVENUE	15-17					
JC	DPS JCPC Only list requested funds for JCPC Administrative Budget.  Local Other Total  Total  O  JUNE 100  Total  O  Total  Total  O  Total  O  Total  Total  O  Total  Total  O  Total						
	DPS JCPC Only list requested funds for JCPC Administrative Budget 0  Local Other Total 0  PC Chairperson Da	te					
	DPS JCPC Only list requested funds for JCPC Administrative Budget.  Local Other Total  O Chairperson  O Description:	te					
Ch	DPS JCPC Only list requested funds for JCPC Administrative Budget 0  Local Other Total 0  PC Chairperson Da	te					

# Juvenile Crime Prevention Council Certification (cont'd)

		(	····· ···)	
Dorouting			منتون فينق والمناف	
	County	EV		
	CONSISTA	FY	2017-18	

Instructions: N.C.G.S. § 143B-846 specifies suggested members be appointed by county commissioners to serve on local Juvenile Crime Prevention Councils. In certain categories, a designee may be appointed to serve. Please indicate the person appointed to serve in each category and his/her title. Indicate appointed members who are designees for named positions. Indicate race and gender for all appointments.

Specified Members  1) School Superintendent or	Name	Titte	Designee	Race	Gender
designee	James Bunch	Asst. Superintendent		₩	m
2) Chief of Police	n/a	COPCHIRCHUSIK	<del>                                     </del>		<u> </u>
Local Sheriff or designee	Shelby White	Sheriff		•	
District Attorney or designee	n/a	Otto: ( T-P		N	N
<ol> <li>Chief Court Counselor or designee</li> </ol>	Lagreshia Bates- Harley	Chief		b	f
Director, AMH/DD/SA, or designee	Tracey Webster	SOC Coord		b	f
7) Director DSS or designee	Susan Chaney	Director		W	f
8) County Manager or designee	Frank Heath	Manager		w	m
Substance Abuse Professional	n√a				
10) Member of Faith Community	Rev Ann Vaughan	Minister		ь	f
11) County Commissioner	Kyle Jones	Commissioner and Asst DA		W	m
12) Two Persons under age 18 (State Youth Council	TBD	GILL ASSLUA			
Representative, if available)	TBD				<u></u>
13) Juvenile Defense Attorney	n/a				<del></del>
14) Chief District Judge or designee	Hon, Meader Harriss	District Court Judge		w	m
15) Member of Business Community	Deb Burroughs	APRC		W	f
Local Health Director or designee	Rebecca Cook	Triple P		₩	f
<ol> <li>Rep. United Way/other non- profit</li> </ol>	Latonia Johnson	Hopeline		W	f
18) Representative/Parks and Rec.	Howard Williams	Director		w	m
19) County Commissioner appointee	Gail White	Housing Auth Dir		W	f
20) County Commissioner appointee	Wonder Lewis	Library		- b	f
21) County Commissioner appointee	Michelle Lawrence	Librarian		w	f
22) County Commissioner appointee	Donna Jones	Mentoring Focus Dir.		b	f
23) County Commissioner appointee	Markeeta Littlejohn	Court Counselor		b	f
24) County Commissioner appointee	Eva Anderson	Court Counselor		b	f
25) County Commissioner appointee	Ed Hall	CC Supervisor		b	

# Perquimans County NC DPS - Community Programs - County Funding Plan

Available Funds:	\$	\$64,160	Local Match:	\$ \$7,400	Rale:	10%
DPS JCPC funds must be comm	nidled edil	a Propose to				-

ø	Program Provider		LO	CAL FUNDI		OTHER	OTHER	<del></del>	
		DPS-JCPC Funding	County Cash Match	Local Cash Madch	Local In- Kind	State/ Federal	Funds	Total	% Non DPS-ICF Program
,	Perquimans County Youth Development - STOP & Teen Coert	\$48,160			\$5,010			200 200	Revenue
-	Restitution & Mentaring Focus Group-corrected	\$16,000			\$2,400			\$53,160 \$18,400	
4		<u></u>							
4				·		<u></u>			
1								·	
•				· <del></del>					
-						·— ·—			
7				·					<del></del>
11									
12									
,,					<del></del>				<del></del>
-									
Fal	· · · · · · · · · · · · · · · · · · ·								
rj									
n									
_	TOTALS:	\$64,160			\$7,400			\$71,560	10%

The above plan was derived through a Juvenile Crime Prevention Council	oplanning process by ill and represents the (	Countries Diversity of the Countries of	County 2017-18	
Amount of Unabocaled Funds	<del></del>	Mai012	, 	5-15-17
Amount of funds revaried back to CPS	<del></del>	Chairperson, Juvezille Crime Prevention Cosnell	(Dze)	
Discrefichary Funds added	<del></del>			
checktype Initial elan spean	iisi			
DPS Use Only Reviewed by		Chairperson, Board of County Commissioners or County Finance Officer	(Date)	
Pres Consultan	Date			
Reviewed by Regrets Assistant	Date			
Verified by				
Designated State Office Staff	Date		ver	03/04/2015

# Juvenile Crime Prevention Council County Plan

# **Perquimans County**

# For FY 2017-2018

#### **Table of Contents**

l.	County Funding Plan	2
II.	Executive Summary	3
111.	Needs Assessment Summary Report	6
IV.	Juvenile Crime Prevention Council Membership	8
V.	County Juvenile Crime Prevention Council Request for Proposals	9
VI.	JCPC Program Enhancement Process  A. Program Enhancement Plan(s)  B. Program Description(s)	11 12 15

#### Appendices:

Rationale for Funding Recommendations County 14-15 Data Report County Resource Assessment 23

# **Perquimans County**

# I. County Funding Plan

		Pe	rquima	ans	Coi	inty			
	NC DPS - Cor	nmunit	/ Progr	ams - C	ounty i	unding	Plan		-
	Avzilable Funds; S		160	Local M			Rate:	10%	
	DPS JCPC funds must be committee	mith a Program	n Agreements	ebmitted in NC	Alties and elec	tronically signs	d by authorized		
¥	Program Provider	DPS-JCPC	10	CALITAD	XG	onner	OTHER		
		Eunding	la <sub>idi</sub>	Times Cash	Lideal In- Kind	State/ Federal	Funds	Total	% Non OPS-JCPC Program
,	Perquimans County Youth Development - STOP & Teen Count	\$48,160			\$5,000				Reventes
2	Restitution & Mentoring Focus Group-corrected	\$15,000		<del></del>	\$2,400			\$53,160	
•							<del></del> -	\$18,400	13%
٤			······································						

#### **Perquimans County**

## II. Executive Summary

The County Juvenile Crime Prevention Council (JCPC), in fulfillment of the duties and responsibilities set forth in the General Statutes of the State of North Carolina, presents the following County Plan for FY 2017-18.

A. Council Organization

	Name	Agency/Organization	Title
Chairperson	Gail White	Housing Authority	Director
Vice or Co- Chairperson	Kyle Jones	District Attorney's Office	ADA
Secretary	Donna Jones	Mentoring Focus	Coordinator
Treasurer (if applicable)	n/a		

During the 2016-17 fiscal year, the Council membership developed the following County Plan.

Numbe	er of n	nembers:	20	
_				

Current fiscal year meeting dates and number of members in attendance. Number of Members in Meeting Date Quorum? Yes/No Attendance 8/11/2016 15 Yes 9/8/2016 14 Yes 10/13/2016 Cancelled 11/10/2016 13 Yes 12/8/2016 15 Yes 1/12/2017 14 Yes 2/9/2017 14 Yes 3/9/2017 12 Yes 4/13/2017 14 Yes 5/11/2017 Yes

## B. Summary and Scope of Work

Through the Needs Assessment, the JCPC identified issues and factors which have an influence and impact upon delinquent and at-risk youth, and their families in the county. Further, the JCPC has identified the strategies and evidence supported services most likely to reduce/prevent delinquent behavior.

Items checked below have been completed within the current fiscal year.

1. 🔼 Data Review including:
Prior FY Juvenile Risk/Needs Assessments – Elevated Factors & Comparisons For the County 14-15 Data Report, see Appendix A
, see passanti
Other Community Data – Sources:
— outer community Data – Sources:
2. Resource Assessment – continuum of local services available for
Provention, urversion, intervention, and dispositional attachment in a
For the Resource Assessment, see Appendix B
3. A Gans in the Service Continuum to the
3. Saps in the Service Continuum – limited program capacity or availability
issues in the local service continuum used to inform needed services published in the annual Request for Proposal.
padacined in the annual Request for Proposal.
4. Request for Proposals advantagement
4. Request for Proposals – advertisement of needed services originating
from the preceding process and published for a minimum of thirty (30) days.
5. Screening of submitted program applications and the state of the st
5. Screening of submitted program applications, and determination of which
programs best meet advertised needs, and subsequent recommendations to
County Commissioners for the allocation of Juvenile Crime Prevention funds  For the Rationale for Funding Recommendations, see Appendix C
6. Local monitoring and evaluation of funded programs completed.
△ 30FC Withholing 1001 - Completed and on file with the Area Office for:
Perquimans Restitution/Mentoring Focus; Perquimans Youth Development, STOP/Teen Cour
Six months Measurable Objectives Review
Other JCPC monitoring and review methods — Program reporting at regularly scheduled JCPC meetings.
concedible to a contractings.

# C. Monitoring and Evaluation Report for Existing Programs

In response to the requirements set forth in the legislation governing Juvenile Crime Prevention Councils, monitoring and evaluation of services provided by existing JCPC funded programs has been conducted. Each program (component) funded in the past year by the JCPC has been monitored and monitoring results and program performance outcomes were considered in making funding allocation recommendations.

Program Name	Monitoring Issues Cited Y/N	# Projected to Serve current FY	# Served First Six Months	Program Issues w/ Service Statistics or Measurable Objectives
Social Thinking Options (STOP)	No	20	10	None; program referrals will likely
Teen Court	No	15	3	increase later in the yr.
Restitution and Community Service	No	12	4	None Recommend reducing service stats and
Mentoring Focus	No	15	9	budget due to low refs. None

# D. Therapeutic Services and Dispositional Options

Only therapeutic programs adhering to the highest level of evidencesupported practice proportionate to capacity and level of funding, or dispositional options and structures prioritized for preventing and reducing juvenile crime and/or gang involvement are recommended for funding.

Evidence-Supported/ Therapeutic Services Program Name/Type Social Thinking Options - Social Skills Restitution/Community Service Mentoring Focus - Group Mentoring	Delinquency Prevention Structures/Strategies Program Name/Type Teen Court
--	---

#### NEEDS ASSESSMENT SUMMARY REPORT 111.

- ı. **Risk Assessment Summary**
- **Needs Assessment Summary** 11.
- Resource Assessment Summary Ш.
- Summary of Gaps and Barriers in the Community Continuum IV. V.
- Proposed Priority Services for Funding

#### Part I. Risk

The JCPC reviewed data gleaned from the Juvenile Risk Assessment instrument administered by Juvenile Court Counselors after juveniles are referred with a complaint alleging that a delinquent act has occurred and prior to adjudication of the juvenile. The Juvenile Risk Assessment is an instrument used to predict the likelihood of the juvenile being involved in future delinquent behavior. For some youth, some of the individual item ratings may be heavily dependent upon information reported by the juvenile or the parent(s). For these items (represented with a star next to them), there is a likelihood of under-reporting the incidence of a particular behavior and the actual incidence may be higher than suggested by these figures. In those cases, the figure should be interpreted as a measure of the minimum level of occurrence.

#### Elevated Risk factors:

- Some substance abuse, assessment needed;
- 2) School behavior problems;
- 3) Rejection by pro-social peers.

#### Part II. Needs

The JCPC also reviewed data gleaned from the Juvenile Needs Assessment instrument administered by Juvenile Court Counselors prior to court disposition of a juvenile and at subsequent 90-day intervals through the period of court supervision. The Juvenile Needs Assessment is an instrument used to examine a youth's needs in the various domains of his life: The Individual Domain, The School Domain, The Peer Domain, and the Community Domain. This instrument was designed to detect service intervention needs as an aid in service planning. As with the Juvenile Risk Assessment, some of the individual item ratings may be heavily dependent upon information reported by the juvenile or the parent(s). For these items (represented with a star next to them), there is a likelihood of under-reporting the incidence of a particular behavior and the actual incidence may be higher than suggested by these figures. In those cases, the figure should be interpreted as a measure of the minimum level of occurrence.

#### Elevated Needs:

- 1) Some delinquent peers;
- 2) School behavior problems;
- 3) Domestic discord;
- 4) Marginal parenting.

#### Part III. Continuum Resource Assessment

The JCPC conducted an assessment to determine local services available to meet the needs of delinquent and at-risk juveniles including those readily available from other funding sources, as well as those currently funded with JCPC allocation and county cash or in-kind match.

# Part IV. Summary of Gaps and Barriers in the Continuum of Services

The JCPC compared the services needed to address elevated Juvenile Risk Factors and Juvenile Needs with services currently available in the community. Services which are currently available from other resources in the community and sufficient to meet the needs of court involved youth or those youth most at risk for court involvement are not prioritized for JCPC funding.

Gaps in the Service Continuum may be a result of limited funding and capacity, geographical or transportation challenges, unwillingness or inability of programs serving general populations to accommodate higher risk juveniles and behaviors, or those gaps that would be created in the continuum if JCPC funding were not appropriated for certain dispositional alternatives, diversion strategies, and evidence supported services directed to juveniles at highest risk of delinquency and/or gang involvement.

- A. List any gaps or barriers other than needed services: No other gaps identified.
- B. List Needed Services Prioritized for Funding: Mentoring, Parenting, Interpersonal Skills, Vocational Skills, Tutoring, Restitution, Teen Court, Psychological Assessments, Counseling, Home-Based Counseling, and Substance Abuse Services.

IV.	Juvenile Crime Prevention Council	Membershin			
·	Perquimans	County	FΥ	2016-17	

Instructions: N.C.G.S. § 143B-846 specifies suggested members be appointed by county commissioners to serve on local Juvenile Crime Prevention Councils. In certain categories, a designee may be appointed to serve. Please indicate the person appointed to serve in each category and his/her title. Indicate appointed members who are designees for named positions. Indicate race and gender for all

Specified Members Name Title Designee Race Gender 1) School Superintendent or designee James Bunch Asst.Supintendent W X 2) Chief of Police n/a Local Sheriff or designee Eric Tilley Sheriff w m 4) District Attorney or designee Kyle Jones ADA w m 5) Chief Court Counselor or designee LaQreshia Bates-Chief f Harley Director, AMH/DD/SA, or designee Tracey Webster SOC Coord f 7) Director DSS or designee Susan Chanev Director w f П 8) County Manager or designee Frank Heath Manager m 9) Substance Abuse Professional n/a 10) Member of Faith Community Rev Ann Vaughan Minister County Commissioner Kyle Jones Commissioner and m Asst DA 12) Two Persons under age 18 vacant (State Youth Council Representative, if available) vacant П 13) Juvenile Defense Attorney n/a 14) Chief District Judge or designee Hon, Meader District Court Judge m Harriss 15) Member of Business Community Deb Burroughs APRC w f 16) Local Health Director or designee Rebecca Cook Triple P Coord f 17) Rep. United Way/other non-profit Latonia Johnson Hopeline b 18) Representative/Parks and Rec. Howard Williams Director w m 19) County Commissioner appointee Gail White Housing Auth Dir w Ŧ 20) County Commissioner appointee Michelle Library w Lawrence/Wonder Lewis 21) County Commissioner appointee Teresa Beardsley STOP/Teen Ct f 22) County Commissioner appointee Donna Jones Mentoring Focus b f П Dir. 23) County Commissioner appointee Markeeta Littlejohn DJJ Ct Counselor f 24) County Commissioner appointee DJJ Intake Eva Anderson b f 25) County Commissioner appointee Ed Hall DJJ b m  $\Box$ 

# VI. County Juvenile Crime Prevention Council Request for Proposals

	Request for Proposa	İs
NCDPS	JCPC Continuation Fund	ing FY 2017-18
Perquimans	\$64160	
County	Anticipated County Allocat	January 12, 2017 ion Date Advertised
ine North Carolina Department of	Dublic Catal Minneys	uveniles in the county hereby publishes t
match rate for ICPC funds commissed.	ther	#1-10 Deginging on or after fully 1 2017 1
will be considered for funding:	roms and possible gaps in the servi	ce continuum, the following program type
All mentoring Services	Restitution/Community Service	Sexual Offender Treatment
Parent/Family Skill Building	☑ Teen Court	☐ Group Home
Interpersonal Skill Building	Psychological Assessments	Temporary Sheller
X Vocational Skills	☑ Counseling	Runaway Shelter
Experiential Skills	M Home Based Family Counseling	
X Tutoring/Academic Enhancement	Crisis Counseling	Specialized Foster Care
Mediation	Substance Abuse Treatment	Temporary Foster Care
As a recult of the Manda A		Juvenile Structured Day
Elevated risk factors for delinquence    School behavior problems	y: Elevated Ne	nat reduce risk, address the needs of juvenile eds for adjudicated juveniles:
2) Rejection by prosocial peers 3) Substance abuse, assessment ne	1) Venoquen	t peer associations havior problems discord
Protective Factors to address risk a Prosocial peers; stable families; sel	ind needs:   efficacy (high level of social skills c	levelopment), and strong school motivation
The web-based program applicated the second state of the second s	ion is available on line at the Dep m?a=000003,002476,002483,0024	artment of Public Safety web-site:
	This esteet Hertiora, Can Dellise Do	ucted on February 10 <sup>th</sup> from 1230 – 330 pm and at 252-355-9013 to register.
Ince applications are completed on pelow. All applications must be prin	line, print the entire application and ited and submitted by the deadline b	submit signed originals per instructions elow to be considered for funding.
Gail White	3 non-profit corporations and loc tional information regarding the a	cal housing authorities will be pplication process: 52426-5663
JCPC Chairperson / or Design information about the grant	nee	7 1 1
Nancy Hodges , Area Co	writing workshop and other techn posultant at 252:947-1565	ical assistance:
The deadline for receiving application	A Section of the sect	τ deliver <u>1</u> application(s) to:
Gail White Hert Hert	ford Housing Authority, 104 White Si ford, NC 27944	reet, gailwh@hotmail.

#### VII. **JCPC Program Enhancement Process**

The Department of Public Safety, in an effort to assist Juvenile Crime Prevention Councils in determining the most effective services and strategies to apply locally has adopted a statewide evaluation method for JCPC funded programs. The Standardized Program Evaluation Protocol (SPEP) allows programs to compare their service type, frequency and duration of services, and risk level of admitted juveniles against results from a meta-analysis of more than 600 programs and services spanning more than thirty years.

Scores have been shared with programs and JCPC members and opportunities for program improvement within the scope of funding and resources available will ensure the highest quality juvenile justice programs are available locally.

Likewise, some programs are largely "settings within which program services are delivered." (Lipsey, 2005). Teen Court, some Residential, or Structured Day services offer vital programming to youth and families and are a necessary part of the service continuum and dispositional alternatives required by legislation.

The JCPC recognizes a combination of these programs may offer the best prevention, diversion and intervention strategies and structures critical to their local service continuum to prevent and reduce delinquency.

#### A. Program Enhancement Plan (PEP)

- Program Enhancement Plans (PEPs) address the areas needing Plans are due to the JCPC March 31st
   Monitoring of the PEP process has been incorporated into the JCPC monitoring/planning processes
   The JCPC will continue to evaluate the effectiveness of funded programs

- through general oversight and support

# Program Enhancement Plan(s)

Services provided by this component include group mentoring, interpersonal and social skills, parental involvement activities, community awareness, and educational/ cultural enrichment opportunities for youth and their families. Perquimans - Mentoring Focus Group Brief Description: Program:

Mentoring and social skills development occur at flexible times including after-school, summer hours and weekends as appropriate. Program (Advisory) scored 68 out of a possible 90 points; 72% POP score.

ategory		Enhancement	Action Steps	Responsible	Comments:
, 1	SPEP	Opportunity	•	Party	
	Score			•	

-	-		2010 1010	いこうこうこうひと	COLUMN CO
r) 	SPEP	Opportunity		Party	
S	Score			•	
Primary	25	None	None, program received the 25	3	New staff to the program. Not
Service			points a mentoring service can		encouraging adding the supplemental
Supplemental			obtain. Do not recommend		at this time.
Services			adding a supplement at this time		
Quality of	4	Improve the	Additional detail in the program	DJ&Consultant	The protocol manual detail is the best
Service		protocol	process section of the manual;		place to focus to obtain the full 20
Delivery		manual to	evaluation process and		points for this section; recent loss of
		receive the	corrective action sections of the		staff was not due to any inconsistency
		full 20 points	manual		in programming.
Amount of	12	Improve the	Attempt to meet best practice for	ra	
Service:	<del></del> -	percentage of	mentoring of 26 weeks and 78		
Duration and		juveniles	hours		
Contact		receiving a			
Hours		full dose of			
···		service if			
		eldissod			
of	17	Continue to	Continue to target higher risk	fQ	
Youth		target higher	juveniles		
***************************************			The second secon		

7

Program has little influence over the risk level of referrals.

8

Risk Level of Youth Total

Program:	Pe	Perquimans - Restitution	itution	THE MALLING AND THE	THE TAX THE TAX TO SERVICE THE TAX THE
Brief Description:	·	The program provides worksite Compensation and/or Commur dispositional order for court ref adjudicated juveniles. Program	The program provides worksite placements, supervision and case management for completion of Victim Compensation and/or Community Service hours that may be required as a condition of a diversion plan/dispositional order for court referred juveniles. Program fills a distinct gap in the service continuum for diadjudicated juveniles. Program scored 46 out of a possible 80 points; or 57%.	on and case manag nay be required as n fills a distinct gap sible 80 points; or 5	The program provides worksite placements, supervision and case management for completion of Victim Compensation and/or Community Service hours that may be required as a condition of a diversion plan/contract or dispositional order for court referred juveniles. Program fills a distinct gap in the service continuum for diverted and adjudicated juveniles. Program scored 46 out of a possible 80 points; or 57%.
Category	SPEP	Enhancement Opportunity	Action Steps	Responsible Party	Comments:
Primary Service Supplemental Services	15	None	None; program received the full score a Restitution service can obtain		Restitution is needed for diversion, Level I & II dispositions. No consideration for changing the Primary Service.
Quality of Service Delivery	4	Improve the protocol manual to receive the full 20 points	Additional detail in the program process section of the manual; evaluation process and corrective action sections of the manual	DJ&Consultant	The protocol manual detail is the best place to focus to obtain the full 20 points for this section; recent loss of staff was not due to any inconsistency in programming.
Amount of Service: Duration and Contact Hours	4	Improve the percentage of juveniles receiving a full dose of service if possible	Attempt to meet best practice for restitution programming; 12 weeks; even if 60 hours is not attainable.	<b>G</b>	Approximately half of all admissions are diverted juveniles; obtaining 12 weeks/60 hours is unlikely for diverted juveniles.
Risk Level of	13	None		THE	Program has little influence over the

	The STOP program is designed to meet the needs of juveniles through individual and group sessions. The focus of these interventions is to identify and redirect behaviors associated with negative thinking, poor impulse control, and negative peer pressure. In addition, STOP has incorporated parental contact and participation components, which increases the parents' involvement and responsibility for their child's progress.	Responsible Comments: Party		STOP Coordinator/ Program Supervisor	Coordinator	Court Counselor Work together to identify participants that will benefit most from services.
Il Thinking Options Program (STOP)	The STOP program is designed to meet the needs of juveniles through indivic these interventions is to identify and redirect behaviors associated with negatinegative peer pressure. In addition, STOP has incorporated parental contact increases the parents' involvement and responsibility for their child's progress	Action Steps		Identify training opportunities; web-based intervention software and programming that is evidence-supported; review quality of services being provided.	Termination will occur after the full dose of service has been delivered and not arbitrarily at the end of the school year.	Most participants are referred Co from DJJ but many are low risk
Perquimans - Social Thinking	STOP program le interventions i ative peer press sases the pareni	Enhancement Opportunity	None	Improve ongoing staff development and training; implement monthly fidelity checks	Provide the full dose of service: 16 weeks and 24 hours	Up to 25 points
Per		SPEP	20	8	ω	10
Program:	Brief Description:	Category	Primary Service Supplemental Services	Quality of Service Delivery	Amount of Service: Duration and Contact Hours	Risk Level of Youth

B. Program Description(s). Additional requirements of the legislation governing the work of Juvenile Crime Prevention Councils includes funding "effective" programs. To that end, the JCPC funds the following programs providing evidence-supported services, strategies, and structures for reducing and preventing juvenile crime and gang involvement:

0 0 0
Skills for improved social/behavioral skills among
court-involved and at-risk juveniles by   nroviding individualized interventions while
focusing on three types of social skills: overt
interaction, social-cognitive, and self-control
skills. In addition, STOP allows youth to
reflect on negative or anti-social thinking that
may have resulted in delinquent behaviors by
providing alternative cognitive and behavioral
skills to bring about desired outcomes
Teen Court is a program where first-time
offenders are sentenced by their peers for
misdemeanor offenses. Offenders accept
responsibility and are held accountable.
Students take the roles of clerks, bailiffs,
attorneys and jurors. Judges / attorneys
volunteer to serve as Teen Court judges. It is
a vehicle for positive peer pressure. Youth
brought before Teen Court as offenders learn
to accept responsibility for their actions, and
they pay back the community through service
and Teen Court duties

	•
	3
_	5

Youth	PCS	Service	Restitution	Restitution   Restitution and Community Service
Development -				programming provides juveniles with the
Restitution & CS		***************************************		opportunity to make amends to those harmed
				by their illegal actions, particularly the
				community as a whole. The juvenile is held
-				responsible for their actions. Juveniles on
				Level I or II disposition and those diverted
				from juvenile court are targeted for services. If
				there are victim losses, the program provides
			***************************************	monetary compensation to victims when
	A THE RESERVE THE PROPERTY OF			ordered
Mentoring Focus	Perquimans	Service	Social	Services provided by this component include
Group	County	•	Skills	group mentoring, interpersonal and social
				skills, parental involvement activities,
				community awareness, and educational/
			<del></del>	cultural enrichment opportunities for youth
				and their families. Social skills development
	<del></del>			occurs at flexible times including after-school,
	THE PROPERTY OF THE PROPERTY O			summer hours and weekends as appropriate
-			TANK OF THE STREET, ST	AND THE PROPERTY OF THE PROPER

Program Funded	Rationale for Funding Recommendation (Check all that apply)
Perquimans Restitution	Meets funding priority 🔯 Compatible with research 🔯 Cost efficient 🔯 Addresses reductions of complaints, violations of supervision & convictions 🔯 Has
& Mentoring Focus	evaluation component  X  Addresses parental accountability     Addresses use of alcohol/controlled substances  X  Addresses restitution to victims  X  Addresses and obtained to victims  X  Addresses
Group	Other Specifically targets adjudicated and divented juveniles Other
	Would increase funding to this service if funds were available
Perquimans Youth	
Development - Social	evaluation component X Addresses parental accountability Addresses use of alcohol/controlled substances Addresses restitution to victims Addresses
Thinking Options &	gang panticipation Other Specifically targets adjudicated and diverted juveniles ( ) Other
Teen Court	Would increase funding to this service if funds were available
	Meets funding priority [ ] Compatible with research [ ] Cost efficient [ ] Addresses reductions of complaints, violations of supervision & convictions [ ] Has
	nent 🗀 Addresses parental accountability 🗀 Addresses use of alcohol/controlled substances 🗀 Addresses restitution to victims 📑 Ad
	gang pantopation
	increase
	Meets funding priority Compatible with research Cost efficient Addresses reductions of complaints, violations of supervision & convictions Has
	nent 🗌 Addresses parental accountability 🔲 Addresses use of alcohol/controlled substances 📋 Addresses restitution to victims 📋 Addresses
	cipation
	Other Const.
THE THE PROPERTY TO THE PROPERTY OF THE PROPER	To this service if tunds were available
	La Meets funding priority La Compatible with research La Cost efficient La Addresses reductions of complaints, violations of supervision & convictions Res
***************************************	evaluation component [ ] Addresses parental accountability [ ] Addresses use of alcohol/controlled substances [ ] Addresses restitution to victims [ ] Addresses
	Sang Panchano.
	norea
	Meets funding priority . Compatible with research . Cost efficient . Addresses reductions of complaints, violations of supervision & convictions .
	nent 🗌 Addresses parental accountability 🕅 Addresses use of alcohol/controlled substances 📋 Addresses restitution to victims 🦳 Add
	gang participation
	Cither Cother
THE RESIDENCE OF THE ASSESSMENT A	[ ] Would increase funding to this service if funds were available
Program Not Funded	Reason for Not Funding (Check all that apply)
	d would fund if resources allowed Does not meet funding priority Not
THE RESERVE OF THE PROPERTY OF	뺾
	Iding priority [ ] Not
American minutes in the second	



107 N. Front Street Post Office Box 7 Hertford, NC 27944

Phone: (252) 426-7010

(252) 426-5564

Fax: (252) 426-3624

#### PERQUIMANS COUNTY TAX DEPARTMENT

May 30, 2017

To: The Perquimans County Board of Commissioners

From: Bill Jennings

Perquimans County Tax Administrator

The Board of Equalization and Review will need to convene at the June 5, 2017 meeting. I have no scheduled appointments at this time. If no appointments are scheduled and no one signs up to speak, I will ask that a motion be made to adjourn the Board of Equalization and Review until the 2018 meeting.

I hope to have the monthly Debt Setoff, Payment, and Garnishment report for you at the meeting. I usually include this report in the agenda packet. Unfortunately, we are experiencing problems with one of the pieces of equipment needed to run that report.

Thank you,

Bill Jennings Perquimans County Tax Administrator

Perquimans County's Vision:

To be a community of opportunity in which to live, learn, work, prosper, and play.



MARY P. HUNNICUTT CLERK TO BOARD

W. FRANK HEATH, III COUNTY MANAGER

# PERQUIMANS COUNTY BOARD OF COMMISSIONERS

P.O. BOX 45 HERTFORD, NORTH CAROLINA 27944 TELEPHONE: 1-252-426-7550 T. KYLE JONES
CHAIRMAN

FONDELLA A. LEIGH
VICE CHAIR

JOSEPH W. HOFFLER
EDWARD R. MUZZULIN
WALLACE E. NELSON
CHARLES WOODARD
W. HACKNEY HIGH, JR.,
COUNTY ATTORNEY

Resolution of Support for Adequate Funding to meet the Mental Health, Intellectual and Developmental Disabilities and Substance Use Disorder Service Needs for Citizens of Perquimans County

WHEREAS, Perquimans County knows that citizens dealing with mental illness and substance use disorders can achieve recovery with the appropriate services and supports and that citizens with intellectual and developmental disabilities can live productive lives in our communities with similar services and supports; and

WHEREAS, the funding needed for such services and supports is increasing due to North Carolina's increasing population and the opioid epidemic in our State; and

WHEREAS, Perquimans County is a member of Trillium Health Resources, a twenty-four county LME/MCO serving eastern North Carolina; and

WHEREAS, in accordance with the intent of the NC General Assembly and the NC Department of Health and Human Services, the Board of Trillium Health Resources has developed and is implementing a robust reinvestment plan to use savings that is benefiting the citizens of Perquimans County with such enhancements as accessible playgrounds, Access Point Kiosks, and new evidenced-based services; and

WHEREAS, the North Carolina General Assembly has made significant budget reductions in State funding for the past two years; and

WHEREAS, the formula used to allocate the reduction statewide in the current fiscal year was based on 2015 information which has resulted in a disproportionate reduction to Trillium Health Resources; and

WHEREAS, these budget reductions can no longer be absorbed by Trillium Health Resources without jeopardizing services to Perquimans County citizens, negatively impacting the lives of people in need of service as well as potentially impacting the local economy through job loss;

NOW, THEREFORE BE IT RESOLVED that we, the Perquimans County Board of Commissioners do hereby request that the North Carolina General Assembly:

- Maintain full State funding for mental health, developmental disabilities and substance abuse services without further reductions; and
- Allow Trillium Health Resources to continue to use its savings to reinvest in enhanced services in our communities rather than having to use that funding to replace State budget reductions; and
- Modify the formula by which any future reductions in funding are allocated, if such reductions must be made, to ensure the reduction is fairly distributed statewide.

ADOPTED this 3rd day of April , 2017.

T. Kyle Jones, Chairman

Perquimens County Board of Commissioners

ATTEST:

Mary P. Hunnieutt

Perquimans County's Vision:

To be a community of opportunity in which to live, learn, work, prosper and play.

#### Mary Hunnicutt

From: Sent:

To:

Brandi Jordan <br/>
<br/>
bjordan@accog.org><br/>
Wednesday, May 31, 2017 2:34 PM<br/>
mhunnicutt@perquimanscountync.gov

Subject:

nursing home CAC

#### Mary-

Just wanted to touch base with you about the CAC boards. The ACH board currently has no vacancies. The NH board has three. I met with them today and Metta Davenport informed me that she will likely be resigning in the very near future, which will take the board membership down to one person (Joan Mansfield). I was wondering if the Board of Commissioners had considered looking into joining the two boards and making one Joint CAC. Joint boards cover both NH and ACH. It may be beneficial to look at this, as you would only need 6 members to make a full Joint board per G.S. 131D-31 (<a href="http://www.ncleg.net/EnactedLegislation/Statutes/HTML/BySection/Chapter 131D/GS 131D-31.html">http://www.ncleg.net/EnactedLegislation/Statutes/HTML/BySection/Chapter 131D/GS 131D-31.html</a>)

Please let me know your thoughts. Certainly if you need more information from me or if your Board members would like for me to provide more information at an upcoming meeting, please let me know.

#### Brandi

Brandi Jordan, MSW
Region R Long-Term Care Ombudsman
Albemarle Commission
bjordan@accog.org
252.426.5753 x 225 (O)
252.426.8482 (F)





#### PROPOSED AMENDMENT NO. 2

# Change the following under ARTICLE VI. EMPLOYEE BENEFITS

Section 2. Group Health, Dental and Vision Insurance

#### Section 2. Group Health, Dental and Vision Insurance

The County provides group health, dental and visual insurance programs for full-time and parttime employees and their families as specified under the terms of the group insurance contract.

The County pays the entire cost of health and dental insurance for full-time employees and part-time employees who qualified under the Affordable Care Act by working the required hours. Effective July 1, 2015, the County will comply with the Affordable Care Act by providing health insurance for all employees expected to work 30 or more hours per week for three or more months. Full-time employees may, if they so desire, purchase available group health, dental and/or vision coverage through the County for qualified dependents within the stipulations of the insurance contract. Employees will pay the amount stipulated by the County for their qualified dependents.

Information concerning cost and benefits shall be available to all employees from the Human Resources Office.

#### Retiree Health Insurance

The County will provide medical and dental insurance coverage up to age 65 for retirees, <u>hired prior to June 5, 2017</u>, from Perquimans County with 20 continuous years of service with Perquimans County who are eligible for an unreduced service retirement benefit from the Local Government Retirement System. <u>Employees hired June 5, 2017 or after, will not be eligible for this employee benefit.</u>

# AMENDMENT #2 TO AGREEMENT FOR PROFESSIONAL SERVICES

This Amendment is made to the original Agreement dated August 4, 2014 between L.E. Wooten and Company d/b/a The Wooten Company ("CONSULTANT") and Perquimans County ("CLIENT").

- In accordance with Exhibit A, Section 2.0 "Compensation" of The Agreement, this Amendment is for time, travel and efforts applied to the Jacksen Cayce O'Keefe-Tillett case that failed under the 2014 NCHFA Single Family Rehabilitation Loan Pool Program (SFRLP).
  - a. The Jacksen Cayce O'Keefe-Tillett case failed when the applicant opted-out of the program. A total of \$1,789.00 in soft cost funds were invoiced by The Wooten Company and requisitioned from NCHFA before the case failed. As required when a case fails, the County refunded NCHFA the full amount requisitioned (\$1,789.00). In turn, the NCHFA granted the County \$895.00 out of their "Failed Unit" Administration funds to cover 50% of the cost incurred by the County. The remaining \$894.00 was written off by The Wooten Company.
- Compensation is requested in the amount of Eight Hundred Ninety-five and 00/100 dollars (\$895.00). Sufficient NCHFA Administration, "Failed Unit", funds were granted to the County to cover this request.
- 3. Terms and Conditions

The Terms and Conditions of the original Agreement will apply to this Amendment.


AGREED: Annh Heath Perquimans County


5/26/17 Date Amos L. "Bucky" Moore, Jr. //
President

The Wooten Company

Date 5/23/2017







May 23, 2017

Mr. Frank Heath, County Manager Perquimans County PO Box 45 128 N. Church Street Hertford, NC 27944

Re: Agreement for Professional Services

Perquimans County

Essential Single-Family Rehabilitation

Loan Pool Program FY17

ESFRLP1719

Dear Mr. Heath:

Please find enclosed duplicate copies of the Agreement for Professional Services between Perquimans County and The Wooten Company. Both copies have original signatures provided by our company and have been tabbed at signature and date points for the County's convenience. After the County's review and approval, please execute both the Agreements, retain one original for your program files and send the other original to our office.

We appreciate the opportunity to work with you. If you have any questions, do not hesitate to call us at (252) 757-1096.

Sincerely,

THE WOOTEN COMPANY

Brendan Nolan, Project Manager

Enclosures

Gary Hartong, PE, Vice President, The Wooten Company C:

files

301 West 14th Street Greenville, NC 27834

252,757,1096 lax 252,757,3221

# AGREEMENT FOR PROFESSIONAL SERVICES PERQUIMANS COUNTY ESFRLP FY17

This Agreement is made this Company, Inc., d/b/a The ("CONSULTANT") and the Cou	Mooton Commen	2017 between L.E North Carolina ENT").	E. Wooten & corporation,
		,	

- 1. <u>Services</u>: CONSULTANT agrees to perform Basic Services and (if properly requested in writing) Additional Services at the rates and in the manner described in the Scope of Work, attached hereto as Exhibit A, which is hereby incorporated as if fully set forth herein.
- Authorization: CLIENT authorizes CONSULTANT to begin performing these SERVICES upon the execution of this Agreement.
- 3. Payment of Invoices: CONSULTANT will submit invoices to CLIENT based on hourly or cost plus rates or, if the Services are being performed on a lump sum basis, based upon CONSULTANT's estimate of the proportion of the total services actually completed during the billing period. CLIENT recognizes that timely payment is a material part of this Agreement. Each invoice is due and payable within thirty (30) calendar days of the date of the invoice. CLIENT will pay an additional charge of one and one-half percent (18% annually) per month not to exceed the maximum rate allowed by law for any payment received by CONSULTANT more than thirty (30) calendar days from the date of the invoice.
- 4. <u>Disputed Invoices</u>: If CLIENT disputes any part of an invoice, CLIENT will notify CONSULTANT in writing of such dispute within thirty (30) days of the date of such invoice. If CLIENT fails to notify CONSULTANT as required above, CLIENT waives any and all claims, rights and defenses related to the work covered by such invoices. CLIENT will pay when due that portion of invoice, if any, not in dispute. If CLIENT fails to pay any undisputed invoiced amounts within thirty (30) calendar days of the date of the invoice, CONSULTANT may suspend its performance or terminate this Agreement without incurring any liability to CLIENT and without waiving any other claim against CLIENT. All time spent and expenses incurred, including any attorney's fees, in connection with the collection of any delinquent amount will be paid by CLIENT to CONSULTANT per CONSULTANT's standard fee rates.
- 5. <u>Subconsultants/Subcontractors</u>: CLIENT understands and agrees that CONSULTANT may hire subconsultants/subcontractors to assist in the performance of the Services. None of the work or services covered by this Agreement shall be subcontracted without the prior written approval of the CLIENT. If CLIENT has objections to CONSULTANT'S selected subconsultant/subcontractor, CLIENT shall provide prompt written notice to CONSULTANT to address or resolve concerns.
- 6. <u>Standard of Care</u>: **CONSULTANT provides no express or implied warranties or guarantees of any kind**. CONSULTANT only agrees that the standard of care for all Services performed or furnished by CONSULTANT under this Agreement will be the care

and skill ordinarily used by members of CONSULTANT's profession practicing under similar circumstances at the same time..

- 7. <u>Claims for Consequential Damages:</u> CONSULTANT and CLIENT waive consequential damages, including lost profits, for claims, disputes, or other matters in question arising out of or relating to this Agreement. This mutual waiver is applicable, without limitation, to all consequential damages due to either party's termination in accordance with Paragraph Twenty-Four herein.
- 8. Notification of Breach or Delay: CLIENT shall provide prompt written notice to CONSULTANT if CLIENT becomes aware of any fault, defect or delay in the CONSULTANT's work or the work of any subcontractor or subconsultant, including any error, omission or inconsistency in such work or any alleged breach of contract by CONSULTANT. The failure of CLIENT to provide such written notice within ten (10) business days from the time CLIENT became aware of, or should have become aware of, the fault, defect, error, omission, inconsistency or breach, shall constitute a waiver by CLIENT of any and all claims against CONSULTANT arising out of such fault, defect, delay, error, omission, inconsistency or breach.
- 9. <u>Certifications:</u> CONSULTANT shall not be required to sign any documents, no matter by whom requested, that would result in CONSULTANT having to certify, guarantee or warrant the existence of conditions whose existence CONSULTANT cannot ascertain. CLIENT agrees not to make resolution of any dispute with CONSULTANT or payment of any amount due to the CONSULTANT in any way contingent upon CONSULTANT's signing any such certification or document.
- 10. <u>Contractor's Work</u>: CONSULTANT shall not supervise, direct, or have control over any Contractor's work, nor shall CONSULTANT have authority over or responsibility for the means, methods, techniques, sequences, procedures, safety policies or practices selected by any Contractor. Likewise, CONSULTANT shall have no responsibility or liability for jobsite safety or any failure of any Contractor to comply with plans, specifications, laws, regulations, or other documents applicable to Contractor's Work.
- 11. <u>Project Site</u>: Should CLIENT not be owner of the project site, then CLIENT agrees to notify the Owner(s) of the potential for unavoidable alteration of Owner's property and to indemnify and defend CONSULTANT against any claims by the Owner or persons having possession of the site through the Owner which are related to such alteration or damage.
- 12. <u>Buried Utilities</u>: CLIENT, to the extent of its knowledge, will furnish to CONSULTANT best available information identifying the type and location of utilities and other man-made objects beneath the surface of the project site.
- 13. <u>Documents and Records</u>: The CLIENT will furnish or cause to be furnished to the CONSULTANT such reports, data, studies, plans, specifications, documents and other information deemed necessary by the CONSULTANT for proper performance of the CONSULTANT's services. The CONSULTANT may rely upon the documents so

provided in performing the services required under this Agreement; provided, however, that the CONSULTANT assumes no responsibility or liability for their accuracy. All documents, including, but not limited to, maps, drawings, specifications, reports, logs, field notes, laboratory test data, calculations and estimates, prepared by the CONSULTANT pursuant to this Agreement ("Records"), shall be the CONSULTANT's sole property. Upon execution of this Agreement, the CONSULTANT grants to the CLIENT a nonexclusive license to reproduce the CONSULTANT's records solely for purposes of the Project, provided that the CLIENT shall comply with all obligations, including prompt payment of all sums when due, under this agreement. The CLIENT agrees that all documents of any nature furnished to the CLIENT's agents or designees, if not paid for, will be returned upon demand and will not be used by the CLIENT for any purpose whatsoever. The CONSULTANT agrees that if it is adjudged in default of this Agreement, the foregoing license shall be deemed terminated and replaced by a second, nonexclusive license permitting the CLIENT to authorize other similarly credentialed professionals to reproduce and, where permitted by law, to make changes, corrections or additions to the Records solely for purposes of completing, using and maintaining the Project. The CLIENT shall be permitted to authorize the Contractors, Subcontractors, Sub-subcontractors and material or equipment suppliers to reproduce applicable portions of the Records appropriate to and for use in their execution of the work by license granted above. The CLIENT further agrees that under no circumstances shall any documents produced by the CONSULTANT pursuant to this Agreement be used at any location or for any project not expressly provided for in this Agreement without the CONSULTANT's prior written permission. Any use of the Records beyond the purpose for which they were created without CONSULTANT's written authorization will be at CLIENT's sole risk, and CLIENT shall indemnify, defend and hold harmless CONSULTANT against any and all claims, lawsuits, damages, expenses, penalties, fines, costs or other liabilities arising out of or resulting from such use. CONSULTANT will retain these Records for a period of five (5) years following completion of this project. During this time, CONSULTANT will reasonably make available the records to the CLIENT. CONSULTANT may charge a reasonable fee in addition to its professional fees for retrieving or copying such records. CLIENT shall rely only on hard copies of documents provided by CONSULTANT, and waives any claim against CONSULTANT for discrepancies between electronic versions and hard copies of documents.

- 14. Opinion of Cost: Since CONSULTANT has no control over the cost of labor, materials, equipment of services furnished by others, or over methods of determining prices, or over competitive bidding or marker conditions, any and all opinions as to costs rendered hereunder, including but not limited to opinions as to the costs of construction, remediation and materials, are opinions only. CONSULTANT cannot and does not guarantee the proposals, bids or actual costs will not vary significantly from opinions of probable cost prepared by it. If at any time CLIENT wishes greater assurances as to the amount of any cost, CLIENT shall employ an independent cost estimator to make such determination. Services required to bring costs within any limitation established by CLIENT will be paid for as additional services hereunder by CLIENT.
- 15. <u>Change Orders</u>: CONSULTANT will treat as a change order any written order (including directions, instructions, interpretations or determinations) from CLIENT which

request changes in the Services. CONSULTANT will give CLIENT written notice within ten (10) days of the change order of any resulting increase in fee. Unless CLIENT objects in writing within five (5) days, the change order becomes a part of this Agreement.

- 16. <u>Third-Party Rights</u>: This agreement is solely for the benefit of the parties hereto and nothing herein, express or implied, is intended to confer any right or remedy on any person other than CLIENT and CONSULTANT.
- Safety: CONSULTANT shall not be responsible for Site safety and shall have no right or obligation to direct or stop the work of CLIENT's contractors, agents, or employees.
- 18. Force Majeure: CONSULTANT and CLIENT shall not be responsible to one another for any delays, damages, costs, expenses, liabilities or other problems that may arise as a result of a force majeure. A "force majeure" is defined as any event arising from causes beyond the reasonable control of CONSULTANT and/or CLIENT, including but not limited to fire, flood, unusual inclement weather, acts of God, civil strikes or labor disputes, riots, acts or failures of government.
- 19. <u>Limitation of Liability</u>: CONSULTANT's liability to CLIENT for any and all claims (including, but not limited to, claims for negligence, breach of contract, breach of warranty, strict liability, errors and omissions), losses, expenses, or damages arising out of related to this Agreement shall not exceed \$50,000 or to the fee paid to CONSULTANT under this Agreement, whichever is greater.
- 20. Indemnity: CLIENT shall, to the fullest extent permitted by law, indemnify and hold harmless the CONSULTANT from and against any and all claims, liabilities, losses, damages, costs or expenses, including, without limitation, awards, fines, damages or judgments arising out of or relating to, any or all of the following: (a) any inaccurate, insufficient or incomplete information provided to CONSULTANT by CLIENT and any and all actions, advice, decisions or judgments made or recommended by CONSULTANT in reliance on such information; (b) any events, problems or circumstances arising out of or related to CLIENT's negligence or breach of this Agreement; (c) any and all claims or liabilities resulting from CLIENT's (or CLIENT's agents, employees or representatives) violation of federal, state or local statutes, regulation ordinances, including but not limited to, statutes, regulations and ordinances related to the handling, removal, disposal, treatment, or transportation of hazardous substances or constituents; (d) all claims and liabilities resulting from or related to Site conditions or hazardous substances or constituents introduced at the Site by any person or entity other than CONSULTANT; and (e) any claim or lawsuit against CONSULTANT arising out of or in any way related to materials, elements, hazardous substances or constituents at or from the CLIENT's facility, including, but not limited to any claims of injuries, illness or disease from such materials, elements, hazardous substances or constituents.
- Hazardous Substances and Constituents. The CLIENT agrees to advise the CONSULTANT upon execution of this Agreement of any hazardous substances or any

condition existing in, on or near the Project Site presenting a potential danger to human health, the environment or equipment. The CLIENT agrees to provide continuing information as it becomes available to the attention of the CLIENT in the future. By virtue of entering into this Agreement or of providing services hereunder, the CONSULTANT does not assume control of, or responsibility for, the Project Site or the person in charge of the Project Site or undertake responsibility for reporting to any federal, state or local public agencies, any conditions at the Project Site that may present a potential danger to the public, health, safety or environment except where required of the CONSULTANT by law. The CLIENT agrees to notify the appropriate federal, state or local public agencies as required by law, of any information that may be necessary to prevent any danger to health, safety or the environment.

22. Representatives and Notices: On behalf of CONSULTANT, only the following individuals have authority to modify or alter the terms and conditions of this agreement:

Amos L. Moore, Jr. – President Gary D. Hartong – Vice President Ralph Mobley – Secretary/Treasurer

All notices required pursuant to this agreement shall be given in writing, shall be sent via facsimile, certified registered mail, or by a national courier service to the individuals and addresses set forth below.

Notices to CONSULTANTS shall be sent to: Bren

Brendan T. Nolan The Wooten Company 301 West 14<sup>th</sup> Street

Greenville, NC, 27834

Notices to CLIENT shall be sent to:

Frank Heath

Perquimans County

PO Box 45

128 N. Church Street Hertford, NC 27944

- 23. <u>Assignment/ Status</u>: The CLIENT will not delegate, assign, sublet, or transfer any interest in this Agreement without the written consent of CONSULTANT. CONSULTANT will not assign or transfer its interest in this Agreement without the written consent of CLIENT. CONSULTANT is an independent contractor and not the agent or employee of CLIENT.
- 24. <u>Termination</u>: Either party may terminate the Services with or without cause upon thirty (30) days advance written notice. If CLIENT terminates without cause or if CONSULTANT terminates for cause (including failure of CLIENT to pay invoices in a timely fashion), CLIENT will pay CONSULTANT costs incurred, non-cancelable commitments, and fees earned to the date of termination and through demobilization, including any cancellation charges of vendors and subcontractors, and all demobilization costs.

- 25. <u>Community Relations</u>: CONSULTANT acknowledges that CLIENT or its designated representative shall be responsible for handling public and community relations activities concerning the Scope of Work undertaken pursuant to this Agreement. Except for statements made by CLIENT or statements contained in any report CLIENT makes which becomes public, CONSULTANT shall not refer to CLIENT in any advertising or public announcement without CLIENT's prior written consent.
- 26. <u>Severability</u>: If any of the provisions contained in this agreement are held illegal, invalid or unenforceable, the enforceability of the remaining provisions shall not be impaired thereby. The Court shall instead reform or replace any void or unenforceable provision with a valid and enforceable provision that gives meaning to the intention of the provision or shall strike the provision from the agreement.
- 27. <u>Survival</u>. All obligations arising prior to the termination of this Agreement and all provisions of this Agreement allocating responsibility or liability between the CLIENT and the CONSULTANT shall survive the completion of the services and the termination of this Agreement.
- 28. <u>Complete Agreement</u>: The Parties acknowledge this Agreement, including the Scope of Work attached hereto constitutes the entire Agreement between them. Unless stated otherwise in this Agreement, this Agreement may not be modified except in a writing signed by both parties.
- 29. <u>Applicable Law</u>. This agreement shall be construed and enforced in accordance with the laws of the State of North Carolina, excluding only its conflict of laws principles.

This space intentionally left blank.

CLIENT: PERQUIMANS COUNTY	CONSULTANT: L. E. WOOTEN & COMPANY (dba) THE WOOTEN COMPANY
BY:	BY: Showed
Name: Frank Heath	Name: <u>Amos L. "Bucky" Moore, Jr.</u>
Title: County Manager	Title: President
Date:	Date: 5/23/2017
ATTEST:	,
Ву:	
Printed Name: Mary P. Hunnicutt	<u> </u>
Title: Clerk to the Board	_
(SEAL)	
APPROVED AS TO FORM AND LEGAL SUFF	FICIENCY:
W. Hackney High, Jr., County Attorney	
PRE-AUDIT CERTIFICATION: This instrument has been pre-audited as require Fiscal Control Act.	red by the Local Government Budget and
Tracy Mathews, Finance Officer	

#### EXHIBIT A Scope of Work NCHFA 2017 ESFRLP Program

#### SCOPE OF SERVICES

The Consultant will provide technical services and administrative assistance for a \$175,000 North Carolina Housing Finance Agency (NCHFA) FY 2017 Essential Single Family Rehabilitation Loan Pool (ESFRLP) Grant and associated membership in the North Carolina Housing Finance Agency (NCHFA) FY 2017 Essential Single Family Rehabilitation Incentive Pool. The program consists of the rehabilitation of five (5) homes occupied by low and moderate income homeowners with the potential for additional homes to be added if scheduled unit completion and expenditure thresholds are met and incentive pool funds are available.

#### 1.1 Administration

Consultant will provide general management/ oversight/ coordination of the ESFRLP Project. Activities include project setup, project-related outreach, eligibility determination reviews and recommendations, public information, coordination of loan document execution, and project monitoring including preparation of NCHFA-required unit reports.

#### 1.2 Service Delivery

Consultant will provide technical services directly associated with the rehabilitation of eligible units. Such services will include:

- 1.2.1 Outreach and intake associated with eligible homes.
- 1.2.2 For homes approved by the Client, preparation of work write ups and cost estimates on selected homes.
- 1.2.3 Preparation of project related documents and forms including Housing Rehabilitation Contractors Handbook.

- 1.2.4 Preparation of bid packages, attendance at bid openings and preparation of a recommendation of award to Client staff.
- 1.2.5 Provide draft construction contract.
- 1.2.6 Attend pre-construction conferences with contractor and homeowner.
- 1.2.7 Conduct site specific environmental review for each eligible home.
- 1.2.8 Provide construction observation, appropriate to the stage of rehabilitation, prepare change-orders if necessary and prepare request for checks for partial and final payments to contractors.
- 1.2.9 Conduct post construction conference with homeowner and contractor.
- 1.2.10 Maintain rehabilitation files.
- 1.3 Services Provided by the Client
  - 1.3.1 Designate a person to act as Client's representative with respect to this work performed. Such person shall have complete authority to transmit instructions, receive information, interpret and define Client's policies.
  - 1.3.2 Provide Consultant with lists of Client approved applicants and contractors.
  - 1.3.3 Construction contract signatures and execution of all construction and loan related documentation.
  - 1.3.4 Recordation, including fees, title insurance, legal fees and loan closings will be provided by Client designated staff. Compensation for these services will be provided at the rates indicated in the Client's application for funding and the grant agreement with NCHFA.

#### 2. COMPENSATION

Compensation per unit treated for the above mentioned scope of services will not exceed Eight Thousand Dollars (\$8,000) per unit, without permission of the Client. Initial contract amount will be Forty Thousand Dollars (\$40,000) for a total of five (5) units with automatic contract increases of Eight Thousand Dollars (\$8,000) per unit for each additional unit.

#### METHOD OF PAYMENT

Payments will be requested in accordance with the provisions of the NCHFA ESFRLP17 Program Administrator's Manual, March, 2017. Monthly invoices will be submitted to the Client based upon work accomplished during the invoice period.

#### 4. TIME OF PERFORMANCE

Service provided herein will be completed no later than June 30, 2020 per the Member's Funding Agreement, unless an extension is approved by NCHFA.

#### 5. ADDITIONAL SERVICES

In the event that the Client desires additional services whose cost is in excess of the maximum compensation payable provided for here above, a written amendment to this Agreement may be negotiated, mutually agreeable to both parties, to increase the maximum compensation payable. Compensation for additional services will be in accordance with Exhibit B - Schedule of Fees.

#### **EXHIBIT B**

# THE WOOTEN COMPANY SCHEDULE OF FEES ENGINEERING COST BREAKDOWN HOURLY RATES FOR WAGE CATEGORIES

Wigner Outs and	Hourly Billing
Wage Category Engineer I	Rate
	\$ 84
Engineer II	\$ 103
Engineer III	\$ 133
Engineer IV	\$ 180
Architect II	\$ 123
Designer I	\$ 63
Designer II	\$ 77
Designer III	\$ 99
Designer IV	\$ 123
Landscape Designer II	\$ 92
Construction Admin I	\$ 81
Construction Admin II	\$ 132
Construction Admin III	\$ 180
Inspector I	\$ 67
Inspector II	\$ 75
inspector III	\$ 85
Survey Technician	\$ 55
Survey Field Supervisor	\$ 80
Project Surveyor	\$ 97
Surveyor Project Manager	\$ 135
GIS Analyst III	\$ 99
Community Development Specialist II	\$ 81
Housing Rehabilitation Specialist	\$ 81
Project Assistant	\$ 70
Project Coordinator	
Reimbursables: Mileage will be billed at the current IRS Standar Mileage Rate, Subcontracted Services and other expenses at co. 10%.	\$ 104 rd st plus

The Wooten Company makes annual adjustments on July 1st. The above hourly rates reflect current rates for the period through June 30, 2017. Hourly billing rates (per diem rates) will change effective July 1, 2017 to reflect Direct Payroll Costs (salaries) being paid at that time.

Grant Number: ESFRLP1719

### Certification of Eligibility

This form must be attached and made a part of all contracts obligated by grantees and paid with HOME funds.


		· · · · · · · · · · · · · · · · · · ·
By entering into this contract, the Contractor interest in the contractor's firm is a person 5.12 (a)(1) or to participate in HUD program the Davis-Bacon Act.	or certifies that n or firm ineligible ns pursuant to 2	either it (nor he or she) nor any person or firm who has an to be awarded Government contracts by virtue of 29 CFR 4 CFR Part 24 or, if applicable by virtue of Section 3 (a) or
No part of this contract shall be subcontract virtue of 29 CFR 5.12 (a)(1) or to participate Section 3 (a) or the Davis-Bacon Act.	ted to any perso e in HUD progra	n or firm ineligible for award of a Governmental contract by ms pursuant to 24 CFR Part 24 or, if applicable by virtue of
The penalty for making false statements is	prescribed in the	e U.S. Criminal Code, 18, U.S.C. 1001 and 18 U.S.C. 1010.
Name of Firm:	L. F. Wooten	R Company, DBA The Wooten Company
		a Company, DBA THE WOOTER Company
Address of Firm	120 North Boy	for Avenue Dulata No. once
	120 1101111 009	lan Avenue, Raleigh, NC 27603
Date: 5/23/2017		
Name and Title of Signatory:	Amno I *Buel	
	AITIUS E. DUCK	ry" Moore, Jr., President
Signature:	<del></del>	
	1 dan 7	en 1
Federal Identification Number or Social		morely
Security Number:	56-0509703/	CAGE Code oB8♥9
		and the State of North Carolina Debarred Vendors List ed and the above contractor or subcontractor has been project. (A dated printout from the websites must be
a. Date Checked:	-	
h Cinnel City		
b. Signature of Verifying C	Officer	
c. Title of Verifying Officer	· · · · · · · · · · · · · · · · · · ·	

Grantee: Perquimans County

Project Name: Essential Single-Family Rehabilitation Loan Pool

L.E. Wooten & Company Dba The Wooten Company

Page 14

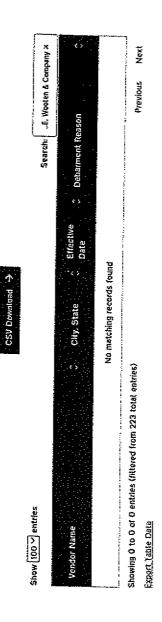


Home .. North Corotina Debarred Vendors

# North Carolina Debarred Vendors

The following is a list of vendors debarred from doing business with the State of North Carolina.

Revised: 2/17/2017



CONCOLUMNING WAS CAMPAGED



Irvington Beauty Supply	Irvington. NJ	9/18/2008	NC E-Procurement Foe Default
J & L Faads, Inc.	Yemple Terrance. FL	6002/11/5	Contract Detautt
J. B. Battle Uniform Company	Oktahoma City, OK	5/20/2005	NC E-Procurement Fee Default
J. Dorn & Associates, Inc.	Woodstock, GA	9/14/2016	NC E-Procurement fee Default
JE Management Group	Cordele GA	7/21/2011	Contract Default
Jordan Lumber Company	Kingfield, ME	2/5/2010	NC E-Procuroment Fee Default
K&K Associates LLC of Indiana	Chkago Heights, It	9/14/2015	NC E-Procurement Fee Cafault
Kemicat-Lubricants, Inc.	Richmand, VA	9/14/2016	NC E-Procurement Fee Defautt
Knight Bros.	Salt Lake City, LT	3/18/2010	NC E-Procurement fee Default Contract Default
Laine Communications	Knoxville. FX	6/21/2007	NC E-Procurement Fee Defautt
LET US PRODUCE	Norfolk, VA	8/26/2010	NG G-Procurement Fee Default
Lifestyle Landscaping	Hickory, NC	9/14/2016	NG E-Procurement Fee Default
Lincoln Provisions		9/24/2012	NC E-Procurement For Dalault
		1100161111	Alf. Salectord Lev. Dofaut

D - A C MD I North Carolina Debayred ... x

L.E. Wooten & Company Dba The Wooten Company

L.E. Wooten & Company Dba The Wooten Company

.:68		
įΩ.		
7.5		
<b>100</b>		
9		
<b>3</b>   1		
-32		
A27398		
7		
A 250		
144		
1		
Gial		
-3% 2002		
$\sum_{i=1}^{n} c_i$		

Contract Default  NC E-Procurement Fee Default  NC E-Procurement Fee Default
NC E-Procurement Fee Default NC E-Procurement Fee Default
NC E-Procurement Fee Default
NG E-Procurement Fee Default
Contract Default
NG E-Procurement Fee Default
Other
Other
Contract Default
Previous 1 2 3 Next
Con Oth



Share this page: (f) Escaback (w) Joilter

NE http://ncsdminnc.gov/government-agencies/procurentent/contracts/debarred-vendors

Government Agencies V Advacacy V News W About DOA V

D - A C NE | North Cardlina Debarred ... ×

Dba The Wooten Company L.E. Wooten & Company



#### 2017 MEMORANDUM OF PARTICIPATION FOR SEPARATION ALLOWANCE BENEFIT

COUNTY: Terquinalis County	
MAILING ADDRESS: P.O. Box 45	
CITY: Hertford	ZIP CODE: 27944
NAME: Frank Heath	
TITLE: County Manager	
<b>PHONE</b> #: ( 252 ) <u>426-8484</u>	
EMAIL ADDRESS: frankheath@perquimanscount	Ync.gov
On behalf of the unit government noted above, we agree to engi- LLC to prepare the disclosures required under GASB Statement Allowance for Law Enforcement Officers.	age Cavanaugh Macdonald Consulting, ant No. 73 for the Special Separation
I have read the terms listed on the cover memorandum that outling related to reporting requirements under GASB Statement Not determine at any point that we do not want to continue our particle we will notify Cavanaugh Macdonald Consulting by letter of our requires a considerable amount of additional work. In order to consulting, CMC will need to receive all requested informations.	73. Should my unit of government ipation in the Actuarial Study Program, ir desire to cancel. The new standard
I understand that we will be billed directly by Cavanaugh Mac the actuarial report will be emailed to our office by Cavanaugh Ma	and in A. W. and A. S. A.
By signing this document I have accepted the terms and condition and agree to pay Cavanaugh Macdonald Consulting upon the control of the cont	ons outlined in the cover memorandum pletion of all work.
Signed this 5th day of June , 2017.	
(SIGNATURE)	
County Manager	
(TITLE)	

Cavanaugh Macdonald Consulting, LLC 3550 Busbee Parkway, Suite 250, Kennesaw, GA 30144 NCSSALEO@CavMacConsulting.com

#### Mary Hunnicutt

From: Willis, Angela <angela.willis@ncdenr.gov> Sent: Wednesday, May 31, 2017 10:57 AM

Howard, Kevin B; Bryant, Elizabeth A; Smith, Jeffrey A.; Greg Bonner, Ellis Lawrence; John To:

Mitchener, Kersey, Patti; Faircloth, Don; Cummings, Ron; Knighton, Anne-Marie;

BARROW, SAM; Scott Sauer; Traci White; Bertie County Commissioners; Robert Outten;

Cc: Rudi Rudolph; Govoni, Daniel

Subject: RE: Coastal Local Government Letter from CRAC Chair Rudi Rudolph - Responses Due

by June 14

Attachments: CRAC Local Government Letter April 2017.doc

Several local governments have submitted Coastal Resources Advisory Council nominations as well as their top coastal issues. If you have not submitted a response to the attached letter sent by the CRAC Chair, please do so by June 14 so responses can be compiled in time for consideration at the Advisory Council's next meeting in July.

Angela Willis, Asst. to the Director NC Division of Coastal Management NC Department of Environmental Quality 400 Commerce Avenue Morehead City, NC 28557 (252) 808-2808 ext. 201

Email Correspondence to and from this address may be subject to the North Carolina Public Records Law and may be disclosed to third parties.

From: Willis, Angela

Sent: Wednesday, April 19, 2017 12:52 PM

Subject: Coastal Local Government Letter from CRAC Chair Rudi Rudolph

Please find attached correspondence from the Chair of the State's Coastal Resources Advisory Council, Greg

"Rudi" Rudolph. Have a great week!

Angela

Angela Willis, Asst. to the Director NC Division of Coastal Management NC Department of Environmental Quality 400 Commerce Avenue Morehead City, NC 28557 (252) 808-2808 ext. 201

Email Correspondence to and from this address may be subject to the North Carolina Public Records Law and may be disclosed to third parties.

## North Carolina Coastal Resources Advisory Council



GREG "RUDI" RUDOLPH CHAIRMAN

SPENCER ROGERS CO- VICE CHAIR

ROBERT OUTTEN CO-VICE CHAIR

JOHN BROOMAN

JETT FEREBEE

JOHNNY MARTIN

BETH MIDGETT

J. MICHAEL MOORE

DAVID MOYE

Kris Noble

KATHLEEN RIELY

TODD ROESSLER

FRANK RUSH

DEBBIE SMITH

DAVE WEAVER

LEE WYNNS

Dear Coastal Local Government,

April 19, 2017

The Coastal Resources Advisory Council (CRAC) works with the Governor and General Assembly appointed Coastal Resources Commission (CRC) to balance and foster the protection and wise development of the State's coastal resources through both planning and regulation. Recent changes codified in State Statutes modified our membership requirements from a total of 45 with discrete geography and expertise requirements to 20 members that are now essentially "at-large". The Statutes also provide more of a "blank canvas" with respect to our role serving the CRC and the Department of Environmental Quality, and how we can aid in the administration of the Coastal Area Management Act (CAMA) in terms of policy and rule-making. To these ends, the CRAC and CRC recently had lengthy discussions on our collective path forward and are respectfully requesting your input related to two important items;

- (1) Wish List What are your local community's two (or more) top coastal issues the CRAC/CRC may be of assistance in coordination with the administrative staff at the N.C. Division of Coastal Management (DCM)? While regulations and permitting are the backbone of the Coastal Management Program, the CRAC and CRC wants to be proactive with respect to your more policycentric issues.
- (2) CRAC Nominations CAMA itself per §113A-101 is a Cooperative State-local program "This Article establishes a cooperative program of coastal area management between local and State governments. Local government shall have the initiative for planning. State government shall establish areas of environmental concern. With regard to planning, State government shall act primarily in a supportive standard-setting and review capacity, except where local governments do not elect to exercise their initiative."

At the present there are 16 CRAC members, leaving us with 4 vacancies. 7 of the 16 CRAC members are active local government officials (employed or elected) and in the spirit of CAMA, and because local governments are tasked with implementing and enforcing CRC/DCM policies; we are generally looking to fill the 4 vacancies with local government representatives, or individuals recommended by local governments. Moreover, for the past few years the CRC has been more involved with rules and polices that are more oceanfront related and the CRAC membership has followed this trend as well. To provide more of a balance on the CRAC, we are looking for more inner banks/coastal plain representatives - the same can be said for the wish list requested above. With this background in mind, we encourage your political body to provide a nomination for the CRAC - the CRC considers and ultimately appoints CRAC members.

Division of Coastal Management
Department of Environmental Quality
400 Commerce Ave., Morehead City, North Carolina 28557
Phone 252-808-2808 FAX 919-733-1495

Please send your nominations for CRAC membership (including resume or supporting documentation) and top coastal issues of concern by email to Angela.Willis@ncdenr.gov, or by mail to NC Division of Coastal Management, 400 Commerce Ave., Morehead City, NC 28557. If you have any questions or require additional information, then please do not hesitate to contact Mike Lopazanski, Acting Assistant Director for **DCM** at 252-808-2808 (ext. 223); mike.lopazanski@ncdenr.gov, or myself directly below. Thank you for your consideration of this correspondence and we look forward to your input.

Respectfully,

Greg "rudi" Rudolph, CRAC Chair

Carteret County Shore Protection Office

www.protectthebeach.com

DAM.

grudolph@carteretcountync.gov

P.O. Box 4297

Emerald Isle, N.C. 28594

252 222-5835

252 241-3264 (cell)

#### § 143-318.11. Closed sessions.

- (a) Permitted Purposes. It is the policy of this State that closed sessions shall be held only when required to permit a public body to act in the public interest as permitted in this section. A public body may hold a closed session and exclude the public only when a closed session is required:
  - (1) To prevent the disclosure of information that is privileged or confidential pursuant to the law of this State or of the United States, or not considered a public record within the meaning of Chapter 132 of the General Statutes.
  - (2) To prevent the premature disclosure of an honorary degree, scholarship, prize, or similar award.
  - (3) To consult with an attorney employed or retained by the public body in order to preserve the attorney-client privilege between the attorney and the public body, which privilege is hereby acknowledged. General policy matters may not be discussed in a closed session and nothing herein shall be construed to permit a public body to close a meeting that otherwise would be open merely because an attorney employed or retained by the public body is a participant. The public body may consider and give instructions to an attorney concerning the handling or settlement of a claim, judicial action, mediation, arbitration, or administrative procedure. If the public body has approved or considered a settlement, other than a malpractice settlement by or on behalf of a hospital, in closed session, the terms of that settlement shall be reported to the public body and entered into its minutes as soon as possible within a reasonable time after the settlement is concluded.
  - (4) To discuss matters relating to the location or expansion of industries or other businesses in the area served by the public body, including agreement on a tentative list of economic development incentives that may be offered by the public body in negotiations. The action approving the signing of an economic development contract or commitment, or the action authorizing the payment of economic development expenditures, shall be taken in an open session.
  - (5) To establish, or to instruct the public body's staff or negotiating agents concerning the position to be taken by or on behalf of the public body in negotiating (i) the price and other material terms of a contract or proposed contract for the acquisition of real property by purchase, option, exchange, or lease; or (ii) the amount of compensation and other material terms of an employment contract or proposed employment contract.
  - To consider the qualifications, competence, performance, character, fitness, conditions of appointment, or conditions of initial employment of an individual public officer or employee or prospective public officer or employee; or to hear or investigate a complaint, charge, or grievance by or against an individual public officer or employee. General personnel policy issues may not be considered in a closed session. A public body may not consider the qualifications, competence, performance, character, fitness, appointment, or removal of a member of the public body or another body and may not consider or fill a vacancy among its own membership except in an open meeting. Final action making an appointment or discharge or removal by a public body having final authority for the appointment or discharge or removal shall be taken in an open meeting.
  - (7) To plan, conduct, or hear reports concerning investigations of alleged criminal misconduct.
  - (8) To formulate plans by a local board of education relating to emergency response to incidents of school violence or to formulate and adopt the school safety components of school improvement plans by a local board of education or a school improvement team.
  - (9) To discuss and take action regarding plans to protect public safety as it relates to existing or potential terrorist activity and to receive briefings by staff members, legal counsel, or law enforcement or emergency service officials concerning actions taken or to be taken to respond to such activity.
  - (b) Repealed by Session Laws 1991, c. 694, s. 4.
- (c) Calling a Closed Session. A public body may hold a closed session only upon a motion duly made and adopted at an open meeting. Every motion to close a meeting shall cite one or more of the permissible purposes listed in subsection (a) of this section. A motion based on subdivision (a)(1) of this section shall also

state the name or citation of the law that renders the information to be discussed privileged or confidential. A motion based on subdivision (a)(3) of this section shall identify the parties in each existing lawsuit concerning which the public body expects to receive advice during the closed session.

(d) Repealed by Session Laws 1993 (Reg. Sess., 1994), c. 570, s. 2. (1979, c. 655, s. 1; 1981, c. 831; 1985 (Reg. Sess., 1986), c. 932, s. 5; 1991, c. 694, ss. 3, 4; 1993 (Reg. Sess., 1994), c. 570, s. 2; 1995, c. 509, s. 84; 1997-222, s. 2; 1997-290, s. 2; 2001-500, s. 2; 2003-180, s. 2; 2013-360, s. 8.41(b).)

# FOR INFORMATION ONLY ITEMS

Logout



Go Back

#### NACo Prescription Drug Discount Card Program

#### PERCUINANS COUNTY, NC

			84,-	-		20 to 1 to 1 to 1	>				
		96 54	% of		a traca a a	30 Am . c .	AVERAGE				
	YSI			Autoria esperante	AVERAGE	RETAIL	RETAIL		RVERAGE	% OF	
		CED PRICEDPE	STAIL RETAIL					PRICE			TOTAL
	13/1/32/03/51	CER PRICEDPE	acts partes	COST	COST	PRICE	PRICE	eavings:	FAVINGSS	Savingsu	TILIZERS
2042											
2017	_										
MARCH	3	1 33,33%	2 66.67%	\$ 88.46	\$ 29,49	\$ 93.90	\$ 31.30	\$ 5.44	\$ 1.81	5.79%	<u> </u>
<u>JANUARY</u>	2	1 50.00%		\$ 70.80		\$ 86.28		\$ 15.48		17.94%	
					,	y 00120	à 42,14	\$ 13,40	\$ 7.74	17.5470	Ī
2016											
DECEMBER	2	1 50.00%	1 50.00%	£ 57.34	4 30 57	4.77.44					
SEPTEMBER	2	0 0.00%	3120.00076	3 3/.24	\$ 20.02	\$ 77.14		\$ 19.90		25.80%	2
AUGUST	1	0.00%	2100.00%			\$ 49.55	ş 24 <b>.</b> 78	\$ 0.00	\$ 0.00	0.00%	1
JULY			1100.00%	\$ 7.33	\$ 7.33	\$ 13.69	\$ 13.69	\$ 6.36	\$ 6.36	46.46%	1
	3	2 66.67%	1 33.33%	\$ 53.24	\$ 17.75	\$ 91.05	\$ 30.35	\$ 37.81		41.53%	2
<u>)Uk£</u>	2	0.00%	2100.00%	\$ 49.55	\$ 24.78	\$ 49.55	\$ 24,78	\$ 0.00	\$ 0.00	0.00%	1
MAY	1	0.00%	1100.00%	\$4.00	\$ 4.00	\$ 4.00	\$ 4.00	\$ 0.00	\$ 0.00	0.00%	1
april	1	1100.00%	0.00%	\$ 30.00	\$ 30.00	\$ 41.09		\$ 11.09	•	26,99%	
<u>PEBRUARY</u>	3	1 33.33%	2 66.67%	\$ 84.56	\$ 28.19	\$ 86.25	\$ 28.75	\$ 1.69	\$ 0.56	1.96%	1
						4 551.24	4 20.73	\$ 1,03	\$ U.50	1,90%	2
2015											
OCTOBER	4	1 25.00%	3 75.00%	¢ 00 41	£ 22 61	£ 137 £4	* >	4.55.0			
SEPTEM8ER	2	0 0.00%	3100.00%	4 47 02	₱ 42.01	\$ 127.54	\$ 31.89	\$ 37.12		29.10%	2
JUNE	5	1 20.00%	2100.00%	\$ 47.93 + 30.00	\$ 23.97	\$ 47.93	\$ 23.97	\$ 0.00	\$ 0.00	0.00%	1
MAY			4 80.00%			\$ 101.18	\$ 20.24	\$ 23.12	\$ 4.62	22.85%	1
	1	1100.00%	0.00%	\$ 9.60	\$ 9.60	\$ 13.93	\$ 13.93	\$ 4.33	\$ 4.33	31.08%	1
ASRIL	1	1100.00%	0.00%	\$ 28.71	\$ 28.71	\$ 34.09	\$ 34.09	\$ 5.38		15.78%	1
MARCH	4	1 25.00%	3 75.00%	\$ 74.37	\$ 18.59	\$ 85.13	\$ 21.28	\$ 10.76	\$ 2.69	12.64%	3
<u>JANUARY</u>	5	4 80.00%	1 20.00%	\$ 104.75	\$ 20.95	\$ 201.94	\$ 40.39	\$ 97.19	¢ 10 //s	48.13%	3
							4 .4152	4 27,112	\$ 12.99	40.1370	J
2014											
DECEMBER	9	7 77.78%	2 22.22%	\$ 172 D4	¢ 10 12	\$ 267.10	+ 30.60	+ 05 00	+ 40 ==	o <b>=</b>	
NOVEMBER	12	10 83.33%	2 16.67%	¢ 707 £0	# #3.12 # 77 77		\$ 25.00	\$ 95.06	\$ 10.56	35.59%	3
OCTOBER	7	6 85.71%	1 14 700/	\$ 352.00 \$	32.12	\$ 815.33	\$ 57.94	\$ 422.65	\$ 35.22	51,84%	5
SEPTEMBER	4		1 14.29%	\$ ZUU.55	\$ 28.05	\$ 419.24	\$ 59.89	\$ 218.69	\$ 31.24	52.16%	4
<u>AUGUST</u>		4100.00%	0.00%	\$ 75.50	\$ 18.88	\$ 159.07	\$ 39.77	\$ 83.57	\$ 20.89	52.54%	3
	12	8 66.67%	4 33.33%	\$ 436.48	\$ 36.37	<b>\$</b> 789.55	\$ 65,80	\$ 353.07	\$ 29.42	44.72%	5
<u> PULY</u>	8	4 50.00%	4 50.00%	\$ 141,44	\$ 17.68	\$ 315.63	\$ 39,45	\$ 174.19	\$ 21.77	55.19%	5 5
JUNE	11	5 45.45%	6 54.55%	\$ 154.19	\$ 14.02	\$ 200.87	\$ 18.26	\$ 46.68		23.24%	5
<u>MAY</u>	10	6 60.00%	4 40.00%	\$ 388,80	\$ 38.88	\$ 692.10	\$ 69 21	\$ 303.30	¢ 30 32	13 8367 53.51.10	5
APRIL.	11	6 54.55%	5 45.45%	\$ 260.41	\$ 23.67	\$ 437.49	¢ 70 77	\$ 177.08	\$ JU.JJ	40.400	0
MARCH	13	8 61.54%	5 38.46%	\$ 454 73	\$ 34 98	\$ 621.46	\$ 47 PA	\$ 166.73	\$ 10.10	40.40%	6
FEBRUARY	7	4 57.14%	3 42.86%	\$ 269.48	4 38 50	\$ 540.19	241.00	\$ 100./3	\$ 12.63	20.83%	7
JANUARY	12	8 66.67%	4 33.33%	\$ 249.70	¢ 70.30	\$ 410.01	\$ //.2/	\$ 270.71	\$ 18.6/	50.11%	4
		5 00107 75	1 22.22 1	9 K43.Z3	\$ 20,77	à atorôt	3 34.1/	\$ 160,72	<b>\$</b> 13,39	39.20%	6
2013											
DECEMBER	13	10 76 000	2 22 224								
		10 76.92%	3 23.08%	\$ 285.55	\$ 21. <del>9</del> 7	\$ 640.79	\$ 49,29	\$ 355.24	\$ 27.33	55.44%	5
NOVEMBER	9	5 55.56%	4 44.44%	\$ 254.72	\$ 28.30	\$ 579.18	\$ 64.35	\$ 324.46	\$ 36.05	56.02%	3
OCTOBER .	11	б 54.SS%	\$ 45.45%	\$ 294.94	\$ 26.81	\$ 444.01	\$ 40.36	\$ 149.07	\$ 13.55	33.57%	7
SEPTEMBER	8	5 62.50%	3 37.50%	\$ 259.86	\$ 32,48	\$ 424.60	\$ 53.08	\$ 164,74	\$ 20.59	38.80%	4
<u>AUGUST</u>	12	7 58.33%	5 41.67%	\$ 355.30	\$ 29.61	\$ 780.04	\$ 65.00	\$ 424.74	\$ 35.40	54,45%	6
<u> JULY</u>	11	8 72.73%	3 27.27%	\$ 240.23		\$ 407.28	\$ 37.03	\$ 167.05	\$ 15.19	41.02%	6
JUNE	7	1 14.29%	6 85.71%	\$ 44.33	5 6.33	\$ 89.23		\$ 44,90		50.32%	3
<u>MAY</u>	14	10 71.43%	4 28.57%			\$ 796.58		\$ 342.68			
APRIL	14	5 35.71%	9 64.29%	\$ 279 20	4 16 77	\$ 316.32	÷ 33.50	£ 67 47			6
MARCH	5	2 40.00%	3 60.00%	¢ E5 04	\$ 10.37			\$ 87.12		27.54%	6
FEBRUARY	5	3 60.00%	3 45.0076 3 45.000	\$ 31.64	\$ 10.37	\$ 89.03		\$ 37.19		41.77%	3
JAMUARY	7		2 40.00%	3 30,31	\$ 11.00	\$ 100.07		\$ 41.76		41.73%	4
20022011	,	4 57.14%	3 42.86%	\$ 147.57	\$ 21.08	\$ 273.13	\$ 39.02	\$ 125.56	\$ 17.94	45.97%	3
2012											
2012	_										
<u>DECEMBER</u>	5	2 40.00%	3 60.00%	\$ 63.00	\$ 12.60	\$ 131.13	\$ 26.23	\$ 68.13	\$ 13.63	51.96%	3
NOVEMBER	5	3 60.00%	2 49.00%	\$ 105.77	\$ 21.15	\$ 233.12		\$ 127.35			4
<u> </u>	11	7 63.64%	4 36.36%	\$ 245.45	\$ 22.31	\$ 434.45	\$ 39.50	\$ 189.00	\$ 17 18	43,50%	6
<u>SEPTEMBER</u>	12	6 50.00%	6 50.00%			\$ 260.06		\$ 87.75		33.74%	
AUGUST	11	6 54.55%	\$ 45.45%			\$ 334.76		\$ 137.95			5
JULY	21	8 38.10%	13 51.90%	\$ 432.01	\$ 20.57	\$ 602.24					5
JUNE	18	7 38.89%	11 61.11%	¢ 774 77	\$ 45 74			\$ 170.23	⊅ Q.FT	28.27%	5
MAY	16	6 37.50%	10 62.50%	ቀ ፋ/ዓ-ጋረ ቀ ጉቡን ሲን	\$ 13.29 \$ 13 35	\$ 526.71		\$ 252.39			8
APRIL	15		10 04.30%	⇒ 403.93 + 105.00	\$ 12./5	\$ 278.78			\$ 4.68		6
121 1321	T.J.	6 40.00%	9 60.00%	⊅ 120'98	\$ T2.52	\$ 297.28	\$ 19.82	\$ 100,40	\$ 6.69	33.77%	5
https://www.reco	undine oveleto										

6/1/2017			Pre	escription Drug Program	FIO-1 - Page 2	
MARCH	17	11 64.71%	6 35.29% \$ 324.49	\$ 19.09 \$ 681.36	\$ 40.08 \$ 356.87 \$ 20.99 52.38%	8
<u>FEBRUARY</u> )ANUARY	17 15	10 58.82% 7 46.67%	7 41.18% \$ 653.21 8 53.33% \$ 296.17	\$ 38.42 \$ 1,271.77	\$ 74.81 \$ 618.56 \$ 36.39 48.64%	5
		7 40.0730	0 73.3370 \$ 290.17	\$ 19.74 \$ 388.23	\$ \$25.88 \$92.06 \$6.14 23.71%	5
2011 December	34	15 73 5000	0 27 500 1 1 1 1			
<u>NOVEMBER</u>	24 26	15 62.50% 15 57.69%	9 37.50% \$ 444.97 11 42.31% \$ 650.19			7
<u>OCTOBER</u>	22	10 45.45%	12 54.55% \$ 360.54	\$ 16.39 \$ 548.26		7 6
<u>SEPTEMBER</u> AUGUST	14 10	10 71.43% 7 70.00%	4 28.57% \$ 533.07		\$ \$59.54 \$ 300.55 \$ 21,47 36.05%	8
MIX	12	9 75.00%	3 30.00% \$ 179.61 3 25.00% \$ 357.78	\$ 17.96 \$ 328.27 \$ \$ 29.82 \$ 588,34	7 - 1012310	5 7
<u> </u>	16	7 43.75%	9 56.25% \$ 444.85	\$ 27.80 \$ 598.37		9
MAY	23	13 56.52%	10 43.48% \$ 302.25	\$ 13.14 \$ 546.03		10
<u>APRIL</u>	34	20 58.82%	14 41.18% \$ 1,351.54	\$ 39.75 \$ 1,653.09	\$ 48.62 \$ 301.55 \$ 8.87 18.24%	7
<u>MARCH</u> FEBRUARY	24	16 66.67%	8 33,33% \$ 863,78	\$ 35.99 \$ 1,269.41		9
<u>Podrumky</u> J <u>anuary</u>	15 23	11 73.33% 18 78.26%	4 26.67% \$ 468.52 5 21 74% \$ 071 94	\$ 31.23 \$ 653.27 \$ 42.26 \$ 1,440.98	1 1 1 1 1 1 1 1 1 1 1 1 1 1 1 1 1 1 1	8
		10 / 0120 / 0	3 21.7470 p 371,34	\$ 42,20 \$ 1,44U,98	\$ 62.65 \$ 469.04 \$ 20.39 32,55%	11
2010 December	25	16 64.00%	0.35.000 +040.0=			
				\$ 36.72 \$ 1,252.64		12
<u>NOVEMBER</u>	25	19 76.00%	6 24.00% 1,241.89	\$ 49.68 \$ 1,707.72	\$ 68,31 \$ 465.83 \$ 18.63 27.28%	14
<u>OCTOBER</u>	23	17 73.91%	6 26.09% \$ 1,005.50	\$ 43.72 \$ 1,272.23	\$ \$55.31 \$ 266.73 \$ 11.60 20.97%	11
SEPTEMBER	36	19 52,78%				
		15 32.70%		\$ 28.47 \$ 1,346.45		14
<u>AUGUST</u>	32	22 68,75%	10 31.25% \$ 1.113.97	\$ 34.81 \$ 1,462.53	\$ 45.70 \$ 348.56 \$ 10.89 23.83%	12
JULY	31	20 64.52%	11 35.48% 1,094.45			< <del>~</del>
JUNE	32	22 68.75%		\$ 27.67 \$ 1,257.48		15
MAY	25	18 72.00%			4 4 4 4 4 4 4 4 4 4 4 4 4 4 4 4 4 4 4 4	15
APRIL	29	17 58.62%	7 28.00% \$ 1,043.40	\$41.74 \$ 1,442.10		14
MARCH	23	19 82.61%	12 41.38% \$ 695.70 4 17.39% \$ 832.14	\$ 23.99 \$ 983.67 \$ 36.18 \$ 1,189.55	\$ \$33.92 \$ 287.97 \$ 9.93 29.28% \$ \$ 51.72 \$ 357.41 \$ 15.54 30.05%	12
FEBRUARY	15	13 86.67%	2 13.33% \$ 429.41	\$ 28.63 \$ 594.23		9 8
<u>JANUARY</u>	23	16 69.57%	7 30.43% \$ 701.41	\$ 30.50 \$ 906.21		13
2009						
<u>DECEMBER</u>	44	27 61.36%	17 38.64%	\$ 29.46 \$ 1,588.69	\$ 36.11 \$ 292.51 \$ 6.65 18.41%	13
NOVEMBER	34	25 73.53%	0 24 4 TN \$	4.47.55 1.4.745.45	7 5132 7 51177	
MOREHOUN	34	23 /3.33%	1,451.51	\$ 42.69 \$ 1,789.48	\$ \$52.63 \$337.97 \$9.94 18.89%	13
<u>OCTOBER</u>	41	27 65.85%	14 34,15% \$ 1,077,88	\$ 26.29 \$ 1,329.32	\$ 32.42 \$ 251.44 \$ 6.13 18.91%	14
SEPTEMBER	43	29 67.44%	14 32.56% \$ 1,201.33			
						9
<u>AUGUST</u>	22	10 45.45%	12 54.55% 1,101.97	\$ 50.09 \$ 1,449.33	\$ 65.88 \$ 347.36 \$ 15.79 23.97%	12
<u>JULY</u>	40	25 62.50%	15 37.50% \$ 1,220.48	\$ 30.51 \$ 1,525.98	\$ \$38.15 \$305.50 \$7.64 20.02%	15
JUNE	43	DE CO SAGO			·	
		25 58.14%	18 41.86% 1,687.31			12
<u>May</u> April	27 21	18 66.67% 12 57.14%	9 33.33% \$ 505.00 9 42.86% \$ 818.43	\$ 18.70 \$ 676.07 \$ 38.97 \$ 1,001.85		12
MARCH	19	16 84.21%	3 15.79% \$ 489.88	\$ 25.78 \$ 677.12		10 10
<u>FEBRUARY</u>	24	20 83.33%	4 16,67% \$ 1,107.28	\$ 46.14 \$ 1,433.51		12
JANUARY	25	20 80.00%	5 20.00% \$ 756,68		, , , , , , , , , , , , , , , , , , , ,	9
2000			•	,	4 05.00 4 200.00 4 5.20 25.37 70	,
2008 December	18	13 72,22%	5 27.78% \$ 406.29	\$ 22.57 \$ 565,36	5 \$31.41 \$159.07 \$8.84 28.14%	
NOVEMBER	14	11 78.57%	3 21,43% \$ 282.75	\$ 20.20 \$ 388,32		8 8
<u>october</u>	Ţ	1100.00%	0 0.00% \$37.45	\$ 37.45 \$ 52.25		1
			₹/₀	AVERAGE RETAIL	Average Average	
PERQUINAN:		PLAN % PLAN RI	etail Rétail Nember	MEMBERSUMBITTED	isubmitted price prices price to	
COUNTY		KICED PRICEDPR	•		PRICEGAVINGSSAVINGSSAVINGSUTULIZE	
TOTALS:	1,415	885 62.54%	\$30 37.46% 41,319.96	\$ 29.20 \$ 59,399.95	5 \$41.98	.00
					•	

#### Column Headers from left to right:

Total Rxs: This is the total number of Rxs that were adjudicated or attempted to adjudicate through the use of the card (the
explanation of the next couple of headers will help explain the necessity of this column).

- 2. Plan Priced Rxs: Caremark tracks all attempts to use the cards including when the pharmacy offers a lower price than the card can give. This is usually when the pharmacy sells a drug at cost or below cost to create foot traffic for the pharmacy or
- under a special purchase arrangement. This is the amount of Rxs that the card gave the best price vs. the pharmacy. 3. % Plan Priced Rxs: What percentage of the total attempted Rxs adjudicated via tiest price with the card.
- 4. Retail Priced Rxs: How many prescriptions where the pharmacy had a lower price.
- 5. % Retail Priced Rxs: Percentage of Rxs where the pharmacy had a lower price.
- 6. Total Drug Cost: All prescriptions totaled together at their card discount prices.
- 7. Average Drug Cost: Average Drug Cost per Rx at the card discounted price.
- 8. Retail Submitted Price: What the price would have been if the prescriptions weren't filled with the card.
- 9. Average Retail Submitted Price: Average Per Prescription price if the card wasn't presented at a discount.
- 10. Price Savings: Total dollar savings for all Rxs filled with the card.
- 11. Average Price Savings: Average price savings per prescription.
- 12. % Price Savings: Percentage price savings per prescription.
- 13. Total Utilizers: This is the total amount of people who represent the total amount of prescriptions i.e. some people fill multiple prescriptions. This gives you an indication of how many residents you are helping.

As always, if you have questions, don't hesitate to contact me. Thank you for being a member county, borough or parish and participating in this member program.

Andrew Goldschmidt

Director, Membership/Marketing NACo--National Association of Counties

# DEPARTMENT HEAD REPORTS

_
7
즉
õ
Ö
2
4
€
ã
띪
σ.
Ü
2
≥
匣
2
Œ
Ā
ᇍ

		REVIEW LOG - PERQUINIANS COUNTY	ACUINIAINS CO		May 2017
SURVEYOR'S NAME PLAT TITLE	SURVEYOR'S PHONE # ADDRESS	DATE IN DATE OUT	APPROVAL YES/NO	COMMENTS	
TI HYMAN	`	5 9 17	>	Existing 94 Ac Page	# 3.00-28.000 A
Reston + Exameline				Near Deerview Orive	
Paul Johi	<b>\</b>	5 9 17	7	Division of Parce 1.0016-0018 1041= 3.721C	1 3-173 AC
Adam Lassiter + Jason Sweezy				Lot 2 = 8.69 Ac @ 315 Perrys Bridge Road	5 Bridge Road
Mark Payler	>	5 holit	>	Existing Parcel 93.73 Ac # 1-0021-0009	-002/-CO09
Pebble Point Farm				Drinking Hole and Ringy Woods Boads	Roads
PaulToti	۷	5/22/19	`>	Recombination of Parcels 1.0004-0013; 1-0009-0014;	1.5: 1-6009-001
Mm WinstowetA				+ 1.0009.0014A On Hakory Cross Road	oss Road
S.L. Gardweil		5/25/17	Ż	Existing , 69,9500 Poxeott 2-DoBs-ma-40	4 2-Do80 -my-40
Haleny Hadlund F+AL	A Assessment to the second of			d logige Penels # 2-1083-10813-HE	-Mol3+1E
				***************************************	
			-		
		1	1 1 2 2 2 2 2 2 2 2 2 2 2 2 2 2 2 2 2 2		
Bissell PO Box 1068 Kitty Hawk, NC 27949 (252) 261-3266	S. L. Cardwell Surveying 1206 Francis Street Elizabeth City, NC 27909 338-6328	Pat McDowell PO Box 391 Elizabeth City, NC 27909 338-4161		Mark Pruden 146 Oak Grove Road Edenton, NC 27932 81ack Mountain, NC 482-7804 (828) 669-2777	Saunders Surveying 510 Avena Road Black Mountain, NC 28711 (828) 669-2777
Bowman Consulting Paul J Toti 131 Main Street Gatesville, NC 27938 357-1581	E.T. Hyman Surveying 133 US Hwy 168 West Ste E Camden, NC 27921 335-2913	McKim & Creed 504 E Elizabeth St Si Elizabeth City, NC 27 338-2929	Glo Ste1 214 27909 Car 338	Glorla Rogers 215 B Streat Camden, NC 27921 338-1415/333-8781 Scott Temple FIZabeth City	Scott Temple PO Box 422 Elizabeth City, NC 27907 330-4016
Charles E Brown, III 2005 Johnson Road Elizabeth City, NC 27909 335-0928	Eugene Jordan 402 Sign Pine Road Tyner, NC 27980 221-4795	J H Miller Jr. 166 Cottonwood Drive Herford, NC 27944 339-6932		Robey         Tony Webb           150 US Hwy 158 W East         PO Box 381           Camden, NC 27921         Edenton, NC           335-1888         482-3066	2 27932

COUNTY
RQUIMANS
LOG - PEF
REVIEW 1
PLAT

April 2017	COMMENTS	1.00 AC From Rancel 4.0026-012-0D - Recort to	y Ed. Barbara Nixon to	Amij, across Parcel 3.0051.00045 off Mods Grile	1,019 square feet undereloped are of behind		Recombination Survey Parcels 1.0022-0115=6.626	JOING 5.745AC Noe 1609 Relyider Rd	Existing Parcel 1.0011-0081A	5	4			Saunders Surveying 510 Avena Road Black Mountain, NC 28711 (828) 669-2777	Scott Temple PO Box 422 Elizabeth City, NC 27907 330-4016	Tony Webb PO Box 381 Edenton, NC 27932 482-3066
YTND		1.00 AC From Parcel 4.003	Easement b	Amili actoss	1,017 Syvace fe	Phelps St-	Recombinetion	4 Parcel 1.00220114=	Existing Oc	on Tumpike Goad		1 1 1 1 1 1 1 1 1 1 1 1 1 1 1 1 1 1 1 1	11 13 3 4 4 5 5 6 7 7 7 1 1 1 1 1 1 1 1 3 4 4 5 7 7	Mark Pruden 146 Oak Grove Road Edenton, NC 27932 482-7804	Gloria Rogers 215 B Street Camden, NC 27921 338-1415/333-8781	Robey 150 US Hwy 158 W East Camden, NC 27921 335-1888
PLAT REVIEW LOG - PERQUIMANS COUNTY	APPROVAL YES/NO	>							>						Glo Sta† 214 27909 Car 336	
	DATE IN	4-19-19	L1.11.4		コ・ハ		4.18.17		H. 25.17				1 1 1 4 3 4 5 6 6 6 6 6 6 6 6 6 6 6 6 6 6 6 6 6 6	Pat McDowell Fro Box 391 Elizabeth City, NC 27909 338-4161	McKim & Creed 504 E Elizabeth St. S. Elizabeth City, NC. 27 338-2929	J H Miller Jr. 166 Cottonwood Drive Hertford, NC 27944 339-6932
	SURVEYOR'S PHONE # ADDRESS	Hersey Might 1523 Jours Dr.					)							S. L. Cardwell Surveying 1206 Francis Street Elizabeth City, NC 27909 338-6328	E.T. Hyman Surveying 133 US Hwy 158 West Ste E Camden, NC 27921 335-2913	Eugene Jordan 402 Sign Pine Road 1 Tyner, NC 27980 H 221-4795
	SURVEYOR'S NAME , PLAT TITLE	Prenday Right	V),\\\ex	Hyzefa+ Fatima Amii	Josiah Webb	Sara E Winsburschal	したの言う	Copeland Carpenter + Hedrick	Josiah Webb	Stanley + Louton Winglow			111111111111111111111111111111111111111	Bissell PO Box 1068 Kitty Hawk, NC 27949 (252) 261-3266	Bowman Consulting Paul J Toti 131 Main Street Gatesville, NC 27938	Charles E Brown, III 2005 Johnson Road Elizabeth City, NC 27909 7 335-0928

SUBJ-ADDRESS 762 Woodville Rd.

ORDINANCE VIOLATED #53 cars /

MOTES 5/22/17 call from owner in new york- effecting change - please update

call from owner in new york- wants to evict and clean up 5/1/17 chronic and final rrr letter sent to owner and cc to occupant 4/17/17

planning to enforce asap

will retag all unlicensed vehicles to assure ordinance requirements recccomend legal action if necessary to maintain compliance

1/26/17 awaiting weather

12/30/16 awaiting funds and approval to proceed

will try to reason with owner's sister van moved back but still there

white van removed in last 30 days - keep watch

tennant has been advised by letters and personal visits, and says he will

continue clean up until finished.

DISPOSITION clean up waiting favorable weather and funds at same time

DISPOSITION DATE 5/23/2017

SUBJ-ADDRESS 132 Albemarle Rd.

**OPDINANCE VIOLATED** 

NOTES surveyed for Abandoned Manufactured Home clean up (AMH)

4/17 no response -

Attempt once more-contact, and then condemn

check storm damage- condemn or not

no response / salvedgable structure / resend all letters 10/20/2016

building value dropped from 27k to 300

unable to find owner-still looking still seeking owner 4/28/16

Ms. Blount came in to check progress and brought a new tax card,

identifing owner / new look and pics

Harvey Point Rd. to 3rd Ave. to Albemarle.

Alledges = old trailer overgrown & fire Hazzard.

Doublewide in tall vegitation- see 2 pics

DISPOSITION AMH process

DISPOSITION DATE 5/23/2017 SUBJ-ADDRESS 749 Chapanoke Rd.

ORDINANCE VIOLATED junk yard / solid waste

NOTES I called Mr. Bundy and arranged to meet him on his property details for

the record and will investigate court action to end problem

inal look & prepare for conclusion or court

10/19/16 Ms. Schalek complained again and accused Bundy of ord-#52

& #53 violations

Ms. Schalek email received with extensive rhetoric / will check for any

factual violations

Schalck complaint is beyond visual accuity 8/15/16

Ms. Schalck called again to express her dissatifaction 6-9-16 / 6-15-16 visual noted- non offencive from rd. / recheck ords r/e "out of sight"

DISPOSITION gathering sat photo sequence and all other data

DISPOSITION DATE 5/23/2017

SUBJ-ADORESS 746 Chapanoke Road

ORDINANCE VIOLATED solid waste

NOTES I called Mr. Gordon 2/6/17 and told him I would hold file for payment

until March 1, 2017 then send to tax. Mr Gordon said he would tell his

sister that it needed to be paid by 3/1/17

need to attach to tax so pmts can be arranged & notify Gordon first for

volintary pmt.

Larry Gordon came in for copies of docs 12/19

posted 8/11/16

invoice to V for processing

8/9/16 invoice returned to me for mailing(posted 8/11/16)

invoice prepared - pending submital lagistics

Demolition completed 7/1/16 6/20/16 notified of demolition plans demolition price set / notify owner

4/11/16 declared solid waste - seeking demol prices.

dilapidated house - un livable

1-8-16 Mr. Larry Goedon came in from Feightville to discuss 746 Chapanome Rd. / representing Ms. Elizabeth Steward in New York.

DISPOSITION update - payment status shows as tax due

DISPOSITION DATE 5/23/2017

SUBJ-ADDRESS

742 Chapanoke Rd.

ORDINANCE VIOLATED

solid waste & vehicles

NOTES

update pics as soon as weather permits house cleaned up and junk removal noted

dilapidated house - lot of junk and scrap and vehicles

Jack Neil (757-288-8815) has POA for property & says should have house remodled in appx. 60 days and sold as soon after as possible.

Invited to go inside to see progress. Will keep us informed.

is hoping that scrap prices will go up and they will haul directly to

scrapyard.

DISPOSITION

schedule check on clean up in progress

DISPOSITION DATE

5/23/2017

SUB-ADDRESS.

1034 Snug Harbor Rd.

**CRDINANCE VIOLATED** 

MOTES

I talked to Mr. Register in person, said he is trying to get relatives from

virginia to come help clean a little at a time

4/18/17 file updated with pics that show significant improvements in past year. I talked to Mr. Register who understands that a letter is coming with a list of items that are solid waste. He has difficulties but is

willing.

improving slowly, letter sent anyway.

Awaiting approval from Virgil and Frank before sending letter 4/7/17 Annis Murphy registered another compliant without

consideration for health conditions or accomplished improvements, asserting that Thomas Register has not cleaned his property to her

satisfaction. File update & letter followed

medical difficulties - slow progress

backhoe removed 7/16/16

several vehicles removed and garbage(7/13/16

6/14/16 improvements underway

5/19/16 Spoke to Mr. Register, he is preparing to move vehicles 5/17/16 Met with Mr. Register who indicated his willingness to

cooperate, but has limited resources.

4/12/16 pending logistics / personal contact done

5/17/16 Virgil & Ernie met with Mr. Register and reminded him of

impending actions.

5/13/16 Virgil & Ernie met with Mr. Register, who agreed to improve

conditions

DISPOSITION

Positive contact, watching

DISPOSITION DATE

5/23/2017

SUBJ-ADDRESS

238 Hunt Club Tr.

ORDINANCE VIOLATED

50-52-53

NOTES

weeds cut, grass groomed, cars covered and some removed

forward reference to 2017-1-2

update pics and new letters - match with archive renewed complaint fron homeowners ass. 12/19/16

5/9/16 - some gone-some covered- some lic. / return to doc with pics

12/15 - 7 vehicles parked near road in cul-desac see pics

DISPOSITION

updated - much improved

DISPOSITION DATE

5/23/2017

SUBI-ADDRESS

170 Long's Loop

ORDINANCE VIOLATED

50

NOTES

prep for demo

rapidly becoming solid waste

letter sent. 2/16/16- grandson called and left phone number. Gerald Simons @ 609-876-5409. Says he has no POA and heirs number 60+. Alice Simons is 90 without resources. Gerald will try for a volentary

clean-up. -

DISPOSITION

volintary removal - file closed

DISPOSITION DATE

5/23/2017

SUBJ-ADDRESS

642 Belvidere Rd.

ORDINANCE VIOLATED

50

MOTES

demo contract ready - waiting fire chief decision

final notice mailed RRR

Decision to demolish - notify owners

letter sent 2/11/16 and contact made - see 2016-1-5

DISPOSITION

burn or demo

DISPOSITION DATE

5/23/2017

SUBJ-ADDRESS 1113 Belvidere Rd.

ORDINANCE VIOLATED 5

NOTES contract carried out- demolished

I called 3/24/17 and he is ready for demo cooperative-no resources-waiting funding

1/24/17 Mr Lightfoot called for update - preparing contract for demo-

notify when ready pending budget

Ready for solid waste clean up

Deed search extensive. Ask for deed and survey.

March 7, 2016- Ervin Lightfoot came in office and declared intentions of removal and possible set up of doublewide. Pending landfill asbestos

instructions / zoning approval

contact made- call- from Abram Lightfoot 2/17/16 Intention is to save the family home as soon as weather permits and Leroy Lightfoot will clean weeds etc. asap. Phone #s = (252) 337-5528 cell & (252) 377-

7481. Keep in touch at same address.

DISPOSITION demolished

DISPOSITION DATE 5/23/2017

SUBJ-ADDRESS 1257 Belvidere Rd.

ORDINANCE VIOLATED 50

MOTES cooperative-waiting funding and possible self clean

DISPOSITION surveyed for AMH

DISPOSITION DATE 5/23/2017

SUBJ-ADDRESS 958 New Hope Rd.

**ORDINANCE VIOLATED** 

NOTES schedule update pics and progress

storage under construction with permit/ demo to follow

DISPOSITION storage complete - schedule demo or family demo

DISPOSITION DATE 5/23/2017

SUBJ-ADORESS Bethel lots 39 & 40

ORDINANCE VIOLATED solid waste

NOTES demo price set 6/10/16

Determined owners of dilapidated s/w sent 1st letter 2/24/16

2/29/16-owner called, will cooperate in clean up, left phone number

DISPOSITION surveyed for AMH

DISPOSITION DATE 5/23/2017

SUBJ-ADDRESS

109 Goosie Lane

ORDINANCE VIOLATED

NOTES

5/19/17 some sort of makeover - yard full

cleaner than before

clean up slowly underway

DISPOSITION

watching

DISPOSITION DATE

5/23/2017

SUBJ-ADDRESS

various lots / Bethel Fishing Center

ORDINANCE VIOLATED

NOTES

continue updates - develop action plans

4/20/17 update pics - seems to be expanding

watching - materials still moving

pay attention to vehicles improvements being made

5/11 2 letters sent to Sampson and Mann as listed on tax

5-10-16 pics - send 1st letter

DISPOSITION

check for legal recycle storage and send violation letter with list of solid

waste definitions

DISPOSITION DATE

5/23/2017

SUBJ-ADDRESS

142 Pirate Cove Way

ORDINANCE VIOLATED

NOTES

have not found storage container violation - may refere to zoning

4/20/17 Mr. Ries Re-complained about storage container has no

moved in 5 mo.

some improvement - letter sent 12/5/16 pic for file send letter

Virgil & Ernie found as stated, but appears to be a moving situation.

Gather details.

DISPOSITION

check for actual violations, DOT and solid waste

DISPOSITION DATE

5/23/2017

SUBI-ADDRESS

1374 Sandy Cross Rd.

ORDINANCE VIOLATED

NOTES

replacement underway with permits

local farmers plan changeout

DISPOSITION

surveyed for AMH

DISPOSITION DATE

5/23/2017

SUBJ-ADDRESS 108 Rivershore Dr.

ORDINANCE VIOLATED waste and cars

NOTES schedule update

refered by Virgil for investigation

DISPOSITION investigate & make file

DISPOSITION DATE 5/23/2017

SUBJ-ADDRESS 167 White Oak Ave.

ORDINANCE VIOLATED

NOTES

summary to county manager 2/6/17. Tentative contract to remove

vehicle with no charge to county nagotiating contract to remove vehicle

confirmed deceased by ROD

research further

reported possibly deceased, vehicle with expired tag 4 years

DISPOSITION pending Virgil & H.High approval / no response yet

DISPOSITION DATE 5/23/2017

SUBJ-ADDRESS 1546 Ocean Highway (17-N)

ORDINANCE VIOLATED

NOTES seeking storm assistance - no word yet

phone 1-23-17 with Ms. Mankin - sent additional assistance info via

email - new owner is trying to improve situation

address change - daughter - POAc/o deed changed 2016 call from Ms. Mankin-seeking help to clean up - letter sent

letters sent 12/1/16

hurricane damage reduced d/w to solid waste

Wendell ref. cea15-10-4, 15-11-3, 16-2-9, 16-8-5, 16-11-4

DISPOSITION SBA assistance info sent

DISPOSITION DATE 5/23/2017

SUBJ-ADDRESS 1573 Ocean Highway (17)S

ORDINANCE VIOLATED cars

NOTES 5/22/17 more vehicles gone and some boats

4/17/17 multiple vehicles gone. Yard still looks cluttered

Over 30 / still overloaded / may need legal action

2/1/17-letter sent

update pics 1/23/17 boat in rear seems to be parts for boat on trailer. Vehicles are coming and going, lic. & unlic. And trailer frame gone or

out of sight

pics lic & unlic veh. 12/30/16

DISPOSITION some improvement - watching

DISPOSITION DATE 5/23/2017

SUBI-ADDRESS Lot 38A / Bethel Fishing Center

ORDINANCE VIOLATED permits

NOTES 5/18/17 Ms. Chappell called and said tennant moving in with generator

and water hose, and she intends to terminate the contract with

camper owner

camper moved to new location - need to check power and sewer source

Contact from Ms. Chappell - said will take care of problem Camper appears to have sewage trench to ditch. Being set up for occupancy. Possible electric & plumbing & health permits needed.

Zoning ????

DISPOSITION action pending

DISPOSITION DATE 5/23/2017

SUBJ-ADDRESS 174 Sunset Circle

ORDINANCE VIOLATED ???

NOTES tenant came in office 3/31/17 and explained-roommate left / cars

gone / 2 good trucks left to be repaired asap All other vehicles tagged. File open to observe, found file cea 2016-10-4 letter had been sent

Complaint delivered in person by Bill Jackson, with insuficiant contact

info and insuficiant subject location info.

DISPOSITION active logistics

DISPOSITION DATE 5/23/2017

SUBJ-ADDRESS 754 Woodville Rd.

ORDINANCE VIOLATED

NOTES verify cleanup or not - send letter

3/20/17 both found burned - need debris removal

S/w (2) delap Need to sort & update

DISPOSITION watch- update- letter as necessary

DISPOSITION DATE 5/12/2017

SUBJ-ADDRESS 134 River Cove Lane

ORDINANCE VIOLATED

NOTES abandoned house and some trash in carport

Plantif says rotten, infested and termites, willing to buy and remove.

DISPOSITION investigate further - n eed owner and status

DISPOSITION DATE 5/12/2017

SIJBJ-ADDRESS 2217 New Hope Rd.

ORDINANCE VIOLATED

NOTES document clean up

house burned by FD - Clean up underway

DISPOSITION pics and letter if necessary

DISPOSITION DATE 5/12/2017

SUBJ-ADDRESS 1271 Ocean Highway S

ORDINANCE VIOLATED

NOTES document changes

deteiorated brick house on 17

DISPOSITION determine need for cea

DISPOSITION DATE 5/12/2017

SUBJ-ADDRESS 1347 Center Hill Hwy

**GROINANCE VIOLATED** 

NOTES delapidated house- empty

DISPOSITION researching

DISPOSITION DATE 5/12/2017

SUBJ-ADDRESS

716 Bear Swamp Rd.

ORDINANCE VIOLATED

NOTES

solid waste that used to be house

DISPOSITION

check farm or not and logistics

DISPOSITION DATE

5/12/2017

SUBJ-ADDRESS

407 Cox Ave.

ORDINANCE VIOLATED

no jurisdiction

NOTES

dilapidated house inside Hertford limits

refgered to Brandon Shoaf

DISPOSITION

refered - file closed

DISPOSITION DATE

5/19/2017

SUBJ-ADDRESS

167 Oliver St.

ORDINANCE VIOLATED

set backs / trash

NOTES

shed predates zone ord. & property not in violation of Code

Enforcement Ords. Letter sent by Ernie Swanner and Sam Barrow

DISPOSITION

letter to plaintif and close file

DISPOSITION DATE

5/22/2017

# **AMH Monthly Report**

Address		THE STORAGE SERVER
447 Hopewell Rd.		
Disposition		
å .		
surveyed AMH		
and the state of t		
DispositionDate		
And the state of t	!	5/2/2017
infoNotes		a de la companya de
AMMENTANES		atta Maryana
and the second s		
Section of the sectio	EALMICHTHAN THAN THAN THAN THAN THAN THAN THAN	
Address		
316 Hopewell Rd.		
Disposition		
surveyed for AMH		ry remains
on about the state of the state		or indigenous control of the control
Disposition Date		The state of the s
APPARATE LIAN		5/2/2017
infoNotes		7 - 7 - 7
n-ray ton-ray		
Aria deli-minare		nan Yeve Yang
		FP-BAPLUTSWILESS
Address	,一个人,我们就是一个人,我们就是一个人,我们就是一个人,我们就是一个人,我们就是一个人,我们就是一个人,我们就是一个人,我们就是一个人,我们就是一个人,我们就 第一个人,我们就是一个人,我们就是一个人,我们就是一个人,我们就是一个人,我们就是一个人,我们就是一个人,我们就是一个人,我们就是一个人,我们就是一个人,我们就	er among otherway progress
113 4th Ave.		
Disposition		
survey amh		
NASTRAÀ WAS		
DispositionDate		Wilder of the Control
· ·		5/4/2017
ใกร่อNotes		-, -, -, -, -, -, -, -, -, -, -, -, -, -
WILL AN ARRANGE		
emany.		Conserve facilities
5		3

ganter at transle translered o population and arrival at translered property of translered construct that the cons	######################################	F-1770-X-577-3-12-155-16-1770-18-1770-18-18-18-18-18-18-18-18-18-18-18-18-18-	DHR-2 -	Page	12
Address				SAMPLE STATE POWER	A USA BANKAN KATAN K
117 3rd Ave.					n de la companya de l
ູ້້ Dispositioກ໌້					· · · · · · · · · · · · · · · · · · ·
surveyed amh					on Addit to account feither
DispositionDate			*	**	Secondary Marie Control
nfolvotes					5/4/2017
	PARTALONIA PARTINISTA AS SOCIALA INCERNO A POPULACIÓN ALEXANDO ES SARVIALACIÓN ENTRANTA TORRECCIÓN ENTRE SARVIA ANOCA A POPULACIÓN A POPULACIÓN A POPULACIÓN A POPULACIÓN A POPULACIÓN A POPU	T A ST THE POST OF STATE OF THE STATE OF TH	\$\$\text{\$\tex{\$\text{\$\e	PERSONAL SECTION SECTI	
Address					200
127 3rd Ave.					
Disposition					The state of the s
surveyed amh					STOCKET VEHICLE TANK
DispositionDate					i dan dibidi waki eta waki e
nfoNotes					5/4/2017
	t trikkenne storrjet til fike å føre komptitud med storr øvert ut storre frem til storre Bark krigster frem frem til storre til storre forskriver skriver skriver i frem til storre frem til storre frem	\$\tag{\tag{\tag{\tag{\tag{\tag{\tag{			Townstance
Address					ostonace
cor- 4th & H.Point					
Disposition					A Victoria de Particiones de Partici
surveyed amh					ниеумодиять нунамер
DispositionDate					ndama-w-chharld-and-c-chharl
InfoNotes					5/4/2017
THE PARTY OF THE P					(Abrano) (Indian

County Sheriff's Office May 2017 Activity Report	Citations Dispatched Office Transports Deposits Court	Calls Calls Out Co. Days	4 579 290 1 \$2,603.35 8	8 558 279 1 \$5,309.68 8	12 612 306 3 \$9,551.75 8	12 625 313 5 \$3,040.23 10	7 614 307 8 \$3,442.57 9			MA Arrests	# Incidents	. sua Civili	≈ Criminal	Lib Citations	at Dispatched	4 Office	Transports	and the state of t	NOV HOOV HOOVE
	Criminal Cita	Papers	23	17	19	26	42	-	12000					. 0009	4000	- <del>1</del>		100	FEBRUARY MARCH
Perquimans C	Civil	Papers	144	145	122	136	142	:								**************************************	************************************	t t	>0000000
Per	Arrests Incidents		21	25	36	17	13				10000	8000					5000	0	
	Arrests		20	20	28	19	18		ल्डे		e-i						-		
			JANUARY	FEBRUARY	MARCH	APRIL	MAY												

# COMMITTEE REPORTS



# PERQUIMANS COUNTY EMERGENCY SERVICES

P.O. Box 563 - 159 Creek Drive - Hertford, NC 27944 (252) 426-5646 Phone - (252) 426-3306 Fax

# 911 Communications Board Meeting

Thursday, April 13, 2017-7:00 P.M. - Perquimans Emergency Services Building

### MINUTES

Welcome - Provided by Jonathan Nixon followed by the blessing by Todd Tilley at 7pm

Minutes from January 26, 2017 Meeting -via email.

Introductions (see sign-in sheet for attendance)

### Reports:

911 Center – Jonathan Nixon provided the following report:

### **STAFFING**

- 1 New Full-Time Telecommunicator Sue Ann Cestaro
- 4 New Part-Time Telecommunicators Dana Hart, Darlene Lind, Corey Stallings & Katherine Weiss

### TRAINING

- Started working on the mandatory training for EMD.
- · Completed the initial orientation day for 4 new hires.
- Working to overhaul SOGs and create Call Guides.
- Training officer attended ICS 400 Class.
- Krystal Agosto has put together the first draft of our training program (EMD & Sheriff's Standards).

### EQUIPMENT

- Tower Sites continue to be visited monthly by EM
- New antenna and lightening arrester at the Durant's Neck (TAC 2) tower site to be installed April 18<sup>th</sup>. Will also be climbing the Joppa tower site (TAC 3).
- EM and 911 Staff continue to work with Jim McKeever of Global Communications on the County-Wide Radio Analysis.
- Back-Up 911 Center Update
  - Installation of the new upgraded Motorola 5500 Console Radio System to begin the week of April 24<sup>th</sup>
  - Duplicate phone system to be installed in Chowan is on order.
  - Additional capacity has been added to the recorder.
  - Issued a Notice to Proceed on the 150° tower at the ES Bldg to Sabre Industries.
     Should be complete by late June.

- Our expected completion date for the Back-Up 911 Center has been pushed back to September as Chowan 911 is having difficulty getting approval and issuing an RFP for their tower project.
- Our expected completion date for the Back-Up 911 Center has been pushed back to September as Chowan 911 is having difficulty getting approval and issuing an RFP for their tower project.

### **PROJECTS**

- Tower Sites continue to be visited monthly by EM
- New A/C units purchased for Sandy Cross (TAC 3) and Rayburn Ln (TAC 4) tower sites
- New UPS at Durants Neck Water Tower (TAC 2)
- EM and 911 Staff continue to work with Jim McKeever of Global Communications on the County-Wide Radio Analysis.
- Back-Up 911 Center Equipment
  - Soil survey should be complete this week for the new tower location. We are also working on the RFP for this and will issue after the Feb. 1st Mandatory Workshop with 911 Board Staff.
  - Quotes are in hand for radio equipment, including state bid pricing for most equipment. Waiting for Feb. 1st Workshop before issuing PO.
  - CAD server move is pending new internet service in Chowan (March/April). Server is already running using NeverFail software to communicate.
  - Purchase Order issued for dedicated fiber line for phone system between Perq 911 & Chowan 911 to Century Link.
  - Purchase Order to upgrade recording server has been issued to Edge One.
  - Purchase Order to upgrade phone system has been issued to CenturyLink.
  - Purchase Order to purchase laptop for use with CAD at Back-Up Center has been issued to Practical Computing.

### **ISSUES**

Fielded the following operational complaints through April 2017:

*	Law Enforcement	2
	Fire	2
•	EMS	1
•	Citizens	0
٠	Mapping	1
•	911 Dept. Review	3

- GIS Mapping- Rhonda Money Absent
- Law Enforcement
  - Sheriff's Office No report.
  - Hertford PD Absent.
  - Winfall PD Absent.
- Volunteer Rescue Squad Absent.
- Fire Departments
  - Chief's Association
    - Asst. Chief Michael Cartwright reported:
      - Fire Depts would like notification timers on structure fire calls;
         10 minutes from their on-scene time
      - Would like another IQ class to be held, possibly in July/August

- Requested information be forwarded to them so that they know which call types EMS are automatically responding to
- Chiefs have approved Mutual Aid SOG with EMS including CPR
   & Choking, as updated
- Bethel Fire Dept
  - Golf Tournament will be held at Albemarle Plantation on July 28th
  - There are a few 5 pound bags of BBQ left if anyone is interested.
- Belvidere Fire Dept No report.
- Durants Neck Fire Dept No report.
- Hertford Fire Dept No report.
- Inter-County Fire Dept No report.
- Winfall Fire Dept No report.
- NC Forestry Still fully staffed.
- Town of Hertford Absent.
- Town of Winfall Absent.
- County Commissioner Mr. Hoffler is the new representative. Absent.
- County Manager Budget process, he has recommended that they will receive an extra \$2,500 to get the Fire Departments up to \$70,000. The goal is to get all Fire Departments to \$75,000.
- Emergency Services Director Jonathan Nixon provided the following report:

## **Emergency Management**

- Mitigation for Hurricane Matthew continues with 2 properties being considered for elevation/buyout and our County Resiliency Redevelopment Plan nearing completion.
- Continue to be active in the DPR I and DAWG meetings.
- Successful DAWG exercise in February in which we practiced Incident Management Team skills. (VIDEO)
- We purchased a Gas Monitor Kit to be shared with Chowan County and would like to hold a second HazMat IQ Class. Waiting to hear from Fire Chiefs on their interest in a class.
- Conducted a Public Officials Conference at the Board of County Commissioner's meeting on April 3, 2017.
- Jarvis Winslow & Tom Ponte attended the NCEM Forum.
- Perquimans is servicing at the 2017 Chair for the DAWG (Disaster Awareness Work Group).
- Met with Contractors for Debris Management & Debris Monitoring on April 12, 2017. Bids for both services are due on May 3, 2017
- Budget Requests:
  - o \$2,500 increase per fire dept (\$70,000)
  - o Flammable Storage Cabinet (gas & diesel cans)
  - Repurpose generator from old 911 Building to be used at the Rec Dept (Winter & Post-Storm Shelter)
  - Miscellaneous Dive Gear
  - Repairs to the 25' Boston Whaler (replace decaying wood & paint)

### **EMS**

- Our EMS Billing Clerk remains on medical leave and Jim Grosjean has been filling this role.
   We have been backfilling the open Shift Supervisor's job with part-time Paramedic staff.
- We continue to have a fulltime position open and are awaiting Paramedic discussions during the budget process before hiring.
- All of our ambulances and zone cars now have the same red, white and blue paint scheme.

- CAD Terminals on-line in April after staff training
- The transition to the new billing company, Colleton Software, has been fairly smooth. Thanks to Jim Grosjean for helping with this process. We will be closing out with EMSMC in the coming days.
- · Several calls have been reviewed with Dr. Furia since we last met with appropriate action
- In January we held a mandatory training with our new billing company and staff to review documentation. We also reviewed the EMD program with EMS staff. Those that could not attend reviewed a PowerPoint presentation and provided a written summary.
- 2 EMS Units were inspected this quarter by NCOEM and passed with no concerns.
- New Video Laryngoscopes have been ordered for all ambulances.
- Signed a written agreement with SAMC to provide medical supplies with an 11% handling
- Visited 3 of the 8th Grade classes to review CPR skills and demo the Lucas CPR device.
- **Budget Requests:** 
  - Funding to implement a Paramedic Program effective January 2018 0
  - ٥ 6 portable VHF radios
  - Several small building repairs 0
  - Parking lot repairs and restriping
  - New roll-up doors for the warehouse/5th bay building 0
  - Wireless device for Zone 1

### Old Business:

- → Fire Hydrant Mapping still in progress waiting on info from Fire Departments.
- → County-Wide Incident Command Committee Update Next meeting scheduled May 2nd
- → Texting Update Agency Rosters provided
- → CJLEADS & NCAWARE still on the to-do list
- → Evaluation of the Perquimans Co. 911 Communication System Jim McKeever presented regarding his findings. (See attachment)
- → Call Timers (See Chief's Association comments above)

### New Business:

- \* Host for July 27, 2017 Meeting County Manager
- Additional Comments / Concerns

Meeting Schedule: July 27, 2017, October 26, 2017

### Adjournment

Respectfully Submitted -Krystal Agosto, Shift Supervisor & Jonathan Nixon, Emergency Services Director